
THE UPGRADING OF NATIONAL ROUTE R63 SECTION 13 BETWEEN FORT BEAUFORT (KM 35.77) AND ALICE (KM 58.86) WITHIN THE NKONKBE LOCAL MUNICIPALITY OF THE EASTERN CAPE PROVINCE

ECOLOGICAL IMPACT ASSESSMENT



CONTRACT NRA R.063-130-2015/1ENV

October 2016

REVISIONS TRACKING TABLE



EOH Coastal and Environmental Services

Report Title: The Upgrading of National Route R63 Section 13 Between Fort Beaufort (Km 35.77) and Alice (KM 58.86) within the Nkonkbe Local Municipality of the Eastern Cape Province Ecological Impact Assessment

Report Version: Draft

Project Number: 270

Name	Responsibility	Signature	Date
Peter De Lacy	Ecological Specialist	ED.	
Dr C Mack	Report Reviewer	flort	

Copyright

This document contains intellectual property and proprietary information that is protected by copyright in favour of EOH Coastal & Environmental Services (Pty) Ltd. (and the specialist consultants). The document may therefore not be reproduced, used or distributed to any third party without the prior written consent of Coastal & Environmental Services. Although this document is prepared exclusively for submission to the Department of Economic Development, Environmental Affairs and Tourism (DEDEAT), EOH Coastal & Environmental Services (Pty) Ltd retains ownership of the intellectual property and proprietary information contained herein, which is subject to all confidentiality, copyright and trade secrets, rules intellectual property law and practices of South Africa.

INFORMATION REQUIRED BY THE COMPETENT AUTHORITY

In terms of Appendix 6 of the Environmental Impact Assessment Regulations (G. NR. 982) as regulated by the National Environmental Management Act (Act no. 107 of 1998 and amended in 2014; NEMA), a Specialist Report must contain all the information necessary for a proper understanding of the nature of issues identified, and must include–

- 1. (1) A specialist report prepared in terms of the NEMA 2014 Regulations must contain-
 - (a) details of-
 - (i) the specialist who prepared the report; and
 - (ii) the expertise of that specialist to compile a specialist report including a curriculum vitae;
 - (b) a declaration that the specialist is independent in a form as may be specified by the competent authority;
 - (c) an indication of the scope of, and the purpose for which, the report was prepared;
 - (d) the date and season of the site investigation and the relevance of the season to the outcome of the assessment;
 - (e) a description of the methodology adopted in preparing the report or carrying out the specialised process;
 - (f) the specific identified sensitivity of the site related to the activity and its associated structures and infrastructure;
 - (g) an identification of any areas to be avoided, including buffers;
 - (h) a map superimposing the activity including the associated structures and infrastructure on the environmental sensitivities of the site including areas to be avoided, including buffers;
 - (i) a description of any assumptions made and any uncertainties or gaps in knowledge;
 - (j) a description of the findings and potential implications of such findings on the impact of the proposed activity, including identified alternatives on the environment;
 - (k) any mitigation measures for inclusion in the EMPr;
 - (I) any conditions for inclusion in the environmental authorisation;
 - (m) any monitoring requirements for inclusion in the EMPr or environmental authorisation;
 - (n) a reasoned opinion-

(i) as to whether the proposed activity or portions thereof should be authorised; and

- (ii) if the opinion is that the proposed activity or portions thereof should be authorised, any avoidance, management and mitigation measures that should be included in the EMPr, and where applicable, the closure plan;
- (o) a description of any consultation process that was undertaken during the course of preparing the specialist report;
- (p) a summary and copies of any comments received during any consultation process and where applicable all responses thereto; and
- (q) any other information requested by the competent authority.

TABLE OF CONTENTS

1	ты		OJECT TEAM	1
•	1.1		ails of specialist	
	1.2		ertise	
	1.3		laration	
2	-		DUCTION	
-	2.1		ect description and location	
	2.2		ns of Reference	
	2.3		hodology	
	2.3		Species of conservation concern	
	2.3	.2	Sampling protocol	. 3
	2.3	.3	Vegetation mapping	3
	2.3	.4	Sensitivity assessment	. 4
	2.3	.5	Biodiversity	
	2.3	-	Protected Areas	
	2.4		act assessment	
	2.4		Impact rating methodology	
	2.5	Ass	umptions and Limitations	. 9
3			ANT LEGISLATION	
4			PTION OF THE ENVIRONMENT	
	4.1		kground and Literature review	
		.1	Climate	. 1
	4.1		Topography, Geology and soils	1
	4.2		etation and Floristics.	
	4.2	.1	SANBI classification (Mucina and Rutherford, 2006)	ۍ. م
	4. 2	. ∠ 	Forest classification erbodies Error! Bookmark not define	4
	4.3 4.4		d use	
				. 0
	15	Diac	liversity Conservation	7
	4.5		liversity Conservation	.7
	4.5	.1	Protected Areas (NEMPAA & NPAES)	. 7
	4.5 4.5	.1 .2	Protected Areas (NEMPAA & NPAES) Threatened ecosystems	. 7 ed.
	4.5 4.5 4.5	.1 .2 .3	Protected Areas (NEMPAA & NPAES) Threatened ecosystems Error! Bookmark not define Eastern Cape Biodiversity Conservation Plan	7 e d. 7
5	4.5 4.5 4.5 4.5	.1 .2 .3 .4	Protected Areas (NEMPAA & NPAES) Threatened ecosystems	7 ed. 7
5	4.5 4.5 4.5 5 SIT	.1 .2 .3 .4 E OB	Protected Areas (NEMPAA & NPAES) Threatened ecosystems Eastern Cape Biodiversity Conservation Plan Conservation Status of plant species: Rare, or Threatened species SSERVATIONS AND DESCRIPTIONS	7 ed. 7 8 12
5	4.5 4.5 4.5 4.5	.1 .2 .3 .4 E OE Veg	Protected Areas (NEMPAA & NPAES) Threatened ecosystems	7 7 8 12 12
5	<i>4.5</i> <i>4.5</i> <i>4.5</i> <i>4.5</i> <i>5.1</i>	.1 .2 .3 .4 E OE Veg Plar	Protected Areas (NEMPAA & NPAES) Threatened ecosystems	7 7 8 12 16
5	<i>4.5</i> <i>4.5</i> <i>4.5</i> <i>4.5</i> <i>5.1</i> 5.2	2.1 2.3 2.4 Veg Plar Alie	Protected Areas (NEMPAA & NPAES) Threatened ecosystems	7 7 8 12 16 16
5	<i>4.5</i> <i>4.5</i> <i>4.5</i> <i>5.1</i> 5.2 5.3 5.4	2.1 2.3 2.4 Veg Plar Alier Anir	Protected Areas (NEMPAA & NPAES) Threatened ecosystems	7 7 8 12 16 16
-	<i>4.5</i> <i>4.5</i> <i>4.5</i> <i>5.1</i> 5.2 5.3 5.4	2.1 2.3 2.4 Veg Plar Alie Anir E SE	Protected Areas (NEMPAA & NPAES) Threatened ecosystems	7 7 8 12 16 16 16 16
-	4.5 4.5 4.5 5.1 5.2 5.3 5.4 SIT	2.1 2.3 2.4 Veg Plar Alie Anir E SE	Protected Areas (NEMPAA & NPAES) Threatened ecosystems	7 . . 7 8 12 16 16 16 16 16
-	4.5 4.5 4.5 5.1 5.2 5.3 5.4 SIT 6.1	.1 .2 .3 .4 Veg Plar Alie Anir E SE Con .1 Veg	Protected Areas (NEMPAA & NPAES) Threatened ecosystems	7 ed. 7 8 12 12 16 16 16 16 17 17
-	4.5 4.5 4.5 5.1 5.1 5.2 5.3 5.4 5.4 5.4 5.1 6.1 6.2 6.3	.1 .2 .4 Veg Plar Alier Anir E SE Con .1 Veg Sen	Protected Areas (NEMPAA & NPAES) Threatened ecosystems	7 ed. 7 8 12 16 16 16 16 17 17 17
-	4.5 4.5 4.5 5.1 5.2 5.3 5.4 5.4 5.4 5.4 6.1 6.2 6.3 6.4	.1 .2 .3 .4 Veg Plar Alien Anir E SE Con .1 Veg Sen Issu	Protected Areas (NEMPAA & NPAES) Threatened ecosystems	7 . . 7 . . 8 12 12 16 16 16 16 17 17 17 17
-	4.5 4.5 4.5 5.1 5.2 5.3 5.4 5.4 5.4 5.4 6.1 6.2 6.3 6.4 MA	.1 2 3 E OE Plar Alie Anir E SE Con Sen Issu	Protected Areas (NEMPAA & NPAES) Threatened ecosystems	7 . . 7 . . 8 12 12 16 16 16 17 17 17 17 17 18 19
6	4.5 4.5 4.5 5.1 5.2 5.3 5.4 5.4 5.4 6.1 6.2 6.3 6.4 MA 7.1	.1 .2 .3 .4 Veg Plar Alie Anir E SE Con .1 Veg Sen Issu Inp	Protected Areas (NEMPAA & NPAES) Threatened ecosystemsError! Bookmark not define Eastern Cape Biodiversity Conservation Plan Conservation Status of plant species: Rare, or Threatened species SSERVATIONS AND DESCRIPTIONS etation types and description at Species Observed In Invasive Species SITIVITY servation and Spatial Planning Tools <i>ECBCP Critical Biodiversity Areas</i> etation sitivity map es identified R IN WHICH THE ENVIRONMENT MAY BE AFFECTED acts identified	7 7 8 12 16 16 16 17 17 17 17 17 17 18 19
6	4.5 4.5 4.5 5.1 5.2 5.3 5.4 5.1 6.1 6.2 6.3 6.4 MA 7.1 7.2	.1 .2 .3 .4 Veg Plar Alie Anir E SE Con Issu NNE Imp	Protected Areas (NEMPAA & NPAES)	7 7 7 8 12 16 16 16 17 17 17 17 17 17 17 17 18 19 20
6	4.5 4.5 4.5 5.1 5.2 5.3 5.4 5.1 5.2 5.3 5.4 5.1 6.1 6.2 6.3 6.4 MA 7.1 7.2 IMF	.1 2 3 4 Veg Plar Alier Anir E SE Con Sen Issu Imp Imp PACT	Protected Areas (NEMPAA & NPAES) Threatened ecosystemsError! Bookmark not define Eastern Cape Biodiversity Conservation Plan Conservation Status of plant species: Rare, or Threatened species SERVATIONS AND DESCRIPTIONS etation types and description th Species Observed	7 7 7 12 12 16 16 16 16 16 17 17 17 17 17 18 19 20 24
6	4.5 4.5 4.5 5.1 5.2 5.3 5.4 5.1 5.2 5.3 5.4 5.1 6.1 6.2 6.3 6.4 7.1 7.2 IMF 8.1	.1 2 3 E OE Plar Alie Anir E SE Con Issu Issu Imp Imp Con	Protected Areas (NEMPAA & NPAES)	7 7 7 12 12 16 16 16 17 17 17 17 17 19 20 24 24
6	4.5 4.5 4.5 5.1 5.2 5.3 5.4 5.1 5.2 5.3 5.4 5.1 6.1 6.2 6.3 6.4 MA 7.1 7.2 IMF 8.1 8.2	.1 2 3 E OE Plar Alier Alier E SE Con Issu Issu Imp D Con Curr	Protected Areas (NEMPAA & NPAES)	7 8. . 7 8. . 7 8. . 7 8. 12 16 16 17 17 17 18 19 20 24 24 24 24
6	4.5 4.5 4.5 5.1 5.2 5.3 5.4 5.1 6.2 6.3 6.4 6.2 6.3 6.4 7.1 7.2 IMF 8.1 8.2 8.3	.1 2 3 4 Veg Plar Alie Anir E SE Con Issu NNE Imp Con Curr Rec	Protected Areas (NEMPAA & NPAES)	7 7 12 16 16 7 17 17 17 17 19 20 24 24 24 24
6	4.5 4.5 4.5 5.1 5.1 5.2 5.3 5.4 5.1 6.1 6.2 6.3 6.4 7.1 7.2 IMF 8.1 8.2 8.3 <i>8.3</i>	.1 2 3 4 Veg Plar Alie Anir E SE Con Issu NNE Imp Con Curr Rec .1	Protected Areas (NEMPAA & NPAES)	7 . . 7 . . 7 12 16 16 16 17 17 17 17 18 19 20 24 24 24 24 24 24 24
6	4.5 4.5 4.5 5.1 5.1 5.2 5.3 5.4 SIT 6.1 6.2 6.3 6.4 7.1 7.2 IMF 8.1 8.2 8.3 8.3 8.3 8.3	1 2 3 4 Veg Plar Alie Anir E SE Con Issu Imp Con Issu Imp Con Cun Rec 2 1 2	Protected Areas (NEMPAA & NPAES)	7 . . 7 . . 7 1 2 16 16 16 17 17 17 17 18 19 20 2 4 24 22 24 22 24 22 24 22 24 25
6	4.5 4.5 4.5 5.1 5.1 5.2 5.3 5.4 5.1 6.1 6.2 6.3 6.4 7.1 7.2 IMF 8.1 8.2 8.3 <i>8.3</i>	.1 2 3 4 E OE Plar Alie Anir E SE Con Issu Imp Con Curr Rec 2 3	Protected Areas (NEMPAA & NPAES)	7 . .

ł	8.5	Environmental Statement and Opinion of the Specialist	27
9	REI	FERENCES	28
		DIX A	

LIST OF FIGURES

Figure 4.8: National Protected Areas Expansion Strategy map for the proposed Lambasi Feedlot	Error!
Bookmark not defined.	
Figure 4.9: Aquatic Critical Biodiversity Areas of the proposed study area, as per ECBCP. Error!	Bookmark
not defined.	
Figure 5.1: Vegetation types observed onsite	

LIST OF TABLES

Table 2.1. Criteria used for the analysis of the sensitivity of the area.	4
Table 2.2. Significance Rating Table.	7
Table 2.3. Impact Severity Rating.	8
Table 3.1: Environmental legislation considered in the preparation of the Ecological Impact Assessment	
the proposed feedlot	1
Table 4.1: List of potential plant SCC that may be found onsite	8
Table 6.1. Issues identified during the sensitivity assessment of the proposed study site and the differ	rent
phases of development	.18
Table 7.1. Impacts identified during the phases of the proposed feedlot	.19
Table 7.2. Assessment and mitigation of impacts during all phases of the development	.21
Table 8.1. Assessment of pre- and post-mitigation impact significance.	.24

1 THE PROJECT TEAM

In terms of Appendix 6 of the EIA Regulations (2014) a specialist report must contain-

- (a) details of-
 - (iii) the specialist who prepared the report; and
 - (iv) the expertise of that specialist to compile a specialist report including a curriculum vitae;
- (b) a declaration that the specialist is independent in a form as may be specified by the competent authority;

1.1 Details of specialist

Mr Peter De Lacy M.Sc

(Ecological Specialist)

Peter is an environmental consultant. He holds a BSc with majors in Environmental Science and Zoology, as well as a BSc (Hons) in Environmental Science both from Rhodes University. Peter's honours dissertation looked at the growth rate of indigenous street and garden trees and it has subsequently been published in the South African Journal of Botany. His MSc (Environmental Science) thesis was done through Rhodes University and is currently being examined. It looked at the woody species composition and congregant appreciation of the cultural and spiritual services provided by sacred areas in Grahamstown. He has an academic background in a range of fields including Urban Ecology and Forestry, Rehabilitation and Disturbance Ecology, Statistics, Environmental Impact Assessment, and Community-Based Natural Resource Management.

Dr Alan Carter Pr. Sci. Nat.

(Report reviewer)

As Director of the East London Office Alan has extensive training and experience in both financial accounting and environmental science disciplines with international accounting firms in South Africa and the USA. He is a member of the American Institute of Certified Public Accountants and holds a PhD in Plant Sciences. He is also a certified ISO14001 EMS auditor with the American National Standards Institute. Alan is registered with both the South African Council for Natural Scientific Professional (SACNASP).

Dr Cherie-Lynn Mack Pr. Sci. Nat.

(Report reviewer)

Principal Environmental Consultant, holds a PhD and MSc (with distinction) degrees in Environmental Biotechnology, with a BSc degree in Microbiology and Biochemistry. She has postgraduate research experience in industrial and domestic wastewater treatment technologies, with particular emphasis on the coal and platinum mining industries. Her interests lie in the water sector, with experience in ecological reserve determination and water quality monitoring and analysis. She has experience in water quality analysis and industrial wastewater treatment research.

1.2 Expertise

Projects Peter and Cherie have worked on include:

Name of project	Description of responsibility	Date completed
Element Debe Water Supply Scheme	Ecological Impact Assessment	March 2016
Phase 2 EIA (EC)		
BCMM Haven Hills Cemetery EIA (EC)	Ecological Impact Assessment	March 2016
InnoWind Riverbank Wind Energy	Wetland Impact Assessment	February 2016
Facility Ground truthing and		
permitting (EC)		
Mbhashe Local Municipality Road	Ecological Impact Assessment and Wetland	June 2015
Upgrade (EC)	Impact Assessment	
GIBB SANRAL N2 Green River to	Ecological Impact Assessment	November 2015
Zwelitsha Road Upgrade (EC)		
GIBB SANRAL N2 Bypass (EC)	Ecological Impact Assessment	February 2016
Expansion of the Mkhambathi Forest	Aquatic Impact Assessment	April 2016
Plantation (EC)		

1.3 Declaration

- I, Peter De Lacy, declare that, in terms of the National Environmental Management Act, 1998 (Act No. 107 of 1998), as amended and the Environmental Impact Assessment Regulations, 2014;
- I act as the independent specialist in this application;
- I will perform the work relating to the application in an objective manner, even if this results in views and findings that are not favourable to the applicant;
- I declare that there are no circumstances that may compromise my objectivity in performing such work;
- I have expertise in conducting the specialist report relevant to this application, including knowledge of the Act, Regulations and any guidelines that have relevance to the proposed activity;
- I will comply with the Act, Regulations and all other applicable legislation;
- I have no, and will not engage in, conflicting interests in the undertaking of the activity;
- I undertake to disclose to the applicant and the competent authority all material information in my possession that reasonably has or may have the potential of influencing any decision to be taken with respect to the application by the competent authority; and the objectivity of any report, plan or document to be prepared by myself for submission to the competent authority;
- all the particulars furnished by me in this report are true and correct; and
- I realise that a false declaration is an offence in terms of regulation 48 and is punishable in terms of section 24F of the Act.

2 INTRODUCTION

In terms of Appendix 6 of the EIA Regulations (2014) a specialist report must contain-

- (c) an indication of the scope of, and the purpose for which, the report was prepared;
- (d) the date and season of the site investigation and the relevance of the season to the outcome of the assessment;
- (e) a description of the methodology adopted in preparing the report or carrying out the specialised process;
- (i) a description of any assumptions made and any uncertainties or gaps in knowledge;
- (o) a description of any consultation process that was undertaken during the course of preparing the specialist report;
- (p) a summary and copies of any comments received during any consultation process and where applicable all responses thereto; and
- (q) any other information requested by the competent authority.

2.1 Project Background

South African National Roads Agency SOC Limited (SANRAL) has appointed V3 Consulting Engineers as Project Managers who have in turn subcontracted EOH Coastal & Environmental Services (EOH) as the project Environmental Assessment Practitioner (EAP). One of the responsibilities of the EAP is to undertake an Environmental Impact Assessment Baseline Sensitivity Assessment for the Proposed Upgrading of the National Route R63 Section 13 between Fort Beaufort (Km 35.77) and Alice (Km 58.86) within the Nkonkobe Local Municipality of the Eastern Cape Province. This report supports the EIA as a specialist Ecological Impact Assessment.

2.2 Need and Desirability

The upgrade and maintenance of National Roads is a SANRAL mandate and they are responsible for these activities. Road safety improvements are likely to result in fewer road accidents and improve traffic mobility. Jobs may be created for skilled and semi-skilled workers and there will be an opportunity for skills development during the construction phase. The proposed road upgrade will result in a safer and better quality road for its users by relieving traffic congestion, improving road safety, providing safer overtaking opportunities.

2.3 Project Locality

The proposed project is located on National Route R63 Section 13 between Fort Beaufort (Km 35.77) and Alice (Km 58.86) within the Nkonkobe Local Municipality of the Amathole District Municipality in the Eastern Cape Province, as indicated in Figure 2.1 below. The project starts at the intersection between the R67 and the R63 on the section from Adelaide. The route follows the R63 in an easterly direction and continues through the town of Fort Beaufort towards Alice for approximately 23km. The project ends at the Galloway Bridge just before the four-way stop entering the town of Alice.

The major aspects of this project include the following:

- Increasing road reserve width from 30m to a minimum of 50m wide,
- General widening of the existing road cross section for climbing lanes and 2.5m surfaced shoulders. The main carriageway is 6,4m and needs to be increased to 12,4m. The total width with the addition of passing lanes will be 14,6m.
- Substantial vertical and horizontal geometric improvements from generally a 80km/h to 100/120km/h design speed,
- Rehabilitation of pavement structure on existing alignment and construction of new pavement on new alignment, all for which suitable material will need to be sourced,

1

- Cut faces (existing and new) requiring stabilisation,
- Widening and/or new construction of existing bridges, agricultural underpass and drainage structures.
- Utilising a current Hard Rock Quarry close to Alice that currently belongs to a Community Trust.
- Opening of 7 new borrow pits.

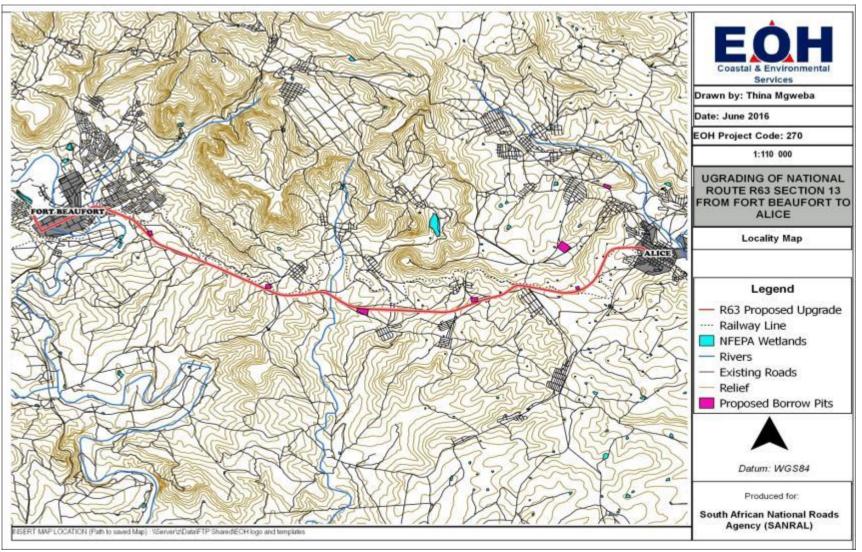


Figure 2.1: Locality Map of the R63 Section 13 Road Upgrade

2.4 Terms of Reference

The Terms of Reference (ToR) for the Ecological Impact Assessment are provided below.

A detailed survey of the site will be undertaken to determine the possibility of there being listed threatened or protected ecosystems and species on the proposed project site. If any of these are found, the Environmental Management Programme (EMPr) will include recommended measures to remove or otherwise protect plant species found on the site that are afforded protection under the National Environmental Management: Biodiversity Act (no. 10 of 2004; NEMBA), during construction.

The ToR for an Ecological Impact Assessment includes:

- 1. Record the plant species that occur within the study area, based on field surveys;
- 2. Identify, and locate where possible, any plant Species of Conservation Concern (SCC), namely Threatened, Near Threatened, Rare (species with conservation status or which are) and endemic species (to the area);
- 3. All SCC's will be discussed in detail;
- 4. Provide a general description of the status of the water resources of the area according to published literature.
- 5. Provide a sensitivity map of the study areas in order for the proponent to better place the layout of the project's infrastructure;
- 6. Once a sensitivity map has been created, the consultant must suggest ecological corridors around or adjacent to the suggested project area, especially through sensitive sites or vegetation;
- 7. Identify and assess the environmental significance of the identified botanical impacts using the methodology prescribed by EOH, as this methodology is compliant with international best practice in EIA; and
- 8. Provide practical and realistic recommendations to mitigate the identified ecological impacts.

2.5 Approach

The study site and surrounding areas were assessed using a two-phased approach. Firstly, a desktop assessment of the site was conducted in terms of current vegetation classifications and biodiversity programmes and plans.

Further to the above, a site visit was conducted on 6 July 2016 in order to assess the actual ecological state and current land-use, identify potential sensitive ecosystems and identify plant species of special concern associated with the proposed project activities. The site visits also served to inform potential impacts of the proposed project and how it may impact on the surrounding ecological environment.

2.6 Assumptions and Limitations

This report is based on currently available information and, as a result, the following limitations and assumptions are implicit:-

• The data analysed in this report is based on a single site survey of plant and animal species. Therefore seasonal trends are not assessed. In addition, some plant species, with particular seasonal/short-lived flowering, may have gone undetected.

2.7 Methodology

The aim of this assessment is to identify areas of ecological importance and to evaluate these in terms of their conservation importance. In order to do so, the ecological sensitivity of the area is assessed as well as an identification of potential plant Species of Conservation Concern (SCC) that may occur in habitats present in the area.

To a large extent, the condition and sensitivity of the vegetation will also determine the presence of animal SCC and areas with high faunal biodiversity. It is for this reason that the assessment focuses on the vegetation aspects of the site, and includes only a small section on the fauna recorded and expected to live on the site.

It is not the aim of this study to produce a complete list of all animal and plant species occurring in the region, but rather to examine a representative sample. It is however, important to note that areas of high sensitivity as well as SCC have been identified as far as possible, either from records from the site or a review of their habitat requirements, and whether or not these habitats occur within the site. The aim of this study is to identify areas of high sensitivity and those that may be subject to significant impacts from the project. It is important to note that an aquatic impact assessment has been conducted and as such those areas of ecological importance will be included in the sensitivity section of this report. Aspects that would increase impact significance include:

- Presence of plant SCC.
- Presence of animal SCC.
- Vegetation types (which also constitute faunal habitats) of conservation concern.
- Areas of high biodiversity.
- The presence of process areas:
 - Ecological corridors
 - Complex topographical features (especially steep and rocky slopes that provide niche habitats for both plants and animals).

2.7.1 Species of conservation concern

Plant SCC

Data on the known distribution and conservation status for each potential plant SCC needs to be obtained in order to develop a list of SCC. These plant species are those that may be impacted significantly by the proposed activity. In general these will be species that are already known to be threatened or at risk. Efforts to provide the conservation status ('red list' status) of individual species may provide additional valuable information on SCC (see http://www.iucnredlist.org/). Species that are afforded special protection, which are protected by CITES (Convention on International Trade in Endangered Species of Wild Flora and Fauna) are also regarded as SCC (see http://www.cites.org/).

Animal SCC

Animal SCC in terms of the project area is defined as:

Threatened species:

- Animal species listed in the Endangered or Vulnerable categories in the revised South African Red Data Books (SA RDB – amphibians, du Preez and Carruthers, 2009; reptiles, Branch 1988; birds, SA Birding, 2008; terrestrial mammals, Apps, 2000); and/or
- 2. Species included in other international lists (e.g., 2010 International Union for Conservation of Nature (IUCN) Red List of Threatened Animals).

Definitions

The following definitions of the conservation status of plant and animal SCC are provided (Source: SANBI Red Data List):

- Critically Endangered (CR) A taxon is Critically Endangered when the best available evidence indicates that it meets any of the criteria A to E for Critically Endangered (see Section V of the Red Data List), and it is therefore considered to be facing an extremely high risk of extinction in the wild.
- Endangered (EN) A taxon is Endangered when the best available evidence indicates that it meets any of the criteria A to E for Endangered (see Section V of the Red Data List), and it is therefore considered to be facing a very high risk of extinction in the wild.
- **Vulnerable (VU)** A taxon is Vulnerable when the best available evidence indicates that it meets any of the criteria A to E for Vulnerable, and it is therefore considered to be facing a high risk of extinction in the wild.
- Near Threatened (NT) A taxon is Near Threatened when it has been evaluated against the criteria but does not qualify for Critically Endangered, Endangered or Vulnerable now, but is close to qualifying for or is likely to qualify for a threatened category in the near future.
- Sensitive species Species not falling in the categories above but listed in:
 - Appendix 1 or 2 of the Convention of International Trade in Endangered Species (CITES).
- Endemic species Species endemic to South Africa, and more specifically Eastern Cape.
- Least concern (LC) A taxon is of Least Concern when it does not qualify for any of the other categories. Widespread and abundant taxa are typically listed in this category.

2.7.2 Sampling protocol

Vegetation

The entire site was observed to evaluate the vegetation of the study area and to add detailed information on the plant communities present. The site observation took into account the amount of time available for the study and limitations such as the seasonality of the vegetation.

Vegetation within the entire site was and surveyed and vegetation communities were then described according to the dominant species recorded from each type. These were then mapped and assigned a sensitivity score.

<u>Animals</u>

The assessment of animals was based on a general observation of species noted onsite during the site assessment, but with particular consideration of potential animal SCC based on the onsite vegetation.

2.7.3 Vegetation mapping

Mucina and Rutherford (2006) developed the National Vegetation map as part of a South African National Biodiversity Institute (SANBI) funded project: "It was compiled in order to provide floristically based vegetation units of South Africa, Lesotho and Swaziland at a greater level of detail than had been available before." The map was developed using a wealth of data from several contributors and has allowed for the best national vegetation map to date, the last being that of ACocks developed over 50 years ago. The SANBI Vegetation map informs finer scale bioregional plans such as in fall STEP. This SANBI Vegetation map project has two main aims:

• to determine the variation in and units of southern African vegetation based on the analysis and synthesis of data from vegetation studies throughout the region, and

3

 to compile a vegetation map. The aim of the map was to accurately reflect the distribution and variation on the vegetation and indicate the relationship of the vegetation with the environment. For this reason the collective expertise of vegetation scientists from universities and state departments were harnessed to make this project as comprehensive as possible.

The map and accompanying book describes each vegetation type in detail, along with the most important species including endemic species and those that are biogeographically important. This is the most comprehensive data for vegetation types in South Africa.

This is compared to actual conditions of vegetation observed onsite during the site assessment through mapping from aerial photographs, satellite images, literature descriptions (e.g. SANBI and ECBCP) and related data gathered on the ground.

2.7.4 Sensitivity assessment

This section of the report explains the approach to determining the ecological sensitivity of the study area on a broad scale. The approach identifies zones of high, moderate and low sensitivity according to a system developed by EOH and used in numerous ecological studies. It must be noted that the sensitivity zonings in this study are based solely on ecological characteristics and social and economic factors have not been taken into consideration. The sensitivity analysis described here is based on 10 criteria which are considered to be of importance in determining ecosystem and landscape sensitivity. The method predominantly involves identifying sensitive vegetation or habitat types, topography and land transformation (Table 2.1).

Although very simple, this method of analysis provides a good, yet conservative and precautionary assessment of the ecological sensitivity.

	CRITERIA	LOW SENSITIVITY	MODERATE SENSITIVITY	HIGH SENSITIVITY
1	Topography	Level or even	Undulating; fairly steep slopes	Complex and uneven with steep slopes
2	Vegetation - Extent or habitat type in the region	Extensive	Restricted to a particular region / zone	Restricted to a specific locality / site
3	Conservation status of fauna / flora or habitats	Well conserved independent of conservation value	Not well conserved, moderate conservation value	Not conserved - has a high conservation value
4	Species of special concern - Presence and number	None, although occasional regional endemics	No endangered or vulnerable species, some indeterminate or rare endemics	One or more endangered and vulnerable species, or more than 2 endemics or rare species
5	Habitat fragmentation leading to loss of viable populations	Extensive areas of preferred habitat present elsewhere in region not susceptible to fragmentation	Reasonably extensive areas of preferred habitat elsewhere and habitat susceptible to fragmentation	Limited areas of this habitat, susceptible to fragmentation
6	Biodiversity contribution	Low diversity or species richness	Moderate diversity, and moderately high species richness	High species diversity, complex plant and animal communities
7	Visual quality of the site or landscape from other vantage points	Site is hidden or barely visible from any vantage points with the exception in some cases from the	Site is visible from some or a few vantage points but is not obtrusive or very conspicuous	Site is visible from many or all angles or vantage points

Table 2.1. Criteria used for the analysis of the sensitivity of the area.

CRITERIA		LOW SENSITIVITY	MODERATE SENSITIVITY	HIGH SENSITIVITY
		sea		
8	Erosion potential or instability of the region	Very stable and an area not subjected to erosion	Some possibility of erosion or change due to episodic events	Large possibility of erosion, change to the site or destruction due to climatic or other factors
9	Rehabilitation potential of the area or region	Site is easily rehabilitated	There is some degree of difficulty in rehabilitation of the site	Site is difficult to rehabilitate due to the terrain, type of habitat or species required to reintroduce
10	Disturbance due to human habitation or other influences (alien invasive species)	Site is very disturbed or degraded	There is some degree of disturbance of the site	The site is hardly or very slightly impacted upon by human disturbance

A sensitivity map was drawn up with the aid of a satellite image so that the sensitive regions and vegetation types could be plotted. The following was also taken into account:

2.7.5 Biodiversity

ECBCP is a detailed, low-level conservation mapping tool for land-use planning purposes. The aim of ECBCP is to map critical biodiversity areas through a systematic conservation planning process. The current biodiversity plan includes the mapping of priority aquatic features, land-use pressures, critical biodiversity areas and develops guidelines for land and resource-use planning and decision-making.

The main outputs of the ECBCP are "critical biodiversity areas" (CBAs), which are allocated the following management categories:

CBA 1 = Maintain in a natural state

CBA 2 = Maintain in a near-natural state

Land use outputs not classified as CBAs are called Biodiversity Land Management Classes (BLMCs) and are allocated the following management categories.

BLMC 3 = Functional Landscapes BLMC 4 = Towns & Settlements BLMC 4 = Woodlots & Plantations BLMC 4 = Cultivated Land

ECBCP maps the CBAs based on extensive biological data and input from key stakeholders. Although ECBCP is mapped at a finer scale than the National Spatial Biodiversity Assessment (Driver et al., 2005) it is still, for the large part, inaccurate and "course". Therefore it is imperative that the status of the environment, for any proposed development MUST first be verified before the management recommendations associated with the ECBCP are considered (Berliner and Desmet, 2007). It is also important to note that in absence of any other biodiversity plan, the ECBCP has been adopted by the Provincial Department of Economic Development, Environmental Affairs and Tourism (DEDEAT) as a strategic biodiversity plan for the Eastern Cape.

2.7.6 Protected Areas

The purposes of identifying areas that are protected according to the National Environmental Management: Protected Areas (Act No. 57 of 2003; NEMPAA) are:

- To protect ecologically viable areas representative of South Africa's biological diversity and its natural landscapes and seascapes in a system of protected area.
- To preserve the ecological integrity of these areas.
- To conserve biodiversity in these areas.
- To protect areas representative of all ecosystems, habitats and species naturally occurring in South Africa.
- To protect South Africa's threatened or rare species.
- To protect an area which is vulnerable or ecologically sensitive.
- To assist in ensuring the sustained supply of environmental goods and services.
- To provide for the sustainable use of natural or biological resources.
- To create or augment destinations for nature based tourism.
- To manage the inter-relationship between natural environment biodiversity, human settlement and economic development.
- Generally to contribute to human, social, cultural, spiritual and economic development.
- To rehabilitate and restore degraded ecosystems and promote the recovery of endangered and vulnerable species.

The goal of the National Protected Areas Expansion Strategy (NPAES) is to achieve cost-effective protected area expansion for ecological sustainability and increased resilience to climate change. It sets targets for protected area expansion, provides maps of the most important areas for protected area expansion, and makes recommendations on mechanisms for protected area expansion. The NPAES has classified protected areas into three categories: formally protected areas, informally protected areas and focus areas. Focus areas are large, intact and unfragmented areas suitable for the creation or expansion of large protected areas.

2.8 Impact assessment

2.8.1 Impact rating methodology

To ensure a direct comparison between various specialist studies, a standard rating scale has been defined and will be used to assess and quantify the identified impacts. This is necessary since impacts have a number of parameters that need to be assessed. Five factors need to be considered when assessing the significance of impacts, namely:

- Relationship of the impact to **temporal scales** the temporal scale defines the significance of the impact at various time scales, as an indication of the duration of the impact.
- Relationship of the impact to **spatial scales** the spatial scale defines the physical extent of the impact.
- The severity of the impact the **severity/beneficial scale** is used in order to scientifically evaluate how severe negative impacts would be, or how beneficial positive impacts would be on a particular affected system (for ecological impacts) or a particular affected party.
- The severity of impacts can be evaluated with and without **mitigation** in order to demonstrate how serious the impact is when nothing is done about it. The word 'mitigation' means not just 'compensation', but also the ideas of containment and remedy. For beneficial impacts, optimization means anything that can enhance the benefits. However, mitigation or optimization must be practical, technically feasible and economically viable.

- The likelihood of the impact occurring the likelihood of impacts taking place as a result of project actions differs between potential impacts. There is no doubt that some impacts would occur (e.g. loss of vegetation), but other impacts are not as likely to occur (e.g. vehicle accident), and may or may not result from the proposed development. Although some impacts may have a severe effect, the likelihood of them occurring may affect their overall significance.
- Each criterion is ranked with scores assigned as presented in Table 3-2 to determine the **overall significance** of an activity. The criterion is then considered in two categories, viz. effect of the activity and the likelihood of the impact. The total scores recorded for the effect and likelihood are then read off the matrix presented in Table 3-3, to determine the overall significance of the impact. The overall significance is either negative or positive.
- The **significance scale** is an attempt to evaluate the importance of a particular impact. This evaluation needs to be undertaken in the relevant context, as an impact can either be ecological or social, or both. The evaluation of the significance of an impact relies heavily on the values of the person making the judgment. For this reason, impacts of a social nature need to reflect the values of the affected society.

Cumulative Impacts

Cumulative impacts affect the significance ranking of an impact because the impact is taken in consideration of both onsite and offsite sources. For example, pollution making its way into a river from a development may be within acceptable national standards. Activities in the surrounding area may also create pollution which does not exceed these standards. However, if both onsite and offsite activities take place simultaneously, the total pollution level may exceed the standards. For this reason it is important to consider impacts in terms of their cumulative nature.

Seasonality

Although seasonality is not considered in the ranking of the significance, it may influence the evaluation during various times of the year. As seasonality will only influence certain impacts, it will only be considered for these, with management measures being imposed accordingly (i.e. dust suppression measures being implemented during the dry season).

Temporal Scale	
(The duration of the imp	pact)
Short term	Less than 5 years (many construction phase impacts are of a short duration).
Medium term	Between 5 and 20 years.
Long term	Between 20 and 40 years (from a human perspective almost permanent).
Permanent	Over 40 years or resulting in a permanent and lasting change that will always be
	there.
Spatial Scale	
(The area in which any ir	npact will have an affect)
Individual	Impacts affect an individual.
Localised	Impacts affect a small area of a few hectares in extent. Often only a portion of
	the project area.
Project Level	Impacts affect the entire project area.

Table 2.2. Significance Rating Table.

Ecological Impact	Assessment – October 2016

Ecological Impact Assessment – October 2016		
Surrounding Areas	Impacts that affect the area surrounding the development	
Municipal	Impacts affect either the Local Municipality, or any towns within them.	
Regional	Impacts affect the wider district municipality or the province as a whole.	
National	Impacts affect the entire country.	
International/Global	Impacts affect other countries or have a global influence.	
Will definitely occur	Impacts will definitely occur.	
Degree of Confidence of	r Certainty	
-	nich one has predicted the significance of an impact)	
Definite	More than 90% sure of a particular fact. Should have substantial supportive data.	
Probable	Over 70% sure of a particular fact, or of the likelihood of that impact occurring.	
Possible	Only over 40% sure of a particular fact, or of the likelihood of an impact occurring.	
Unsure	Less than 40% sure of a particular fact, or of the likelihood of an impact occurring.	

Table 2.3. Impact Severity Rating.

Overall Significance	Overall Significance			
(The combination of all the above criteria as an overall significance)				
VERY HIGH NEGATIVE	VERY BENEFICIAL			
These impacts would be considered by society as cor	nstituting a major and usually permanent change to			
the (natural and/or social) environment, and usually i	result in severe or very severe effects, or beneficial			
or very beneficial effects.				
Example: The loss of a species would be viewed by inf				
Example: The establishment of a large amount of infra				
few services, would be regarded by the affected	parties as resulting in benefits with VERY HIGH			
significance.				
HIGH NEGATIVE	BENEFICIAL			
These impacts will usually result in long term effects	on the social and/or natural environment. Impacts			
rated as HIGH will need to be considered by society	as constituting an important and usually long term			
change to the (natural and/or social) environment. So	ciety would probably view these impacts in a serious			
light.				
Example: The loss of a diverse vegetation type, we significance rating of HIGH over the long term, as the a				
Example: The change to soil conditions will impact the				
(such as people growing crops in the soil) would be HI				
MODERATE NEGATIVE	SOME BENEFITS			
These impacts will usually result in medium to long term effects on the social and/or natural environment.				
Impacts rated as MODERATE will need to be considered by society as constituting a fairly important and				
usually medium term change to the (natural and/or social) environment. These impacts are real but not				
substantial.				
Example: The loss of a sparse, open vegetation type of low diversity may be regarded as MODERATELY				
significant.				
Significant.				

These impacts will usually result in medium to short term effects on the social and/or natural environment. Impacts rated as LOW will need to be considered by the public and/or the specialist as constituting a fairly unimportant and usually short term change to the (natural and/or social) environment. These impacts are not substantial and are likely to have little real effect.

Example: The temporary changes in the water table of a wetland habitat, as these systems are adapted to fluctuating water levels.

Example: The increased earning potential of people employed as a result of a development would only result in benefits of LOW significance to people who live some distance away.

NO SIGNIFICANCE

There are no primary or secondary effects at all that are important to scientists or the public.

Example: A change to the geology of a particular formation may be regarded as severe from a geological perspective, but is of NO significance in the overall context.

DON'T KNOW

In certain cases it may not be possible to determine the significance of an impact. For example, the primary or secondary impacts on the social or natural environment given the available information.

Example: The effect of a particular development on people's psychological perspective of the environment.

2.9 Assumptions and Limitations

This report is based on currently available information and, as a result, the following limitations and assumptions are implicit–

- The data analysed in this report is based on one site surveys of plant species. Therefore seasonal trends are not assessed. In addition, some plant species, with particular seasonal/short-lived flowering, may have gone undetected.
- A detailed faunal survey was not conducted. Opportunistic sightings/observations of animals occurring within the study site were recorded. This information, combined with an assessment of potential habitat to support faunal species, was used to determine the likelihood of the presence of animal species within the project area.

3 RELEVANT LEGISLATION

The proposed road upgrades and mining sites will be subject to the requirements of various items of South African Legislation. These are described below.

Table 3.1: Environmental legislation considered in the preparation of the Ecological Impact Assessment for the proposed road upgrade.

Title of Environmental legislation, policy or guideline	Implications for the upgrade of the National Route R63
Constitution Act (No. 108 of 1996)	Obligation to ensure that the proposed development will not result in pollution and ecological degradation; and Obligation to ensure that the proposed development is ecologically sustainable, while demonstrating economic and social development.
National Environmental Management Act (NEMA) (No. 107 of 1998)	The developer must apply the NEMA principles, the fair decision-making and conflict management procedures that are provided for in NEMA. The developer must apply the principles of Integrated Environmental Management and consider, investigate and assess the potential impact of existing and planned activities on the environment, socio-economic conditions and the cultural heritage.
National Environment Management: Biodiversity Act (No. 10 of 2004)	The proposed development must conserve endangered ecosystems and protect and promote biodiversity; Must assess the impacts of the proposed development on endangered ecosystems; No protected species may be removed or damaged without a permit; The proposed site must be cleared of alien vegetation using appropriate means.
National Water Act (No. 36 of 1998)	This Act provides details of measures intended to ensure the comprehensive protection of all water resources, including the water reserve and water quality. This proposed development will likely trigger the need for a water-use license according to Sections 21 (c) and (i) of the Act (See Aquatic Impact Assessment).
National Heritage Resource Act (25 of 1999)	Protection of natural and cultural heritage sites into the layout and operation of the project, where applicable. Ensuring compliance with both the South African Heritage Resources Agency (SAHRA) and the Eastern Cape Provincial Heritage Resources Agency (ECPHRA)

The following guidelines and documents are relevant to the project:

Eastern Cape Province

Eastern Cape Biodiversity Conservation Plan (2007) The Eastern Cape Provincial Spatial Development Plan (November 2011) The Provincial Growth and Development Plan (2004 - 2014) The Provincial White Paper on Transport for Sustainable Development (2001) The Rural Transport Plan Strategic Framework (2004)

4 DESCRIPTION OF THE ENVIRONMENT

The study sites and surrounding areas were described using a two-phased approach. Firstly, a desktop assessment of the site was conducted in terms of current vegetation classifications and biodiversity programmes and plans. This was followed by a site visit in order to assess the actual ecological state, current land-use, identify potential sensitive ecosystems and identify plant species located on the proposed project site.

4.1 Background and Literature review

Published literature on the ecology of the area was referenced in order to describe the study site in the context of the region and the Eastern Cape Province. The following documents/plans are referenced:

- SANBI vegetation (Mucina & Rutherford, 2006)
- Eastern Cape Biodiversity Conservation Plan (ECBCP)
- The National Freshwater Ecosystem Priority Areas (NFEPA)
- National Protected Areas Act (NO. 57 of 2003; NEMPAA) and the National Protected Areas Expansion Strategy (NPAES)
- Review of the SANBI Red Data List
- Convention on International Trade in Endangered Species (CITES),
- International Union for Conservation of Nature (IUCN),
- Provincial Nature Conservation Ordinance (PNCO),
- National Biodiversity Management: Biodiversity Act (NEMBA) List of Threatened or Protected Species,
- National Biodiversity Management: Biodiversity Act (NEMBA) List of Alien Invasive Vegetation
- Department of Agriculture, Forestry and Fisheries (DAFF) List of Protected Trees

4.1.1 Climate

Fort Beaufort normally receives about 403mm of rain per year, with most rainfall occurring mainly during autumn. It receives the lowest rainfall (7mm) in July and the highest (66mm) in March. The average midday temperatures for Fort Beaufort range from 19.3°C in June to 28.3°C in January. The region is the coldest during July when temperatures drop to 5.6°C on average during the night.

4.1.2 Topography, Geology and soils

The local region primarily consists of undulating plains to moderately steep sloped landscapes sometimes with shallow, incised drainage valleys. Figure 4.1 portrays the elevation profile of the National Route R63 from fort Beaufort to Alice. The average slope along the 69 km stretch is 3.5%. Figure 4.2 indicates the topography of the Fort Beaufort Alice area using 20 m contour lines. All 7 mining sites are located on flat to gently sloping plains.

Alternating mudstones and sandstones derived from the Adelaide Subgroup of the Karoo Supergroup of rocks are found onsite as well as Jurassic Dolerite dyke & sill intrusions (Geology South Africa II).

The substrate consists of primary loamy soils with clay-loams occurring closer to Fort Beaufort. Although Fa & Fc land types dominates, other land types like Db & Fb may occur.

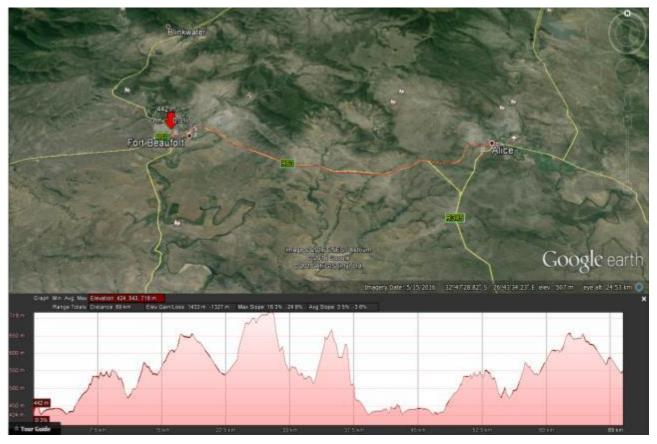


Figure 4.1: Elevation profile for the National Route R63 from Fort Beaufort to Alice.

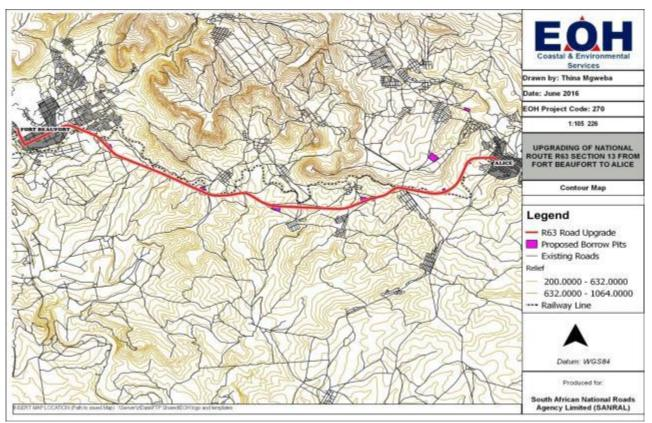


Figure 4.2: Contour Map of the R63 Section 13 Road Upgrade and borrow pit sites.

4.2 Vegetation and Floristics

4.2.1 SANBI classification (Mucina and Rutherford, 2006)

The following National & Provincial Plans are used to describe vegetation floristics that may potentially occur along the R63 road section:

- SANBI classification (Mucina and Rutherford, 2006)
- STEP classification
- DAFF Forestry classification

Two vegetation types are found along the R63 road section 13 namely:

- Bedford Dry Grassland
- Bhisho Thornveld

Bedford Dry Grassland

Bedford Dry Grassland vegetation is a sub-escarpment grassland type and forms part of the Grassland Biome.

This vegetation type is found on just east of Fort Beaufort (Figure 4.3) and is located on gently undulating plains that supports open, dry grassland interspersed with *Acacia karroo* woodland vegetation, especially along drainage lines. The grassland is relatively short (10-100cm in height) and is dominated by *Digitaria argyrograpta, Tragus koelerioides, Eragrostis curvula* and *Cymbopogon caesius*. It may also contain a dwarf shrubby component of karroid origin.

Mucina and Rutherford (2006) classify Bedford Dry Grassland as having a **LEAST THREATENED** Conservation Status. The NSBA Conservation Target for this vegetation type is 23%.

Bhisho Thornveld

Bhisho Thornveld vegetation is a sub-escarpment savanna type and forms part of the Savanna Biome.

Bhisho Thornveld is found on undulating to moderately steep slopes in large sections of the Eastern Cape Province. It is an open savanna characterised by small trees of *Acacia natalitia* with a short to medium, dense, sour grassy understorey, which is dominated by *Themeda triandra* when in good condition. A diversity of other woody species also occurs, often increasing under conditions of overgrazing.

Mucina and Rutherford (2006) classify the Bhisho Thornveld as **LEAST THREATENED**. The NSBA Conservation Target for this vegetation type is 25%.

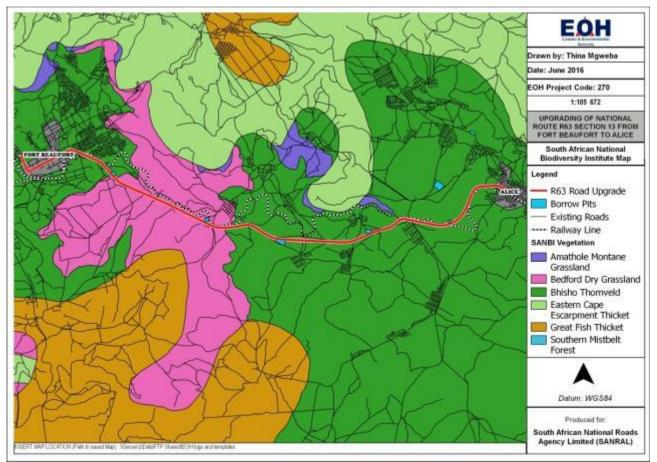


Figure 4.3: SANBI Vegetation Map of the R63 Section 13 Road Upgrade.

Only 1 mine site (BP07) is located on Bedford Dry Grassland vegetation while all other mine sites are found on Bhisho Thornveld.

4.2.2 STEP Classification

No thicket vegetation is found along the R63 Section 13 road.

4.2.3 Forest classification

No natural forest will be impacted by the proposed road development.

4.3 Surface hydrology

The National Route R63 from Fort Beaufort to Alice traverses numerous rivers, river tributaries and drainage lines as indicated in Figure 4.4 below. The road route also falls within numerous wetland buffers.

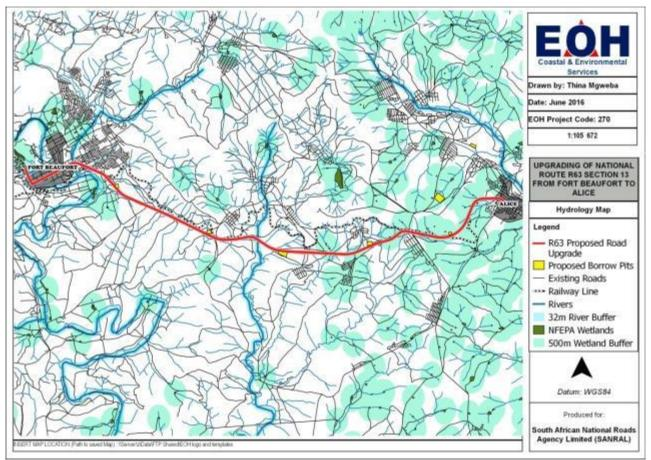


Figure 4.4: Hydrology Map of the R63 Section 13 Road Upgrade and borrow pit sites.

SANRAL identified twenty-three (23) water crossings along the proposed road upgrade route and EOH identified an additional eleven (11) possible water crossings. These '*water crossings*' includes sections of the road that traverse or fall within the regulatory buffer of rivers, river tributaries, drainage lines and wetlands.

Three mine sites are all located within 50 meters of a river/stream/drainage system and will require a Water Use Licence (WUL) from the Department of Water & Sanitation (DWS) prior to commencement of any mining activity onsite. None of the other mine site is located within 50 meters of a water body.

None of the mine sites are located within 500m of a wetland.

4.4 Land use

The current land uses in the vicinity of the R63 Section 13 road upgrade site are explained in Table 4.1 below and depicted in Figure 4.5 on the following page.

Tuble 4.1. The main and uses in the vielinty of the road upgrade.				
Land Use Type	Color id in Figure 5.7	Affected by Road Upgrade (Yes/No/Maybe)	Mine site located in land use type	
Cultivated land/agricultural land	Orange areas	Maybe	-	
NFEPA Wetlands	Blue areas	Yes	-	
High Urban Density (Towns of Fort Beaufort and Alice)	Grey areas	Yes	-	
Existing Roads	Black lines	Yes	-	
Rivers, tributaries and drainage lines	Blue lines	Yes	-	
Existing Railway Track	Black and White lines	No	-	

Table 4.1: The main land uses in the vicinity of the road upgrade.

Ecological Impa	ct Assessment -	October 2016

Land Use Type	Color id in Figure 5.7	Affected by Road Upgrade (Yes/No/Maybe)	Mine site located in land use type
Low Urban Density	Yellow areas	No	-
Woodland	Green areas	No	-
Orchard	Purple areas	No	-
Thicket and Bushland	Light beige	Yes	-
Degraded thicket and bushland	Light brown	Yes	-
Unimproved grassland	Light Green	No	BP01; BP08
Natural vegetation	No color	Yes	BP03; BP04; BP05; BP06; BP07

The current land uses that are likely to be impacted by the R63 Section 13 road upgrade are:

- Wetlands;
- Rivers;
- tributaries and drainage lines; and
- natural vegetation.

The land uses that are likely to be impacted by the mine sites are:

- Unimproved grassland
- Natural vegetation

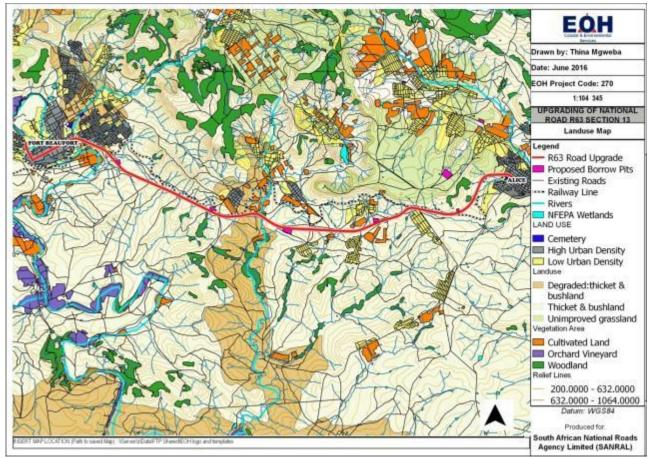


Figure 4.5: Land Use Map of the R63 Section 13 Road Upgrade.

4.5 Biodiversity Conservation

South Africa's policy and legislative framework for biodiversity is well developed, providing a strong basis for the conservation and sustainable use of biodiversity. South Africa is one of the few countries in the world to have a Biodiversity Act and a National Biodiversity Institute.

Key components of the national policy and legislative framework for biodiversity include:

- The White Paper on the Conservation and Sustainable Use of South Africa's Biological Diversity (1997)
- The National Environmental Management: Biodiversity Act (Act 10 of 2004)
- The National Environmental Management: Protected Areas Act (Act 57 of 2003)
- The National Biodiversity Strategy and Action Plan (NBSAP) (2005)
- The National Spatial Biodiversity Assessment (NSBA) (2004, currently being reviewed and updated)
- The National Biodiversity Framework (NBF) (2008)
- The National Protected Area Expansion Strategy (NPAES) (2008)

In addition to national legislation, some of South Africa's nine provinces have their own provincial biodiversity legislation, as nature conservation is a concurrent function of national and provincial government in terms of the Constitution (Act 108 of 1996). The relevant biodiversity plan in the Eastern Cape is the ECBCP (2007).

4.5.1 Protected Areas (NEMPAA & NPAES)

There are no known National, Provincial or locally protected areas found within the general study area.

4.5.2 Threatened or protected ecosystems (NEMBA)

There are no NEMBA (National list of ecosystems that are threatened and in need of protection; 2014) classified ecosystems found within the study area.

4.5.3 Eastern Cape Biodiversity Conservation Plan

The Eastern Cape Biodiversity Conservation Plan (ECBCP) attempts to map priorities areas for conservation in the province, as well as assigning land use categories depending on current conditions of unit areas and conservation targets that need to be achieved (Berliner *et al.* 2007). ECBCP, although mapped at a finer scale than the National Spatial Biodiversity Assessment is still, for the large part, inaccurate and "course" (Driver et al., 2005). Therefore it is imperative that the status of the environment, for any proposed development MUST first be verified before the management recommendations associated with the ECBCP are considered (Berliner and Desmet, 2007).

The main outputs of the Eastern Cape Biodiversity Conservation Plan (ECBCP) are the identification of *"critical biodiversity areas"* or CBAs, which are allocated the following management categories:

CBA 1 = Maintain in a natural state **CBA 2 =** Maintain in a near-natural state

A portion of the road upgrade close to Fort Beaufort (Figure 4.6) falls within areas that are classified as CBA 2.

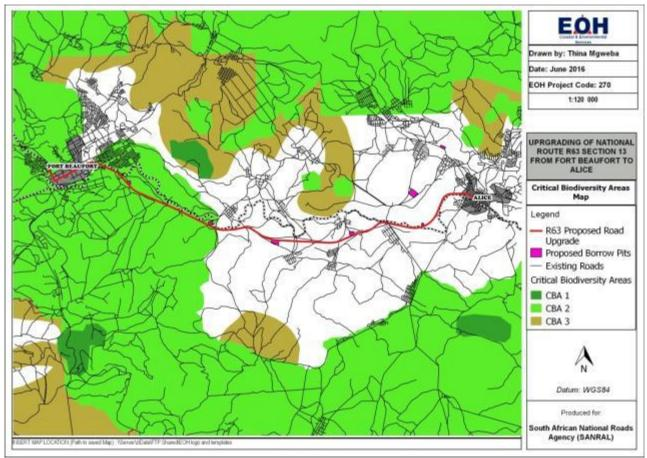


Figure 4.6: ECBCP CBA Map of the R63 Section 13 Road Upgrade and borrow pit sites.

4.5.4 Conservation Status of plant species: Rare, or Threatened species

The following is a list of potential plant species of conservation concern (SCC) derived from current literature for vegetation found in the area as well as the international IUCN Red Data List, the South African Red Data List, DAFF protected trees and the PNCO. The results are summarised in Table 4.2.

Family	Species	Common name	Threat status
AMARYLLIDACEAE	Brunsvigia gregaria R.A.Dyer	Candelbra Flower	Protected (PNCO)
	Cyrtanthus sanguineus		
	(Lindl.) Walp. subsp.		
AMARYLLIDACEAE	sanguineus	Kei Lily	Protected (PNCO)
	Cyrtanthus smithiae Watt ex		
AMARYLLIDACEAE	Harv.		Protected (PNCO)
AMARYLLIDACEAE	Haemanthus albiflos Jacq.	Paint Brush	Protected (PNCO)
	Haemanthus humilis Jacq.		
AMARYLLIDACEAE	subsp. humilis		Protected (PNCO)
AMARYLLIDACEAE	Nerine undulata (L.) Herb.	Nerine	Protected (PNCO)
	Scadoxus puniceus (L.) Friis &		
AMARYLLIDACEAE	Nordal	Paintbrush Lily	Protected (PNCO)
	Acokanthera oppositifolia		
APOCYNACEAE	(Lam.) Codd	Bushman's Poison	Protected (PNCO)
	Brachystelma circinatum		
APOCYNACEAE	E.Mey.	Bird-Cage Brachystelma	Protected (PNCO)
APOCYNACEAE	Carissa bispinosa (L.) Desf. ex	Num-Num	Protected (PNCO)

Table 4.1: List of potential plant SCC that may be found onsite

Family	Species	Common name	Threat status
	Brenan		
	Ceropegia bowkeri Harv.		
	subsp. sororia (Harv. ex		
APOCYNACEAE	Hook.f.) R.A.Dyer		Protected (PNCO)
APOCYNACEAE	Ceropegia carnosa E.Mey.		Protected (PNCO)
	Cynanchum ellipticum (Harv.)		
APOCYNACEAE	R.A.Dyer	Monkey Rope	Protected (PNCO)
	Cynanchum gerrardii (Harv.)		
APOCYNACEAE	Liede	Milk-Rope	Protected (PNCO)
	Marsdenia floribunda		
APOCYNACEAE	(E.Mey.) N.E.Br.	Madagascar Jasmine	Protected (PNCO)
	Pachycarpus dealbatus		
APOCYNACEAE	E.Mey.		Protected (PNCO)
	Pachypodium succulentum		Protected (PNCO);
APOCYNACEAE	(Jacq.) Sweet	Dikvoet	Protected (NEMBA)
APOCYNACEAE	Parapodium crispum N.E.Br.		Protected (PNCO)
APOCYNACEAE	Raphionacme zeyheri Harv.		Protected (PNCO)
	Sarcostemma viminale (L.)		
APOCYNACEAE	R.Br. subsp. viminale	Caustic Bush	Protected (PNCO)
	Schizoglossum linifolium		
	Schltr. var. centrirostratum		
APOCYNACEAE	N.E.Br.		Protected (PNCO)
	Strophanthus speciosus	10	
APOCYNACEAE	(Ward & Harv.) Reber	Forest Tailflower	Protected (PNCO)
	Tylophora lycioides (E.Mey.) Decne.		Dratastad (DNCO)
APOCYNACEAE ASPHODELACEAE	Aloe arborescens Mill.	Krantz Aloe	Protected (PNCO) Protected (PNCO)
ASPHODELACEAE	Aloe pluridens Haw.		Protected (PNCO)
ASPHUDELACEAE	Aloe tenuior Haw. var.	French Aloe	Protected (PNCO)
ASPHODELACEAE	tenuior	iKhalana (Xhosa)	Protected (PNCO)
ASITIODELACEAE	Haworthia attenuata (Haw.)		EN (Red Data List);
ASPHODELACEAE	Haw. var. attenuata	Zebra Plant	Protected (PNCO)
	Haworthia bolusii Baker var.		
	blackbeardiana (Poelln.)		
ASPHODELACEAE	M.B.Bayer		Protected (PNCO)
	Haworthia cooperi Baker var.		
ASPHODELACEAE	dielsiana (Poelln.) M.B.Bayer	Cooper's Haworthia	Protected (PNCO)
	Haworthia cooperi Baker var.		
ASPHODELACEAE	pilifera (Baker) M.B.Bayer	Cooper's Haworthia	Protected (PNCO)
	Haworthia cymbiformis		
	(Haw.) Duval var.	Cathedral Window	
ASPHODELACEAE	cymbiformis	Haworthia	Protected (PNCO)
	Haworthia cymbiformis		
	(Haw.) Duval var. obtusa		
ASPHODELACEAE	(Haw.) Baker		Protected (PNCO)
ASPHODELACEAE	Kniphofia linearifolia Baker	Common Marsh Poker	Protected (PNCO)
	Crassula perfoliata L. var.	Sekelblaarplakkie	
CRASSULACEAE	perfoliata	(Afrikaans)	Protected (PNCO)
	Dioscorea sylvatica Eckl. var.		
DIOSCOREACEAE	sylvatica	Forest Elephant's Foot	VU (NEMBA)
EUPHORBIACEAE	Euphorbia bupleurifolia Jacq.		Declining (Red Data List);

Family	Species	Common name	Threat status
			Protected (PNCO); Protected (NEMBA)
	Pelargonium reniforme Curtis		
	subsp. velutinum (Eckl. &	Kidney-Leaved	
GERANIACEAE	Zeyh.) Dreyer	Pelargonium	Protected (NEMBA)
GERANIACEAE	Pelargonium sidoides DC.	Kalwerbossie	Protected (NEMBA)
IRIDACEAE	Aristea schizolaena Harv. ex Baker		Protected (PNCO)
IRIDACEAE	Gladiolus dalenii Van Geel		
IRIDACEAE	subsp. dalenii	African gladiolus	Protected (PNCO)
IRIDACEAE	Gladiolus guthriei F.Bolus	Afrikaner	Protected (PNCO)
IND/CE/IL	Gladiolus longicollis Baker	Annkaner	
IRIDACEAE	subsp. longicollis	Aandblom (Afrikaans)	Protected (PNCO)
IRIDACEAE	Gladiolus mortonius Herb.		Protected (PNCO)
	Hesperantha bachmannii		
IRIDACEAE	Baker	Aandblom (Afrikaans)	Protected (PNCO)
	Syringodea concolor (Baker)		
IRIDACEAE	M.P.de Vos		Protected (PNCO)
	Tritonia gladiolaris (Lam.)		
IRIDACEAE	Goldblatt & J.C.Manning	Chiffon Lace	Protected (PNCO)
	Tritonia laxifolia (Klatt)		
IRIDACEAE	Benth. ex Baker		Protected (PNCO)
	Aptenia cordifolia (L.f.)		
MESEMBRYANTHEMACEAE	Schwantes	Baby Sun Rose	Protected (PNCO)
	Drosanthemum hispidum (L.)		
MESEMBRYANTHEMACEAE	Schwantes	Miniature Pig Face	Protected (PNCO)
	Mestoklema tuberosum (L.)		
MESEMBRYANTHEMACEAE	N.E.Br. ex Glen	Donkey Mesemb	Protected (PNCO)
	Psilocaulon granulicaule		
MESEMBRYANTHEMACEAE	(Haw.) Schwantes	Match-Head Plant	Protected (PNCO)
	Acrolophia cochlearis (Lindl.)		
ORCHIDACEAE	Schltr. & Bolus		Protected (PNCO)
	Cyrtorchis arcuata (Lindl.)		
ORCHIDACEAE	Schltr. subsp. arcuata	Imfeyenkawu	Protected (PNCO)
ORCHIDACEAE	Eulophia streptopetala Lindl.	Amabelejongosi (Zulu)	Protected (PNCO)
ORCHIDACEAE	Habenaria arenaria Lindl.		Protected (PNCO)
	Holothrix burchellii (Lindl.)		
ORCHIDACEAE	Rchb.f.	Tryphia	Protected (PNCO)
	Mystacidium capense (L.f.)		Drate stad (DNCO)
ORCHIDACEAE	Schltr.	Iphamba (Zulu)	Protected (PNCO)
ORCHIDACEAE	Mystacidium gracile Harv.		Protected (PNCO)
ORCHIDACEAE	Polystachya ottoniana Rchb.f.	Otto's Polystachya	Protected (PNCO)
PITTOSPORACEAE	Pittosporum viridiflorum Sims	Chaosawaad	Protected (DAEE)
FILLOSFURALEAE	Anacampseros arachnoides	Cheesewood	Protected (DAFF)
PORTULACACEAE	(Haw.) Sims		Protected (PNCO)
	(11aw.) 311115		
FUNTULACACEAE	Siderovylon inermal subs		
	Sideroxylon inerme L. subsp.	White Milkwood	Protected (DAFE)
SAPOTACEAE	inerme	White Milkwood	Protected (DAFF)
		White Milkwood	Protected (DAFF) Protected (PNCO)

Ecological Impact Assessment – October 2016			
Family	Species	Common name	Threat status
	(Hook.) R.A.Dyer		Endangered (PNCO); VU

(NEMBA)

FOLL Constal & Environmental Comvision
EOH Coastal & Environmental Services

5 SITE OBSERVATIONS AND DESCRIPTIONS

While National level vegetation maps have described broad vegetation types, local conditions and microhabitats (rainfall, soil structure, rocky outcrops, etc.) can result in variations in plant composition. A site investigation was therefore conducted on the 6 July 2016 in order to confirm desktop findings, to assess the actual ecological state, current land-use, identify potential sensitive ecosystems and identify plant species located within the proposed project site. The site visit also served to inform potential impacts of the proposed project and how significantly it would impact on the surrounding ecological environment.

5.1 Vegetation types and description

Four distinct vegetation types were observed within and close to the proposed study site, namely:

- Bisho Thornveld
- Bedford Dry Grassland
- Riparian Vegetation; and
- Transformed Land

The vegetation types are described below.




Plate 5.1: Vegetation observed within the Bisho Thornveld Vegetation Type

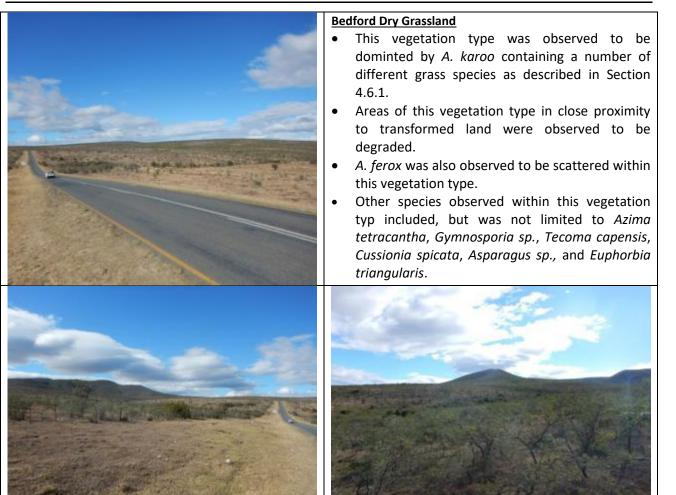


Plate 5.2: Vegetation observed within the Bedford Dry Grassland Vegetation Type



Transformed Land

- Transformed land in this instance includes all land that has been transformed by human activities.
- Transformed land within the study area was made up of vegetation that had been planted in urban areas.
- A range of alien vegetation was observed wthin this vegetation type including, but not limited to Jacaranda mimisifolia, Grevilea robusta, Pinus spp., Eucalyptus sp. and Ligustrum lucidum.
- *A. ferox* was also observed to be scattered within this vegetation type.
- Indigenous trees that were observed lining the strees of urban areas included Sersia pendulina and Erythrina caffra.



Plate 5.3: Vegetation observed within the Transformed Land Vegetation Type



Figure 5.1 below illustrates the different vegetation types observed onsite.

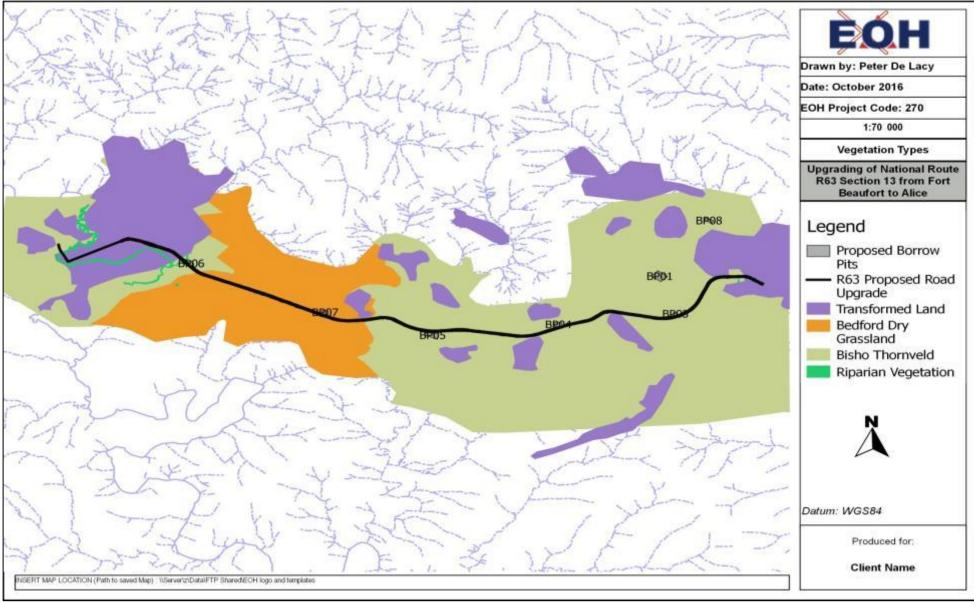


Figure 5.1: Vegetation types observed onsite.

5.2 Plant Species Observed

A number of species were identified to potentially occur within and surrounding the study area (Appendix 1). Of the species identified, 64 are listed as potential species of conservation concern (Table 4.1). These species are all either schedule 2 & 3 species on the Provincial Nature Conservation Ordinance Act 19 of 1974, species protected by NEMBA or are protected tree species under the National Forest Act, 1998 (Act No. 84 of 1998).

5.3 Alien Invasive Species

Below is a list of all alien invasive plant species identified within the study site. These plants are classified according to the Conservation of Agricultural Resources Act (Act No. 43 of 1983 or CARA) and the National Environmental Management: Biodiversity Act (Act No. 10 of 2004): Alien and Invasive Species List, 2014. The CARA alien invasive list is only referenced were an alien invasive species that does not appear on the NEMBA list appears on the CARA list.

According to NEMBA Category 1b species are those species listed as such by notice in terms of section 70(1)(a) of the Act as species which must be contained. A landowner upon whose land a Category 1b Listed Invasive Species occurs and which species is under the landowner's control must:

- Comply with the provisions of section 73(2) of the Act; and
- Contain the Listed Invasive Species in compliance with section 75(1), (2) and (3) of the Act;

If an Invasive Species Management Programme has been developed in terms of regulation 7, a landowner must control the Listed Invasive Species in accordance with such programme. A landowner contemplated in sub-regulation (2) must allow an authorised official from the Department to enter onto the land to monitor, assist with or implement the containment of the Listed Invasive Species, or compliance with the Invasive Species Management Programme contemplated in regulation 7.

For Category 2 NEMBA requires that a Permit is required if growing, breeding or in any other way propagating any specimen.

Plant name	Common name	CARA classification	NEMBA: Alien and Invasive
		status	Classification
Cassillar askests	Australian Cilvan Oale		
Grevillea robusta	Australian Silver Oak		Category 3
Jacaranda mimosifolia	Jacaranda	Invader Category 3	
Ligustrum lucidum	Chinese Privet		1b
Melia azedarach	Syringa		1b
Opuntia ficus-indica	Prickly Pear		1b
Solanum mauritianum	Bugweed		1b

Table 5.2: List of all alien invasive plant species identified.

5.4 Animal species

No amphibians, reptiles, terrestrial invertebrates, birds and nesting areas or large mammals were observed onsite. Small mammals such as rodents, ground squirrels, bats and a variety of insects, amphibians and reptiles are expected to occur on site. There might be some protected animal species associated with the river areas.

6 SITE SENSITIVITY

In terms of Appendix 6 of the EIA Regulations (2014) a specialist report must contain-

- (f) the specific identified sensitivity of the site related to the activity and its associated structures and infrastructure;
- (g) an identification of any areas to be avoided, including buffers;
- (h) a map superimposing the activity including the associated structures and infrastructure on the environmental sensitivities of the site including areas to be avoided, including buffers;

6.1 Conservation and Spatial Planning Tools

One conservation planning tool is available for the study area. This tool allows for the potential identification of any sensitive and important areas from a vegetation perspective at the early stage of a development and allow for the fine tuning of plans and infrastructure layouts.

The following tools were identified and are discussed below:

• ECBCP Critical Biodiversity Areas

These tools together with the field survey have been used to assess the sensitivity of the study area. Sensitivity of the study area as well as the surrounding environment is shown on a sensitivity map (Figure 6.1 below).

6.1.1 ECBCP Critical Biodiversity Areas

ECBCP has classified a portion of the study site as CBA 2 (Figure 4.6). ECBCP states that CBA 2 areas must be maintained in a near-natural state. The site observations showed that these areas were in fact not pristine and due to the status of the vegetation, these areas have been given a **moderate sensitivity** (Figure 6.1).

6.2 Vegetation

Due to the status of the vegetation types observed onsite (Bedford Dry Grassland and Bisho Thornveld) being "*Least Threatened*", these areas have been given **low sensitivity** (Figure 6.1).

All riparian vegetation identified onsite is classified as **high sensitivity** (Figure 6.1). The vegetation type considered transformed has been allocated **low sensitivity** (Figure 6.1).

All sensitive aquatic ecosystems have been described and discussed in the Aquatic Impact Assessment.

6.3 Sensitivity map

A sensitivity map was developed based on the allocations made in Sections 6.1 - 6.2 for the entire study area (Figure 6.1).

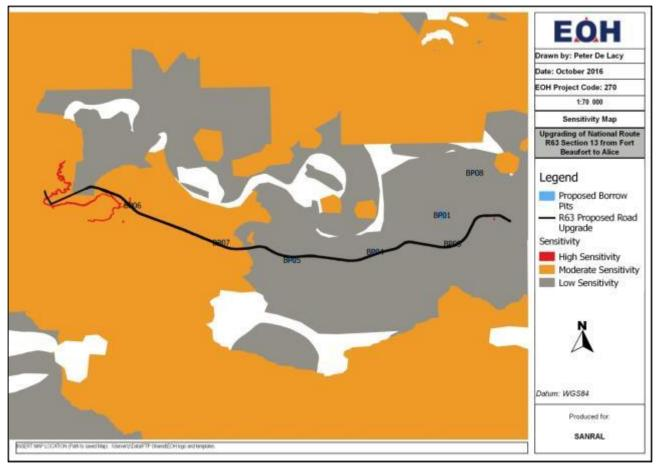


Figure 6.1. Sensitivity map of the R63 Section 13 Road Upgrade and borrow pit sites.

6.4 Issues identified

The following issues were identified during the sensitivity assessment of the proposed project.

Table 6.1. Issues identified during the sensitivity assessment of the proposed study site and the different
phases of development.

	MIND MAP: Ecological Impact for the proposed road upgrade								
THEMES	CATEGORIES	PLANNING &	CONSTRUCTION	OPERATIONAL					
	CATEGORIES	DESIGN PHASE	PHASE	PHASE					
	Legal and policy compliance	х							
	Material stockpiling		х						
	Stormwater management and erosion	х	X	x					
Ecological	Riparian vegetation		X						
Environments	Loss of natural vegetation	х	х	x					
	Loss of SCC	х	х	х					
	Invasion of alien species	х	х	x					
	Rehabilitation of disturbed areas		х						

7 MANNER IN WHICH THE ENVIRONMENT MAY BE AFFECTED

In terms of Appendix 6 of the EIA Regulations (2014) a specialist report must contain-

- (j) a description of the findings and potential implications of such findings on the impact of the proposed activity, including identified alternatives on the environment;
- (k) any mitigation measures for inclusion in the EMPr;

7.1 Impacts identified

Ecological impacts that were identified during the Planning and Design, Construction, Operational of the proposed Lambasi Feedlot are indicated in Table 7.1. These included the consideration of direct, indirect and cumulative impacts that may occur.

Categories	Applicability to each phase							
-	Planning and Design	Construction	Operation					
Legal and policy compliance	YES	N/A	N/A					
••••••	Non-compliance with the laws							
	and policies of South Africa as							
	they pertain to the ecological							
	environment.							
Material	N/A	YES	N/A					
stockpiling								
		Stockpiling of construction						
		material within 32 m of a						
		watercourse or within any						
		identified sensitive						
		environment.						
Stormwater	YES	YES	YES					
management and								
erosion	Inappropriate design of	Inappropriate routing of	Inappropriate routing of					
Discutes	stormwater structures.	stormwater.	stormwater.					
Riparian	N/A	YES	YES					
vegetation		Inappropriate removal of	Road maintenance may lead					
		riparian vegetation.	to the loss of riparian					
			vegetation.					
Loss of natural	Yes	Yes	Yes					
vegetation								
regetation	The inappropriate design of	Clearing of natural	Road maintenance may lead					
	project infrastructure.	vegetation for site camps	to the loss of natural					
		and infrastructure will lead	vegetation.					
		to the loss of natural	_					
		vegetation.						
Loss of SCC	Yes	Yes	Yes					
	The inappropriate design of	Clearing of natural	Road maintenance may lead					
	project infrastructure.	vegetation for site camps	to the loss of identified and					
		and infrastructure will lead	unidentified plan SCC.					
		to the loss of identified						
		and unidentified plant						
Invasion of alien		SCC.	VEC					
	YES	YES	YES					
species								

Table 7.1. Impacts identified during the phases of the proposed road upgrade.

Categories	Applicability to each phase								
	Planning and Design	Construction	Operation						
	Failure to plan for the removal and management of alien vegetation	Removal of existing natural vegetation resulting in invasion by alien species.	Lack of effective alien management plan resulting in invasion by alien species.						
Rehabilitation of disturbed areas	N/A	YES Poor rehabilitation throughout construction may lead to the degradation of ecosystems.	N/A						

7.2 Impact assessment

The impacts identified in Section 7.1 are assessed in terms of the criteria described in Section 2.4.7 and are summarised in the tables below (Table 7.2 - 7.5).

Table 7.2. Assessment and mitigation of impacts during all phases of the development.

ISSUE	DESCRIPTION OF IMPACT	NATURE OF IMPACT	SPATIAL SCALE (EXTENT)	TEMPORAL SCALE (DURATION)	CERTAINTY SCALE (LIKELIHOOD)	SEVERITY / BENEFICIAL SCALE	SIGNIFICANCE PRE-MITIGATION	MITIGATION MEASURES	SIGNIFICANCE POST-MITIGATION
_			(EXTENT)	<u> </u>	ANNING & DESIGN PH				
				ECOLO	GICAL IMPACT ASSESS	SMENT			
Legal and policy compliance	During the planning and design phase non-compliance with the laws and policies of South Africa as they pertain to the ecological environment could lead to damage of the ecological environment, unnecessary delays in construction activities, and potentially criminal cases, based on the severity of the non-compliance, being brought against the proponent and his/her contractors.	Direct, Cumulative	Localised	Short-term	Probable	Moderately severe	Moderate Negative	 All legal matters pertaining to permitting must be completed prior to any construction activity. In particular, all necessary Water Use Licences must be in order for construction activities within 32 metres of a watercourse and within 500 m of a wetland. The relevant permits must be obtained from the competent authority in order to remove any protected plant species. 	Low Negative
Stormwater management and erosion	During the planning and design phase the inappropriate design of stormwater structures may result in increased levels of erosion, sedimentation ad pollution of the watercourses.	Direct	Localised	Long-term	Possible	Severe	High Negative	 Appropriate stormwater structures must be designed to minimise erosion and sedimentation of watercourses. All infrastructure situated on slopes must incorporate stormwater diversion. Flood attenuation and stormwater management plans must be drawn up by a qualified engineer and approved by DEDEAT, the ECO and DWS. Stormwater design must be in line with DWS requirements. 	Moderate Negative
Loss of natural vegetation	During the planning and design phase the inappropriate design of the project infrastructure will lead to the unnecessary loss of natural vegetation.	Direct, indirect, cumulative	Localised	Permanent	Definite	Moderately severe	Low Negative	• The layout of the project infrastructure must have as minimal impact on the natural vegetation as possible.	Low Negative
Loss of SCC	During the planning and design phase the inappropriate design of the project infrastructure will lead to the unnecessary loss of SCC.	Direct	Localised	Permanent	Probable	Moderately severe	Moderate Negative	 All plant SCC must be relocated to outside the construction footprint prior to commencement of activities. The relevant permits must be obtained from the competent authority in order to remove any SCC. 	Low Negative
Invasion of alien plant species	During the planning and design phase the failure to plan for the removal and management of alien vegetation could result in the invasion of alien vegetation during the construction and operation phase.	Indirect	Project Level	Medium-term	Probable	Moderately severe	Moderate Negative	• A Rehabilitation and Alien Vegetation Management Plan must be designed to reduce the establishment and spread of undesirable alien plant species.	Low Negative
			r		CONSTRUCTION PHAS				Γ
Material stockpiling	During the construction phase stockpiling of materials within 50 m of a watercourse could result in erosion and mobilisation of the materials into the nearby watercourse, resulting in sedimentation and a decrease in water quality and aquatic habitat.	Direct, Indirect, Cumulative	Localised	Short-term	Possible	Moderately severe	Moderate Negative	 No construction material must be stored within 50 m of a watercourse. Stockpiles within 100 m of a watercourse must be monitored for erosion and mobilisation of materials towards watercourses. If this is noted by an ECO, suitable cut-off drains or berms must be placed between the stockpile area and the nearest watercourse. 	Low Negative
Stormwater management and erosion	During the construction phase the inappropriate routing of stormwater will lead to stream sedimentation and erosion of the surrounding	Direct	Localised	Short-term	Probable	Moderately severe	Moderate Negative	 Flood attenuation and stormwater management plans must be drawn up by a qualified engineer and approved by DWS. An Erosion and Sediment Management Plan 	Low Negative

21

Ecological Impact Assessment – October 2016										
ISSUE	DESCRIPTION OF IMPACT	NATURE OF IMPACT	SPATIAL SCALE (EXTENT)	TEMPORAL SCALE (DURATION)	CERTAINTY SCALE (LIKELIHOOD)	SEVERITY / BENEFICIAL SCALE	SIGNIFICANCE PRE-MITIGATION	MITIGATION MEASURES	SIGNIFICANCE POST-MITIGATION	
	environment.							must be developed to minimise the ingress of sediment-laden stormwater into rivers/wetlands and minimise erosion of the surrounding environment.		
Riparian vegetation	During the construction phase the inappropriate removal of sensitive riparian vegetation will adversely affect identified sensitive environments.	Direct	Study site	Medium-term	Possible	Moderately severe	Moderate Negative	 Removal of riparian vegetation must take place under the supervision of the ECO. A rehabilitation and Alien Vegetation Management Plan must be developed and implemented during construction. Vehicles and machinery must not encroach into sensitive areas outside the proposed road upgrade footprint. 	Low Negative	
Loss of natural vegetation	During the construction phase the clearing of natural vegetation for construction will lead to the loss of natural vegetation.	Direct, Indirect, Cumulative	Localised	Medium-term	Possible	Moderately severe	Moderate Negative	 The construction footprint must be surveyed and demarcated prior to construction commencing to ensure that there is no unnecessary loss of natural vegetation outside the approved road upgrade footprint. Where vegetation has been cleared, site rehabilitation in terms of soil stablisation and revegetation must be undertaken. 	Low Negative	
Loss of SCC	During the construction phase the clearing of natural vegetation may lead to the destruction of habitats and the loss of identified and unidentified plant SCC.	Direct, Indirect, Cumulative	Study Site	Medium-term	Probably	Moderately severe	Moderate Negative	 All areas that will be impacted must be surveyed by a suitably qualified botanist/ecologist prior to topsoil removal in order to locate and rescue any SCC within the area and relocate them. No SCC must be removed from site. All SCC must be relocated immediately outside of the construction and operational footprint. Search and rescue must be undertaken by a professional and qualified botanist. The contractor's staff must not poach or trap wild animals. The contractor's staff must not harvest any natural vegetation. 	Low Negative	
Invasion of alien plant species	During the construction phase the removal of natural vegetation (including riparian vegetation) creates 'open' habitats that will favour the establishment of undesirable alien plant species in areas that are typically very difficult to eradicate and may pose a threat to neighbouring natural ecosystems.	Indirect	Study Site	Long-term	Probable	Moderately severe	Moderate Negative	 An Alien Management Plan must be developed and implemented during the construction phase to reduce the establishment and spread of undesirable alien plant species. Alien plants must be removed from the site through appropriate methods such as hand pulling, application of chemicals, cutting, etc. 	Low Negative	
Rehabilitation of disturbed areas	During the construction phase poor continuous rehabilitation of disturbed areas may lead to the permanent degradation of ecosystems as well as allow alien vegetation species to expand.	Direct, Indirect, Cumulative	Localised	Long-term	Probable OPERATIONAL PHASE	Moderately severe	Moderate Negative	 All temporarily impacted areas must be rehabilitated back to their original condition. Only topsoil from the immediate area must be used for rehabilitation. All temporarily impacted areas must be restored as per the Rehabilitation Management Plan. 	Low Negative	
Stormwater	During the operational phase the	Direct	Study Site	Long-term	Probable	Severe	High Negative	Flood attenuation and stormwater	Low Negative	
Management	inappropriate routing of stormwater will lead to stream sedimentation.	Direct	Stady Site		TOMANIC	Jevere	IIBII NEBalive	 Flood attenuation and stormwater management plans drawn up by a qualified engineer and approved by DEDEAT and DWS must be monitored to ensure rivers and wetlands do not have changes in sediment 	Low Negative	

				Ecological I	mpact Assessment – C	ctober 2016			
ISSUE	DESCRIPTION OF IMPACT	NATURE OF IMPACT	SPATIAL SCALE (EXTENT)	TEMPORAL SCALE (DURATION)	CERTAINTY SCALE (LIKELIHOOD)	SEVERITY / BENEFICIAL SCALE	SIGNIFICANCE PRE-MITIGATION	MITIGATION MEASURES	SIGNIFICANCE POST-MITIGATION
								 levels caused by the ingress of sediment- laden stormwater. An Erosion and Sediment Management Plan must be must be monitored to ensure rivers and wetlands do not have changes in sediment levels caused by the ingress of sediment-laden stormwater. 	
Loss of natural vegetation	During the operational phase the clearance of vegetation for maintenance purposes may lead to the unnecessary loss of natural vegetation.	Direct	Study Site	Long-term	Possible	Moderately Severe	Moderate Negative	 All road maintenance activities must be limited to the road reserve. No activities must occur outside the road reserve without prior approval. 	Low Negative
Loss of SCC	During the operational phase the clearance of vegetation for maintenance purposes may lead to the unnecessary loss of identified and unidentified plant SCC.	Direct	Study Site	Long-term	Possible	Moderately Severe	Moderate Negative	 All road maintenance activities must be limited to the road reserve. No activities must occur outside the road reserve without prior approval. The relevant permits must be obtained from the competent authority in order to remove any SCC should this be required. 	Low Negative
Invasion of Alien Species	During the operational phase the lack of an effective alien vegetation management plan may lead to the large scale alien plant invasion.	Direct, Indirect, Cumulative	Study Site	Long-Term	Possible	Moderately Severe	Moderate Negative	 An Alien Vegetation Management Plan must be implemented during the operational phase to reduce the establishment and spread of undesirable alien plant species. Alien plants must be removed through appropriate methods such as hand pulling, application of chemicals, cutting, etc. as in accordance to the NEMBA: Alien Invasive Species Regulations. 	Low Negative

8 IMPACT STATEMENT, CONCLUSION AND RECOMMENDATIONS

In terms of Appendix 6 of the EIA Regulations (2014) a specialist report must contain-

(I) any conditions for inclusion in the environmental authorisation;

(m) any monitoring requirements for inclusion in the EMPr or environmental authorisation;

(n) a reasoned opinion-

(i) as to whether the proposed activity or portions thereof should be authorised; and

 (ii) if the opinion is that the proposed activity or portions thereof should be authorised, any avoidance, management and mitigation measures that should be included in the EMPr, and where applicable, the closure plan;

8.1 Conclusions

The following table summarises the change in impacts from pre- to post- mitigation for the proposed road upgrade.

	PRE-MITIGATION					POST-MIT	IGATION	
	LOW	MODERATE	HIGH	UN- KNOWN	LOW	MODERATE	HIGH	UN- KNOWN
Planning and Design	0	4	1	0	4	1	0	0
Construction	0	7	0	0	7	0	0	0
Operational	0	4	0	0	4	0	0	0
TOTAL	0	15	1	0	15	1	0	0

Table 8.1. Assessment of pre- and post-mitigation impact significance.

8.2 Current status

The vegetation on the study site is mostly intact but not pristine around urban areas. Some SCC were observed onsite and will require permits before they can be removed.

8.3 Recommendations

All riparian vegetation is classified as "*high sensitivity*" (coloured red in Figure 6.1) due to their association with waterbodies (drainage systems & wetlands) and their ecological importance to these waterbodies.

Areas identified as CBA 2 by ECBCP have been given the *"moderate sensitivity"* classification. Other areas have been given *"low sensitivity"* due to the status of the vegetation types observed onsite. These areas may have both plant and animal SCC present. The relevant permits must be applied for as a precaution.

All the mitigation measures provided below are to be implemented in the Planning and Design, Construction and Operational Phases for the proposed road ugrade.

8.3.1 Planning and Design Phase

The following conditions associated with Planning and Design Phase must be implemented:

Legal and Policy Compliance

• All legal matters pertaining to permitting must be completed prior to any construction activity.

- In particular, all necessary Water Use Licences must be in order for construction activities within 32 metres of a watercourse and within 500 m of a wetland.
- The relevant permits must be obtained from the competent authority in order to remove any protected plant species.

Stormwater management

- Appropriate stormwater structures must be designed to minimise erosion and sedimentation of watercourses.
- All infrastructure situated on slopes must incorporate stormwater diversion.
- Flood attenuation and stormwater management plans must be drawn up by a qualified engineer and approved by DEDEAT, the ECO and DWS.
- Stormwater design must be in line with DWS requirements.

Loss of natural sourveld

• The layout of the project infrastructure must have as minimal impact on natural vegetation as possible.

Loss of SCC

- All plant SCC must be relocated to outside the construction footprint prior to commencement of activities.
- The relevant permits must be obtained from the competent authority in order to remove any SCC.

Invasion of alien plant species

• A Rehabilitation and Alien Vegetation Management Plan must be designed to reduce the establishment and spread of undesirable alien plant species.

8.3.2 Construction Phase

The following conditions associated with Construction Phase must be implemented:

Material stockpiling

- No construction material must be stored within 50 m of a watercourse.
- Stockpiles within 100 m of a watercourse must be monitored for erosion and mobilisation of materials towards watercourses. If this is noted by an ECO, suitable cut-off drains or berms must be placed between the stockpile area and the nearest watercourse.

Stormwater management

- Flood attenuation and stormwater management plans must be drawn up by a qualified engineer and approved by DWS.
- An Erosion and Sediment Management Plan must be developed to minimise the ingress of sedimentladen stormwater into rivers/wetlands and minimise erosion of the surrounding environment.

Riparian vegetation

- Removal of riparian vegetation must take place under the supervision of the ECO.
- A rehabilitation and Alien Vegetation Management Plan must be developed and implemented during construction.
- Vehicles and machinery must not encroach into sensitive areas outside the proposed feedlot footprint.

Loss of natural vegetation

- The construction footprint must be surveyed and demarcated prior to construction commencing to ensure that there is no unnecessary loss of natural vegetation outside the approved road upgrade footprint.
- Where vegetation has been cleared, site rehabilitation in terms of soil stablisation and revegetation must be undertaken.

Loss of SCC

- All areas that will be impacted must be surveyed prior to topsoil removal in order to locate and rescue any SCC within the area and relocate them.
- No SCC must be removed from site. All SCC must be relocated immediately outside the construction and operational footprint.
- Search and rescue must be undertaken by a professional and qualified botanist.
- The contractor's staff must not poach or trap wild animals.
- The contractor's staff must not harvest any natural vegetation.

Invasion of alien plant species

- An Alien Management Plan must be developed and implemented during the construction phase to reduce the establishment and spread of undesirable alien plant species.
- Alien plants must be removed from the site through appropriate methods such as hand pulling, application of chemicals, cutting, etc.

Rehabilitation of disturbed areas

- All impacted areas must be rehabilitated back to Pondoland-Ugu Sandstone Sourveld.
- Only topsoil from the immediate area must be used for rehabilitation.
- All impacted areas must be restored as per the Rehabilitation Management Plan.

8.3.3 Operational Phase

The following conditions associated with the Operational Phase must be implemented:

Stormwater management

- Flood attenuation and stormwater management plans drawn up by a qualified engineer and approved by DEDEAT and DWS must be monitored to ensure rivers and wetlands do not have changes in sediment levels caused by the ingress of sediment-laden stormwater.
- An Erosion and Sediment Management Plan must be must be monitored to ensure rivers and wetlands do not have changes in sediment levels caused by the ingress of sediment-laden stormwater.

Loss of natural vegetation

- All road maintenance activities must be limited to the road reserve.
- No activities must occur outside the road reserve without prior approval.

Loss of SCC

- All road maintenance activities must be limited to the road reserve.
- No activities must occur outside the road reserve without prior approval.
- The relevant permits must be obtained from the competent authority in order to remove any SCC should this be required.

Invasion of alien plant species

- An Alien Plant Management Plan must be implemented during the operational phase to reduce the establishment and spread of undesirable alien plant species.
- Alien plants must be removed through appropriate methods such as hand pulling, application of chemicals, cutting, etc. as in accordance to the NEMBA: Alien Invasive Species Regulations.

8.4 Proposed management plans to be developed and implemented as part of the final EMPr

In summary, the following plans need to be developed as part of the final EMPr and Project monitoring, incorporating all the issues, conclusions and recommendations of this report:

- Erosion and Sediment Management Plan
- Rehabilitation and Alien Vegetation Management Plan

8.5 Environmental Statement and Opinion of the Specialist

The ecological impacts of all aspects for the proposed road upgrade were assessed and considered to be ecologically acceptable, provided that the mitigation measures provided in this report are implemented. All impacts are rated as **MODERATE to HIGH pre-mitigation** (Table 8.1), therefore implementation of recommended mitigation measures coupled with comprehensive rehabilitation and monitoring in terms of re-vegetation and restoration is an important element of the mitigation strategy. Implementing the recommended mitigations measures will **reduce impacts to LOW**.

9 **REFERENCES**

ALEXANDER, G. and MARAIS, J. 2010. A Guide to Reptiles of Southern Africa. Struik Nature, Cape Town.

BRANCH, W.R. 1998. Field Guide to Snakes and Other Reptiles of Southern Africa. Fully revised and updated to include 83 new species. Struik, Cape Town.

COWLING, R.M. AND HILTON-TAYLOR C. (1994). Patterns of plant diversity and endemism in southern Africa: an overview. Strelitzia 1: 31-52.

GAUCH, H.G. 1982. Multivariate Analysis in Community Ecology. Cambridge University Press.

GOOD, R. 1974. The Geography of Flowering Plants 4th edn. Longmans, London.

IUCN. 2012. Red List of Threatened Species. IUCN Species Survival Commission, Cambridge Available: http://www.iucnredlist.org/ (Accessed 03/08/2012).

MUCINA, L. & RUTHERFORD, M.C. (eds). 2006. The vegetation of South Africa, Lesotho and Swaziland. Strelitzia 19. South African National Biodiversity Institute, Pretoria.

MUCINA, I.; HOARE, D.B.; LOTTER, M.C.; DU PREEZ, P.J.; RUTHERFORD, M.C.; SCOTT-SHAW, C.R.; BREDENKAMP, G.J.; POWRIE, L.W.; SCOTT, L.; CAMP, K.G.T.; CILLIERS, S.S.; BEZUIDENHOUT, H. MOSTERT, T.H.; SIEBERT, S.J.; WINTER, J.D.; BURROWS, J.E.; DOBSON, L.; WARD, R.A.; STALMANS, M.; OLIVER, E.G.H.; SIEBERT, F.; KOBISI, K AND KOSE, L. 2006. Grassland Biome. IN The Vegetation of South Africa, Lesotho and Swaziland. Strelitzia 19. South African National Biodiversity Institute, Pretoria.

MUCINA, L.; SCOTT-SHAW, C.R.; RUTHERFORD, M.C.; CAMP, K.G.T.; MATTHEWS, W.S.; POWRIE, L.W. AND HOARE, D.B. 2006. Indian Coastal Belt IN The Vegetation of South Africa, Lesotho and Swaziland. Strelitzia 19. South African National Biodiversity Institute, Pretoria.

MYERS, N. 1988. Threatened biotas: 'hot spots' in tropical forests. Environmentalist 8: 187-208.

MYERS, N. 1990. The biodiversity challenge: expanded hot-spot analysis. Environmentalist 10: 243-256.

PIERCE, S. M. and MADER, A. D. 2006. The STEP Handbook. Integrating the natural environment into land use decisions at the municipal level: towards sustainable development. Centre for African Conservation Ecology (ACE). Report Number 47 (Second Edition). Nelson Mandela Metropolitan University, South Africa.

STUART, C and STUART, T. 2007. Field Guide to Mammals of southern Africa. Struik Nature, Cape Town.

RUTHERFORD, M.C.; MUCINA, L.; LOTTER, M.C.; BREDENKAMP, J; SMIT, J.H.L; SCOTT-SHAW, C.R.; HOARE, D.B.; GOODMAN, P.S.; BEZUIDENHOUT, H.; SCOTT, L.; ELLIS, F.; POWRIES, L.W.; SIEBERT, F.; MOSTERT, T.H.; HENNING, B.J.; VENTER, C.E.; CAMP, K.G.T.; SIEBERT, S.J.; MATTHEWS, S.; BURROWS, J.E.; DOBSON, L.; VAN ROOYEN, N.; SCHMIDT, E.; WINTER, J.D.; DU PREEZ, P.; WARD, R.A; WILLIAMSON, S. AND HURTER, J.H. 2006. Savanna Biome IN The Vegetation of South Africa, Lesotho and Swaziland. Strelitzia 19. South African National Biodiversity Institute, Pretoria.

MUCINA, L AND GELDENHUYS, C. 2006. Afrotemperate, Subtropical and Azonal Forests IN The Vegetation of South Africa, Lesotho and Swaziland. Strelitzia 19. South African National Biodiversity Institute, Pretoria.

TOLLEY, K. 2010. Bradypodion caffer. The IUCN Red List of Threatened Species. Version 2014.3. www.iucnredlist.org>. Downloaded on 12 February 2015.

VAN WYK, A.E. and SMITH, G. 2001. Regions of floristic endemism in southern Africa. Umdaus Press, Pretoria. 199pp.

WHITE, F. 1983. The vegetation of Africa: a description memoir to accompany the Unesco?AETFAT/UNSO vegetation map of Africa. Natural Resources Research. Unesco. Paris.

APPENDIX A

Family	Species	Threat status	Lifecycle	Growth forms
	Asystasia gangetica (L.) T.Anderson subsp. micrantha (Nees)			
ACANTHACEAE	Ensermu	LC	Perennial	Herb
ACANTHACEAE	Asystasia varia N.E.Br.	LC	Perennial	Herb
ACANTHACEAE	Chaetacanthus burchellii Nees	LC	Perennial	Dwarf shrub, herb
ACANTHACEAE	Chaetacanthus setiger (Pers.) Lindl.	LC	Perennial	Dwarf shrub, herb, shrub
ACANTHACEAE	Crabbea nana Nees	LC	Perennial	Dwarf shrub, herb
ACANTHACEAE	Hypoestes forskaolii (Vahl) R.Br.	LC	Perennial	Herb
ACANTIACLAL			rerennar	Dwarf shrub, herb,
ACANTHACEAE	Isoglossa grantii C.B.Clarke	LC	Perennial	shrub
ACANTHACEAE	Isoglossa ovata (Nees) Lindau	LC	Perennial	Herb
ACANTHACEAE	Justicia campylostemon (Nees) T.Anderson	LC	Perennial	Herb, shrub
ACANTHACEAE	Mackaya bella Harv.	LC	Perennial	Shrub, tree
ACANTHACEAE	Ruellia cordata Thunb.	LC	Perennial	Dwarf shrub, herb
ACANTHACEAE	Thunbergia atriplicifolia E.Mey. ex Nees	LC	Perennial	Dwarf shrub, herb
ACANTHACEAE	Thunbergia capensis Retz.	LC	Perennial	Herb, scrambler
ACANTHACEAE	Thunbergia purpurata Harv. ex C.B.Clarke	LC	Perennial	Climber, herb
AGAPANTHACEAE	Agapanthus campanulatus F.M.Leight. subsp. patens (F.M.Leight.) F.M.Leight.	LC	Perennial	Herb
AGAPANTHACEAE	Agapanthus praecox Willd. subsp. orientalis (F.M.Leight.) F.M.Leight.	LC	Perennial	Herb
AMARANTHACEAE	Pupalia lappacea (L.) A.Juss. var. lappacea	LC	Annual	Herb
AMARYLLIDACEAE	Clivia gardenii Hook.	VU; PNCO (Protected); NEMBA (Vulnerable)	Perennial	Geophyte
AMARYLLIDACEAE	Clivia robusta B.G.Murray, Ran, De Lange, Hammett, Truter & Swanevelder	VU; PNCO (Protected); NEMBA (Vulnerable)	Perennial	Geophyte
AMARYLLIDACEAE	Cyrtanthus brachyscyphus Baker	LC; PNCO (Protected)	Perennial	Geophyte
AMARYLLIDACEAE	Cyrtanthus breviflorus Harv.	LC; PNCO (Protected)	Perennial	Geophyte
AMARYLLIDACEAE	Haemanthus albiflos Jacq.	LC; PNCO (Protected)	Perennial	Geophyte, succulent

Family	Species	Threat status	Lifecycle	Growth forms
AMARYLLIDACEAE	Scadoxus membranaceus (Baker) Friis & Nordal	LC; PNCO (Protected)	Perennial	Geophyte
ANACARDIACEAE	Loxostylis alata A.Spreng. ex Rchb.	Declining	Perennial	Shrub, tree
ANACARDIACEAE	Searsia carnosula (Schönland) Moffett	LC	Perennial	Dwarf shrub, shrub
ANACARDIACEAE	Searsia dentata (Thunb.) F.A.Barkley	LC	Perennial	Shrub, tree
ANACARDIACEAE	Searsia natalensis (Bernh. ex C.Krauss) F.A.Barkley	LC	Perennial	Shrub, tree
ANACARDIACEAE	Searsia nebulosa (Schönland) Moffett forma nebulosa	Not Evaluated	Perennial	Shrub, tree
ANNONACEAE	Monanthotaxis caffra (Sond.) Verdc.	LC	Perennial	Climber, shrub, tree
ANOMODONTACEAE	Anomodon pseudotristis (Müll.Hal.) Kindb.		Perennial	Bryophyte
ANTHERICACEAE	Chlorophytum angulicaule (Baker) Kativu	LC	Perennial	Herb
ANTHERICACEAE	Chlorophytum cooperi (Baker) Nordal	LC	Perennial	Herb
APIACEAE	Afrosciadium natalense (Sond.) P.J.D.Winter	LC	Perennial	Herb
APIACEAE	Alepidea natalensis J.M.Wood & M.S.Evans	LC	Perennial	Herb
APIACEAE	Alepidea peduncularis A.Rich.	DDT	Perennial	Herb
APIACEAE	Apium prostratum Vent.	Not Evaluated	Perennial	Herb
APIACEAE	Centella asiatica (L.) Urb.	LC	Perennial	Climber, herb
APIACEAE	Centella glabrata L. var. natalensis Adamson	LC	Perennial	Herb
APIACEAE	Centella virgata (L.f.) Drude var. congesta Adamson	LC	Perennial	Herb, suffrutex
APIACEAE	Pimpinella caffra (Eckl. & Zeyh.) D.Dietr.	LC	Perennial	Herb
APOCYNACEAE	Asclepias albens (E.Mey.) Schltr.	LC	Perennial	Herb
APOCYNACEAE	Asclepias hastata (E.Mey.) Schltr.	LC	Perennial	Herb
APOCYNACEAE	Asclepias praemorsa Schltr.	LC	Perennial	Herb
APOCYNACEAE	Aspidoglossum carinatum (Schltr.) Kupicha	LC	Perennial	Herb, succulent
APOCYNACEAE	Brachystelma australe R.A.Dyer	LC	Perennial	Geophyte, succulent
APOCYNACEAE	Carissa bispinosa (L.) Desf. ex Brenan	LC	Perennial	Shrub
APOCYNACEAE	Carissa macrocarpa (Eckl.) A.DC.	LC	Perennial	Shrub
APOCYNACEAE	Ceropegia linearis E.Mey. subsp. linearis	LC	Perennial	Climber, succulent
APOCYNACEAE	Pachycarpus asperifolius Meisn.	LC; PNCO (Protected)	Perennial	Herb, succulent
APOCYNACEAE	Pachycarpus grandiflorus (L.f.) E.Mey. subsp. grandiflorus	LC; PNCO (Protected)	Perennial	Herb, succulent

EOH Coastal & Environmental Services

Family	Species	Threat status	Lifecycle	Growth forms
				Geophyte, herb,
APOCYNACEAE	Raphionacme galpinii Schltr.	LC; PNCO (Protected)	Perennial	succulent
				Geophyte, herb,
APOCYNACEAE	Raphionacme hirsuta (E.Mey.) R.A.Dyer	LC; PNCO (Protected)	Perennial	succulent
APOCYNACEAE	Rauvolfia caffra Sond.	LC; PNCO (Protected)	Perennial	Tree
APOCYNACEAE	Schizoglossum atropurpureum E.Mey. subsp. virens (E.Mey.) Kupicha	LC; PNCO (Protected)	Perennial	Herb, succulent
APOCYNACEAE	Secamone alpini Schult.	LC; PNCO (Protected)	Perennial	Climber
APOCYNACEAE	Sisyranthus barbatus (Turcz.) N.E.Br.	LC; PNCO (Protected)	Perennial	Herb
APOCYNACEAE	Sisyranthus imberbis Harv.	LC; PNCO (Protected)	Perennial	Herb
APOCYNACEAE	Sisyranthus virgatus E.Mey.	LC; PNCO (Protected)	Perennial	Herb
APOCYNACEAE	Xysmalobium involucratum (E.Mey.) Decne.	LC; PNCO (Protected)	Perennial	Herb, succulent
				Epihydate, geophyte, herb, hydrophyte,
APONOGETONACEAE	Aponogeton natalensis Oliv.	LC	Perennial	hyperhydate
		Declining; PNCO		
AQUIFOLIACEAE	Ilex mitis (L.) Radlk. var. mitis	(Protected)	Perennial	Shrub, tree
ARACEAE	Zantedeschia aethiopica (L.) Spreng.	LC	Perennial	Geophyte, herb
ARALIACEAE	Cussonia nicholsonii Strey	LC	Perennial	Shrub, succulent, tree
ARALIACEAE	Cussonia sphaerocephala Strey	LC	Perennial	Succulent, tree
ARALIACEAE	Cussonia spicata Thunb.	LC	Perennial	Succulent, tree
ARALIACEAE	Hydrocotyle bonariensis Lam.	LC	Perennial	Herb, hydrophyte
ARALIACEAE	Schefflera umbellifera (Sond.) Baill.	LC	Perennial	Tree
ARCHIDIACEAE	Archidium ohioense Schimp. ex Müll.Hal.		Perennial	Bryophyte
ARECACEAE	Jubaeopsis caffra Becc.	EN	Perennial	Tree
ASPARAGACEAE	Asparagus densiflorus (Kunth) Jessop	LC	Perennial	Dwarf shrub
ASPARAGACEAE	Asparagus Iaricinus Burch.	LC	Perennial	Shrub
ASPHODELACEAE	Aloe linearifolia A.Berger	NT	Perennial	Herb, succulent
ASPHODELACEAE	Bulbine latifolia (L.f.) Schult. & J.H.Schult. var. latifolia	LC	Perennial	Geophyte, herb, succulent

Family	Species	Threat status	Lifecycle	Growth forms
ASPHODELACEAE	Gasteria croucheri (Hook.f.) Baker subsp. croucheri	VU; NEMBA (Vulnerable)	Perennial	Herb, succulent
ASPHODELACEAE	Kniphofia coddiana Cufod.	NT	Perennial	Herb
ASPHODELACEAE	Kniphofia drepanophylla Baker	VU	Perennial	Herb
ASPHODELACEAE	Kniphofia laxiflora Kunth	LC	Perennial	Herb
ASPHODELACEAE	Kniphofia parviflora Kunth	LC	Perennial	Herb
ASPHODELACEAE	Kniphofia rooperi (T.Moore) Lem.	LC	Perennial	Herb
ASPLENIACEAE	Asplenium splendens Kunze subsp. splendens	LC	Perennial	Epiphyte, geophyte, herb, lithophyte
ASTERACEAE	Ageratum houstonianum Mill.	Not Evaluated	Annual	Herb
ASTERACEAE	Ambrosia artemisiifolia L.	Not Evaluated	Annual	Herb
ASTERACEAE	Arctotheca populifolia (P.J.Bergius) Norl.	LC	Perennial	Herb, succulent
ASTERACEAE	Arctotis arctotoides (L.f.) O.Hoffm.	LC	Perennial	Herb
ASTERACEAE	Aspilia natalensis (Sond.) Wild	LC	Perennial	Herb
ASTERACEAE	Aster bakerianus Burtt Davy ex C.A.Sm.	LC	Perennial	Herb
ASTERACEAE	Aster harveyanus Kuntze	LC	Perennial	Herb
ASTERACEAE	Aster squamatus (Spreng.) Hieron.	Not Evaluated	Annual	Herb
ASTERACEAE	Athrixia phylicoides DC.	LC	Perennial	Shrub
ASTERACEAE	Berkheya insignis (Harv.) Thell.	LC	Perennial	Herb
ASTERACEAE	Berkheya multijuga (DC.) Roessler	LC	Perennial	Herb
ASTERACEAE	Berkheya rhapontica (DC.) Hutch. & Burtt Davy subsp. aristosa (DC.) Roessler var. aristosa	LC	Perennial	Herb
ASTERACEAE	Berkheya speciosa (DC.) O.Hoffm. subsp. speciosa	LC	Perennial	Herb
ASTERACEAE	Berkheya umbellata DC.	LC	Perennial	Herb
ASTERACEAE	Brachylaena uniflora Harv.	LC	Perennial	Tree
ASTERACEAE	Callilepis laureola DC.	LC	Perennial	Herb
ASTERACEAE	Chromolaena odorata (L.) R.M.King & H.Rob.	Not Evaluated	Perennial	Shrub
ASTERACEAE	Chrysanthemoides monilifera (L.) Norl. subsp. rotundata (DC.) Norl.	LC	Perennial	Shrub, succulent
ASTERACEAE	Chrysocoma ciliata L.	LC	Perennial	Shrub
ASTERACEAE	Conyza scabrida DC.	LC	Perennial	Shrub

Family	Species	Threat status	Lifecycle	Growth forms
ASTERACEAE	Dimorphotheca caulescens Harv.	LC	Perennial	Herb
				Herb, succulent,
ASTERACEAE	Dimorphotheca fruticosa (L.) Less.	LC	Perennial	suffrutex
ASTERACEAE	Euryops brachypodus (DC.) B.Nord.	LC	Perennial	Shrub
ASTERACEAE	Euryops brevipapposus M.D.Hend.	LC	Perennial	Shrub
ASTERACEAE	Euryops leiocarpus (DC.) B.Nord.	LC	Perennial	Dwarf shrub
ASTERACEAE	Felicia aethiopica (Burm.f.) Bolus & Wolley-Dod ex Adamson & T.M.Salter subsp. ecklonis (Less.) Grau	LC	Perennial	Shrub
ASTERACEAE	Felicia filifolia (Vent.) Burtt Davy subsp. filifolia	LC	Perennial	Shrub
ASTERACEAE	Gazania linearis (Thunb.) Druce var. linearis	LC	Perennial	Herb
ASTERACEAE	Gazania rigens (L.) Gaertn. var. uniflora (L.f.) Roessler	LC	Perennial	Herb
ASTERACEAE	Gerbera piloselloides (L.) Cass.	LC	Perennial	Herb
ASTERACEAE	Helichrysum acutatum DC.	LC	Perennial	Herb
ASTERACEAE	Helichrysum adenocarpum DC. subsp. adenocarpum	LC	Perennial	Herb
ASTERACEAE	Helichrysum appendiculatum (L.f.) Less.	LC	Perennial	Herb
ASTERACEAE	Helichrysum aureum (Houtt.) Merr. var. monocephalum (DC.) Hilliard	LC	Perennial	Herb
ASTERACEAE	Helichrysum auriceps Hilliard	LC	Perennial	Herb
ASTERACEAE	Helichrysum cymosum (L.) D.Don subsp. cymosum	LC	Perennial	Herb, shrub
ASTERACEAE	Helichrysum decorum DC.	LC	Biennial	Herb
ASTERACEAE	Helichrysum ecklonis Sond.	LC	Perennial	Herb
ASTERACEAE	Helichrysum felinum Less.	LC	Perennial	Herb
ASTERACEAE	Helichrysum foetidum (L.) Moench var. foetidum	Not Evaluated	Biennial	Herb
ASTERACEAE	Helichrysum griseum Sond.	LC	Perennial	Herb
ASTERACEAE	Helichrysum herbaceum (Andrews) Sweet	LC	Perennial	Herb
ASTERACEAE	Helichrysum krebsianum Less.	LC	Perennial	Herb
ASTERACEAE	Helichrysum lepidissimum S.Moore	LC	Perennial	Herb, shrub
ASTERACEAE	Helichrysum miconiifolium DC.	LC	Perennial	Herb
ASTERACEAE	Helichrysum mixtum (Kuntze) Moeser var. mixtum	LC	Perennial	Herb
ASTERACEAE	Helichrysum nudifolium (L.) Less. var. nudifolium	LC	Perennial	Herb

Family	Species	Threat status	Lifecycle	Growth forms
ASTERACEAE	Helichrysum nudifolium (L.) Less. var. oxyphyllum (DC.) Beentje	LC	Perennial	Herb
ASTERACEAE	Helichrysum nudifolium (L.) Less. var. pilosellum (L.f.) Beentje	LC	Perennial	Herb
ASTERACEAE	Helichrysum odoratissimum (L.) Sweet var. odoratissimum	Not Evaluated	Perennial	Herb, shrub
ASTERACEAE	Helichrysum pallidum DC.	LC	Perennial	Herb
ASTERACEAE	Helichrysum panduratum O.Hoffm. var. panduratum	LC	Perennial	Herb, shrub
ASTERACEAE	Helichrysum pannosum DC.	EN	Perennial	Herb
ASTERACEAE	Helichrysum populifolium DC.	LC	Perennial	Shrub
ASTERACEAE	Helichrysum spiralepis Hilliard & B.L.Burtt	LC	Perennial	Herb
ASTERACEAE	Hilliardiella hirsuta (DC.) H.Rob.	LC	Perennial	Herb
ASTERACEAE	Hilliardiella nudicaulis (DC.) H.Rob.	LC	Perennial	Geophyte, herb
ASTERACEAE	Inulanthera dregeana (DC.) Källersjö	LC	Perennial	Shrub
ASTERACEAE	Inulanthera leucoclada (DC.) Källersjö	LC	Perennial	Shrub
ASTERACEAE	Lopholaena dregeana DC.	LC	Perennial	Herb, succulent
ASTERACEAE	Osteospermum grandidentatum DC.	LC	Perennial	Herb
	Osteospermum imbricatum L. subsp. nervatum (DC.) Norl. var.			
ASTERACEAE	nervatum	LC	Perennial	Shrub, suffrutex
ASTERACEAE	Othonna natalensis Sch.Bip.	LC	Perennial	Herb, succulent
ASTERACEAE	Plecostachys serpyllifolia (P.J.Bergius) Hilliard & B.L.Burtt	LC	Perennial	Dwarf shrub
ASTERACEAE	Relhania pungens L'Hér. subsp. angustifolia (DC.) K.Bremer	LC	Perennial	Dwarf shrub
ASTERACEAE	Schistostephium heptalobum (DC.) Oliv. & Hiern	LC	Perennial	Shrub
ASTERACEAE	Senecio albanensis DC. var. doroniciflorus (DC.) Harv.	LC	Perennial	Herb
ASTERACEAE	Senecio bupleuroides DC.	LC	Perennial	Herb
ASTERACEAE	Senecio caudatus DC.	LC	Perennial	Herb
ASTERACEAE	Senecio decurrens DC.	LC	Biennial	Herb
ASTERACEAE	Senecio discodregeanus Hilliard & B.L.Burtt	LC	Perennial	Herb
ASTERACEAE	Senecio erubescens Aiton var. erubescens	LC	Perennial	Herb
ASTERACEAE	Senecio macrocephalus DC.	LC	Perennial	Herb
ASTERACEAE	Senecio macroglossoides Hilliard	LC	Perennial	Climber, herb, succulent
ASTERACEAE	Senecio oxyriifolius DC. subsp. oxyriifolius	LC	Perennial	Herb, succulent

Family	Species	Threat status	Lifecycle	Growth forms
ASTERACEAE	Senecio polyanthemoides Sch.Bip.	LC	Annual	Herb
ASTERACEAE	Senecio speciosus Willd.	LC	Perennial	Herb
ASTERACEAE	Senecio variabilis Sch.Bip.	LC	Perennial	Herb
ASTERACEAE	Seriphium plumosum L.	Not Evaluated	Perennial	Shrub
ASTERACEAE	Tolpis capensis (L.) Sch.Bip.	LC	Perennial	Herb
ASTERACEAE	Ursinia montana DC. subsp. montana	LC	Perennial	Herb
ASTERACEAE	Ursinia tenuiloba DC.	LC	Annual	Herb
BARTRAMIACEAE	Philonotis dregeana (Müll.Hal.) A.Jaeger		Perennial	Bryophyte
BARTRAMIACEAE	Philonotis hastata (Duby) Wijk & Margad.		Perennial	Bryophyte
BEHNIACEAE	Behnia reticulata (Thunb.) Didr.	LC	Perennial	Climber
BLECHNACEAE	Blechnum punctulatum Sw. var. punctulatum	LC	Perennial	Geophyte, herb, lithophyte
BRASSICACEAE	Heliophila elongata (Thunb.) DC.	LC	Perennial	Dwarf shrub
BRASSICACEAE	Heliophila rigidiuscula Sond.	LC	Perennial	Herb
BRYACEAE	Bryum apiculatum Schwägr.		Perennial	Bryophyte, hydrophyte
BUDDLEJACEAE	Buddleja pulchella N.E.Br.	LC	Perennial	Climber, shrub
BUXACEAE	Buxus natalensis (Oliv.) Hutch.	LC	Perennial	Shrub, tree
CACTACEAE	Rhipsalis baccifera (J.S.Mill.) Stearn subsp. mauritiana (DC.) Barthlott	LC	Perennial	Epiphyte, lithophyte, succulent
CAMPANULACEAE	Roella glomerata A.DC.	LC	Perennial	Dwarf shrub
CAMPANULACEAE	Wahlenbergia denudata A.DC.	LC	Annual	Herb
CAMPANULACEAE	Wahlenbergia huttonii (Sond.) Thulin	LC	Perennial	Herb
CAMPANULACEAE	Wahlenbergia krebsii Cham. subsp. krebsii	LC	Perennial	Herb
CAMPANULACEAE	Wahlenbergia paucidentata Schinz	LC	Perennial	Herb
CAPPARACEAE	Bachmannia woodii (Oliv.) Gilg	LC	Perennial	Climber, shrub, tree
CARYOPHYLLACEAE	Silene burchellii Otth var. angustifolia Sond.	Not Evaluated	Perennial	Herb
CARYOPHYLLACEAE	Silene primuliflora Eckl. & Zeyh. var. primuliflora	LC	Perennial	Herb
CATAGONIACEAE	Catagonium nitens (Brid.) Cardot subsp. maritimum (Hook.) S.H.Lin		Perennial	Bryophyte,

EOH Coastal & Environmental Services

R63 Fort Beatfort to Alice

Family	Species	Threat status	Lifecycle	Growth forms
				epiphyte
CELASTRACEAE	Cassine peragua L. subsp. peragua	LC	Perennial	Shrub, tree
CELASTRACEAE	Gymnosporia bachmannii Loes.	VU	Perennial	Shrub, tree
CELASTRACEAE	Maytenus acuminata (L.f.) Loes. var. acuminata	LC	Perennial	Shrub, tree
CELASTRACEAE	Maytenus cordata (E.Mey. ex Sond.) Loes.	LC	Perennial	Shrub, tree
CELASTRACEAE	Maytenus procumbens (L.f.) Loes.	LC	Perennial	Dwarf shrub, shrub, tree
CELASTRACEAE	Mystroxylon aethiopicum (Thunb.) Loes. subsp. aethiopicum	LC	Perennial	Shrub, tree
CELASTRACEAE	Robsonodendron eucleiforme (Eckl. & Zeyh.) R.H.Archer	LC	Perennial	Tree
CELTIDACEAE	Celtis africana Burm.f.	LC	Perennial	Shrub, tree
CHENOPODIACEAE	Sarcocornia natalensis (Bunge ex UngSternb.) A.J.Scott var. natalensis	LC	Perennial	Dwarf shrub, succulent
CLUSIACEAE	Garcinia gerrardii Harv. ex Sim	LC	Perennial	Shrub, tree
COLCHICACEAE	Gloriosa modesta (Hook.) J.C.Manning & Vinn.	LC	Perennial	Climber, geophyte
COLCHICACEAE	Gloriosa superba L.	LC	Perennial	Climber, geophyte
COLCHICACEAE	Wurmbea kraussii Baker	LC	Perennial	Geophyte
COMMELINACEAE	Commelina africana L. var. africana	LC	Perennial	Herb
COMMELINACEAE	Commelina benghalensis L.	LC	Annual	Herb
COMMELINACEAE	Commelina erecta L.	LC	Perennial	Herb
COMMELINACEAE	Commelina modesta Oberm.	LC	Perennial	Herb
COMMELINACEAE	Cyanotis speciosa (L.f.) Hassk.	LC	Perennial	Herb, succulent
CONNARACEAE	Cnestis polyphylla Lam.	LC	Perennial	Climber, shrub, tree
CONVOLVULACEAE	Convolvulus farinosus L.	LC	Perennial	Climber, herb
CONVOLVULACEAE	Hewittia malabarica (L.) Suresh	LC	Perennial	Climber, herb
CONVOLVULACEAE	Ipomoea cairica (L.) Sweet var. cairica	LC	Perennial	Climber, herb, succulent
CONVOLVULACEAE	Ipomoea crassipes Hook. var. crassipes	LC	Perennial	Herb, succulent
CONVOLVULACEAE	Ipomoea simplex Thunb.	LC	Perennial	Herb, succulent
CRASSULACEAE	Crassula obovata Haw. var. dregeana (Harv.) Toelken	VU	Perennial	Dwarf shrub, succulent

EOH Coastal & Environmental Services

R63 Fort Beaufort to Alice

Family	Species	Threat status	Lifecycle	Growth forms
				Herb, scrambler,
CRASSULACEAE	Crassula pellucida L. subsp. brachypetala (Drège ex Harv.) Toelken	LC	Perennial	succulent
				Herb, scrambler,
CRASSULACEAE	Crassula sarmentosa Harv. var. sarmentosa	LC	Perennial	succulent
CRASSULACEAE	Crassula vaginata Eckl. & Zeyh. subsp. vaginata	LC	Perennial	Herb, succulent
CUCURBITACEAE	Cucumis hirsutus Sond.	LC	Perennial	Herb, succulent
				Climber, herb,
CUCURBITACEAE	Momordica balsamina L.	LC	Perennial	succulent
CYATHEACEAE	Alsophila dregei (Kunze) R.M.Tryon	LC	Perennial	Tree
				Cyperoid,
CYPERACEAE	Abildgaardia hygrophila (Gordon-Gray) Lye	LC	Perennial	helophyte, herb
				Cyperoid,
				helophyte, herb,
CYPERACEAE	Abildgaardia ovata (Burm.f.) Kral	LC	Perennial	mesophyte
CYPERACEAE	Ascolepis capensis (Kunth) Ridl.	LC	Perennial	Cyperoid, herb
				Cyperoid, herb,
CYPERACEAE	Bulbostylis contexta (Nees) M.Bodard	LC	Perennial	mesophyte
	Bulbostylis densa (Wall.) HandMazz. subsp. afromontana (Lye)			Cyperoid, herb,
CYPERACEAE	R.W.Haines	LC	Annual	mesophyte
				Cyperoid, herb,
CYPERACEAE	Bulbostylis humilis (Kunth) C.B.Clarke	LC	Annual	mesophyte
				Cyperoid, herb,
CYPERACEAE	Bulbostylis oritrephes (Ridl.) C.B.Clarke	LC	Perennial	mesophyte
				Cyperoid, herb,
CYPERACEAE	Bulbostylis scleropus C.B.Clarke	LC	Perennial	mesophyte
				Cyperoid,
				emergent
	Courses along out of (Through) Manag		Devenuial	hydrophyte,
CYPERACEAE	Carpha glomerata (Thunb.) Nees	LC	Perennial	helophyte, herb
	Curtheseema bachmannii (Kiik) CAreber		Derorarial	Cyperoid,
CYPERACEAE	Cyathocoma bachmannii (Kük.) C.Archer	LC	Perennial	helophyte, herb
	Cuparus albestriatus Schrad		Doronnial	Cyperoid, herb,
CYPERACEAE	Cyperus albostriatus Schrad.	LC	Perennial	mesophyte

EOH Coastal & Environmental Services

Family	Species	Threat status	Lifecycle	Growth forms
				Cyperoid,
				helophyte, herb,
CYPERACEAE	Cyperus brevis Boeckeler	LC	Perennial	mesophyte
				Cyperoid, herb,
CYPERACEAE	Cyperus cyperoides (L.) Kuntze subsp. cyperoides	LC	Perennial	mesophyte
			[No lifecycle	[No lifeform
CYPERACEAE	Cyperus dubius Rottb. var. dubius		defined]	defined]
				Cyperoid, herb,
CYPERACEAE	Cyperus obtusiflorus Vahl var. obtusiflorus	LC	Perennial	mesophyte
				Cyperoid,
				emergent
				hydrophyte,
CYPERACEAE	Cyperus prolifer Lam.	LC	Perennial	helophyte, herb
				Cyperoid, herb,
CYPERACEAE	Cyperus rupestris Kunth var. amnicola (Kunth) Kük.	LC	Perennial	mesophyte
				Cyperoid, herb,
CYPERACEAE	Cyperus sphaerospermus Schrad.	LC	Perennial	mesophyte
				Cyperoid, herb,
CYPERACEAE	Cyperus vorsteri K.L.Wilson	LC	Perennial	mesophyte
				Cyperoid,
CYPERACEAE	Eleocharis variegata (Poir.) C.Presl	LC	Perennial	helophyte, herb
				Cyperoid, herb,
CYPERACEAE	Ficinia gracilis Schrad.	LC	Perennial	mesophyte
				Cyperoid, herb,
CYPERACEAE	Ficinia laciniata (Thunb.) Nees	LC	Perennial	mesophyte
				Cyperoid, herb,
CYPERACEAE	Ficinia stolonifera Boeckeler	LC	Perennial	mesophyte
				Cyperoid,
CYPERACEAE	Fimbristylis complanata (Retz.) Link	LC	Perennial	helophyte, herb
				Cyperoid,
CYPERACEAE	Fuirena ecklonii Nees	LC	Perennial	helophyte, herb
				Cyperoid,
CYPERACEAE	Fuirena hirsuta (P.J.Bergius) P.L.Forbes	LC	Perennial	helophyte, herb

Family	Species	Threat status	Lifecycle	Growth forms
				Cyperoid,
				helophyte, herb,
CYPERACEAE	Fuirena pubescens (Poir.) Kunth var. pubescens	LC	Perennial	mesophyte
				Cyperoid, herb,
CYPERACEAE	Kyllinga odorata Vahl	LC	Perennial	mesophyte
				Cyperoid,
				helophyte, herb,
CYPERACEAE	Pycreus intactus (Vahl) J.Raynal	LC	Perennial	mesophyte
				Cyperoid,
				emergent
				hydrophyte,
				helophyte, herb,
CYPERACEAE	Pycreus mundii Nees	LC	Perennial	sudd hydrophyte
				Cyperoid,
				helophyte, herb,
CYPERACEAE	Pycreus nitidus (Lam.) J.Raynal	LC	Perennial	sudd hydrophyte
CYPERACEAE	Pycreus oakfortensis C.B.Clarke	LC	Perennial	Cyperoid, herb
				Cyperoid,
				helophyte, herb,
CYPERACEAE	Pycreus polystachyos (Rottb.) P.Beauv. var. polystachyos	LC	Perennial	mesophyte
				Cyperoid,
CYPERACEAE	Rhynchospora barrosiana Guagl.	LC	Perennial	helophyte, herb
				Cyperoid,
CYPERACEAE	Rhynchospora brownii Roem. & Schult.	LC	Perennial	helophyte, herb
				Cyperoid,
CYPERACEAE	Rhynchospora holoschoenoides (Rich.) Herter	LC	Perennial	helophyte, herb
				Cyperoid,
CYPERACEAE	Rhynchospora spectabilis Hochst.	LC	Perennial	helophyte, herb
				Cyperoid, herb,
CYPERACEAE	Schoenoxiphium lehmannii (Nees) Steud.	LC	Perennial	mesophyte
				Cyperoid, herb,
CYPERACEAE	Schoenoxiphium sparteum (Wahlenb.) C.B.Clarke	LC	Perennial	mesophyte
CYPERACEAE	Scleria angusta Nees ex Kunth	LC	Perennial	Cyperoid,

Family	Species	Threat status	Lifecycle	Growth forms
				emergent
				hydrophyte,
				helophyte, herb
				Cyperoid,
				geophyte, herb,
CYPERACEAE	Scleria bulbifera Hochst. ex A.Rich.	LC	Perennial	mesophyte
				Cyperoid,
CYPERACEAE	Scleria dieterlenii Turrill	LC	Perennial	helophyte, herb
			D	Cyperoid,
CYPERACEAE	Scleria distans Poir.	LC	Perennial	helophyte, herb
				Cyperoid, emergent
				hydrophyte,
CYPERACEAE	Scleria melanomphala Kunth	LC	Perennial	helophyte, herb
				Cyperoid,
CYPERACEAE	Scleria natalensis Boeckeler ex C.B.Clarke	LC	Perennial	helophyte, herb
				Cyperoid,
CYPERACEAE	Scleria woodii C.B.Clarke	LC	Perennial	helophyte, herb
				Cyperoid, herb,
CYPERACEAE	Tetraria capillacea (Thunb.) C.B.Clarke	LC	Perennial	mesophyte
				Cyperoid,
				helophyte, herb,
CYPERACEAE	Tetraria cuspidata (Rottb.) C.B.Clarke var. cuspidata	LC	Perennial	mesophyte
DAVALLIACEAE	Davallia chaerophylloides (Poir.) Steud.	LC	Perennial	Epiphyte, herb
DICRANACEAE	Campylopus pilifer Brid. var. pilifer		Perennial	Bryophyte
				Climber, geophyte,
DIOSCOREACEAE	Dioscorea cotinifolia Kunth	LC	Perennial	succulent
DIPSACACEAE	Cephalaria oblongifolia (Kuntze) Szabó	LC	Perennial	Herb
DIPSACACEAE	Cephalaria pungens Szabó	LC	Perennial	Herb
DIPSACACEAE	Scabiosa columbaria L.	LC	Perennial	Herb
DRACAENACEAE	Dracaena aletriformis (Haw.) Bos	LC	Perennial	Succulent, tree
DROSERACEAE	Drosera burkeana Planch.	LC	Perennial	Carnivore, herb

Family	Species	Threat status	Lifecycle	Growth forms
DROSERACEAE	Drosera madagascariensis DC.	LC	Perennial	Carnivore, herb
DROSERACEAE	Drosera natalensis Diels	LC	Perennial	Carnivore, herb
EBENACEAE	Diospyros scabrida (Harv. ex Hiern) De Winter var. scabrida	LC	Perennial	Shrub
EBENACEAE	Diospyros villosa (L.) De Winter var. villosa	LC	Perennial	Climber, shrub
EBENACEAE	Diospyros whyteana (Hiern) F.White	LC	Perennial	Shrub, tree
ELAPHOGLOSSACEAE	Elaphoglossum angustatum (Schrad.) Hieron.	LC	Perennial	Herb, lithophyte
ERICACEAE	Erica abbottii E.G.H.Oliv.	VU; PNCO (Protected)	Perennial	Dwarf shrub
ERICACEAE	Erica caffra L. var. caffra	LC; PNCO (Protected)	Perennial	Shrub, tree
ERICACEAE	Erica cerinthoides L. var. cerinthoides	LC; PNCO (Protected)	Perennial	Shrub
ERICACEAE	Erica cubica L. var. coronifera Bolus	LC; PNCO (Protected)	Perennial	Dwarf shrub, shrub
ERICACEAE	Erica cubica L. var. cubica	LC; PNCO (Protected)	Perennial	Dwarf shrub
ERICACEAE	Erica cubica L. var. natalensis Bolus	LC; PNCO (Protected)	Perennial	Dwarf shrub
ERICACEAE	Erica natalitia Bolus var. natalitia	LC; PNCO (Protected)	Perennial	Shrub
ERIOCAULACEAE	Eriocaulon dregei Hochst.	LC	Perennial	Helophyte, herb, hydrophyte
ERIOSPERMACEAE	Eriospermum cooperi Baker var. cooperi	LC	Perennial	Geophyte
ERIOSPERMACEAE	Eriospermum cooperi Baker var. natalense (Baker) P.L.Perry	LC	Perennial	Geophyte
ERIOSPERMACEAE	Eriospermum mackenii (Hook.f.) Baker subsp. mackenii	Not Evaluated	Perennial	Geophyte, herb
ERYTHROXYLACEAE	Erythroxylum emarginatum Thonn.	LC	Perennial	Shrub, tree
ERYTHROXYLACEAE	Erythroxylum pictum E.Mey. ex Sond.	LC	Perennial	Shrub, tree
EUPHORBIACEAE	Acalypha ecklonii Baill.	LC	Annual	Herb
EUPHORBIACEAE	Acalypha peduncularis E.Mey. ex Meisn.	LC	Perennial	Dwarf shrub, herb
EUPHORBIACEAE	Acalypha punctata Meisn. var. punctata	LC	Perennial	Dwarf shrub, herb
EUPHORBIACEAE	Clutia abyssinica Jaub. & Spach var. abyssinica	LC	Perennial	Shrub, tree
EUPHORBIACEAE	Clutia cordata Bernh.	LC	Perennial	Dwarf shrub, herb
EUPHORBIACEAE	Clutia laxa Eckl. ex Sond.	LC	Perennial	Shrub
EUPHORBIACEAE	Clutia platyphylla Pax & K.Hoffm.	LC	Perennial	Dwarf shrub, herb
EUPHORBIACEAE	Clutia pulchella L. var. pulchella	LC	Perennial	Dwarf shrub, herb, shrub
EUPHORBIACEAE	Clutia virgata Pax & K.Hoffm.	LC	Perennial	Dwarf shrub, herb

Family	Species	Threat status	Lifecycle	Growth forms
EUPHORBIACEAE	Excoecaria simii (Kuntze) Pax	LC	Perennial	Shrub, tree
EUPHORBIACEAE	Macaranga capensis (Baill.) Benth. ex Sim var. capensis	LC	Perennial	Tree
EUPHORBIACEAE	Micrococca capensis (Baill.) Prain	LC	Perennial	Shrub, tree
EUPHORBIACEAE	Shirakiopsis elliptica (Hochst.) Esser	LC	Perennial	Tree
EUPHORBIACEAE	Suregada procera (Prain) Croizat	LC	Perennial	Tree
FABACEAE	Abrus laevigatus E.Mey.	LC	Perennial	Climber
FABACEAE	Acacia longifolia (Andrews) Willd.	Not Evaluated	Perennial	Shrub, tree
FABACEAE	Argyrolobium harveyanum Oliv.	LC	Perennial	Dwarf shrub, herb
FABACEAE	Argyrolobium humile E.Phillips	LC	Perennial	Herb
FABACEAE	Argyrolobium rotundifolium T.J.Edwards	LC	Perennial	Herb
FABACEAE	Chamaecrista comosa E.Mey. var. comosa	LC	Perennial	Herb
FABACEAE	Chamaecrista mimosoides (L.) Greene	LC	Annual (occ. perennial)	Herb
FABACEAE	Chamaecrista plumosa E.Mey. var. erecta (Schorn & Gordon-Gray) Lock	LC	Perennial	Herb
FABACEAE	Chamaecrista stricta E.Mey.	LC	Annual	Herb
FABACEAE	Crotalaria globifera E.Mey.	LC	Annual (occ. perennial)	Herb, shrub
FABACEAE	Desmodium dregeanum Benth.	LC	Perennial	Dwarf shrub, herb
FABACEAE	Desmodium incanum DC.	Not Evaluated	Perennial	Dwarf shrub, herb
FABACEAE	Desmodium setigerum (E.Mey.) Benth. ex Harv.	LC	Perennial	Climber, herb
FABACEAE	Dolichos falciformis E.Mey.	LC	Perennial	Herb
FABACEAE	Eriosema dregei E.Mey.	LC	Perennial	Dwarf shrub, herb
FABACEAE	Eriosema kraussianum Meisn.	LC	Perennial	Herb
FABACEAE	Eriosema latifolium (Benth. ex Harv.) C.H.Stirt.	VU	Perennial	Dwarf shrub, herb
FABACEAE	Eriosema luteopetalum C.H.Stirt.	LC	Perennial	Dwarf shrub
FABACEAE	Eriosema salignum E.Mey.	LC	Perennial	Herb
FABACEAE	Eriosema streyi C.H.Stirt.	LC	Perennial	Herb
FABACEAE	Indigofera dregeana E.Mey.	LC	Perennial	Dwarf shrub
FABACEAE	Indigofera foliosa E.Mey.	LC	Perennial	Dwarf shrub

Family	Species	Threat status	Lifecycle	Growth forms
FABACEAE	Indigofera hilaris Eckl. & Zeyh. var. hilaris	LC	Perennial	Herb
FABACEAE	Indigofera micrantha E.Mey.	LC	Perennial	Shrub
FABACEAE	Indigofera rostrata Bolus	LC	Perennial	Dwarf shrub, herb
FABACEAE	Indigofera rubroglandulosa Germish.	LC	Perennial	Herb
FABACEAE	Indigofera stricta L.f.	LC	Perennial	Dwarf shrub
FABACEAE	Indigofera velutina E.Mey.	LC	Perennial	Herb
FABACEAE	Lotononis bachmanniana Dummer	NT	Perennial	Herb
FABACEAE	Lotononis eriocarpa (E.Mey.) BE.van Wyk	LC	Perennial	Shrub
FABACEAE	Lotononis viminea (E.Mey.) BE.van Wyk	LC	Perennial	Dwarf shrub
FABACEAE	Lotus discolor E.Mey. subsp. discolor	LC	Perennial	Herb
FABACEAE	Ophrestia oblongifolia (E.Mey.) H.M.L.Forbes var. oblongifolia	LC	Annual	Herb
FABACEAE	Otholobium polyphyllum (Eckl. & Zeyh.) C.H.Stirt.	LC	Perennial	Dwarf shrub
FABACEAE	Philenoptera sutherlandii (Harv.) Schrire	LC	Perennial	Tree
FABACEAE	Podalyria burchellii DC.	LC	Perennial	Shrub
FABACEAE	Podalyria velutina Burch. ex Benth.	Not Evaluated	Perennial	Shrub
FABACEAE	Psoralea abbottii C.H.Stirt.	VU	Perennial	Dwarf shrub
FABACEAE	Psoralea affinis Eckl. & Zeyh.	LC	Perennial	Shrub
FABACEAE	Psoralea pinnata L. var. pinnata	LC	Perennial	Shrub, tree
FABACEAE	Rafnia elliptica Thunb.	LC	Perennial	Shrub
FABACEAE	Rhynchosia cooperi (Harv. ex Baker f.) Burtt Davy	LC	Perennial	Climber, herb
FABACEAE	Rhynchosia totta (Thunb.) DC. var. totta	LC	Perennial	Climber, herb
FABACEAE	Tephrosia acaciifolia Baker	LC	Annual (occ. perennial)	Herb
FABACEAE	Tephrosia kraussiana Meisn.	LC	Perennial	Dwarf shrub, herb
FABACEAE	Tephrosia macropoda (E.Mey.) Harv. var. macropoda	LC	Perennial	Herb
FABACEAE	Tephrosia pondoensis (Codd) Schrire	EN	Perennial	Tree
FABACEAE	Trifolium burchellianum Ser. subsp. burchellianum	LC	Perennial	Herb
FABACEAE	Vigna vexillata (L.) A.Rich. var. ovata (E.Mey.) B.J.Pienaar	LC	Perennial	Creeper, herb
FABACEAE	Vigna vexillata (L.) A.Rich. var. vexillata	LC	Perennial	Climber, herb
FABACEAE	Zornia linearis E.Mey.	LC	Perennial	Herb

EOH Coastal & Environmental Services

Family	Species	Threat status	Lifecycle	Growth forms
				Bryophyte,
FISSIDENTACEAE	Fissidens ovatus Brid.		Perennial	hydrophyte
FLACOURTIACEAE	Gerrardina foliosa Oliv.	LC	Perennial	Shrub, tree
			Annual (occ.	
FUNARIACEAE	Funaria hygrometrica Hedw.		perennial)	Bryophyte
GENTIANACEAE	Chironia albiflora Hilliard	Rare	Perennial	Herb
GENTIANACEAE	Chironia baccifera L.	LC	Perennial	Dwarf shrub, herb, suffrutex
GENTIANACEAE			Annual (occ.	Sumulex
GENTIANACEAE	Chironia krebsii Griseb.	LC	perennial)	Herb
GENTIANACEAE	Sebaea filiformis Schinz	LC	Annual	Herb
GERANIACEAE	Geranium flanaganii R.Knuth	LC	Perennial	Herb
GERANIACEAE	Geranium subglabrum Hilliard & B.L.Burtt	LC	Perennial	Herb, scrambler
GERANIACEAE	Monsonia natalensis R.Knuth	LC	Annual	Herb
GERANIACEAE	Pelargonium capitatum (L.) L'Hér.	LC	Perennial	Dwarf shrub, shrub
				Geophyte,
GERANIACEAE	Pelargonium luridum (Andrews) Sweet	LC	Perennial	succulent
GLEICHENIACEAE	Gleichenia polypodioides (L.) Sm.	LC	Perennial	Herb, scrambler
HEMEROCALLIDACEAE	Caesia contorta (L.f.) T.Durand & Schinz	LC	Perennial	Herb
HYACINTHACEAE	Albuca collina Baker	LC	Perennial	Geophyte
HYACINTHACEAE	Albuca setosa Jacq.	LC	Perennial	Geophyte
HYACINTHACEAE	Dipcadi marlothii Engl.	LC	Perennial	Geophyte
HYACINTHACEAE	Drimia cyanelloides (Baker) J.C.Manning & Goldblatt	DDD	Perennial	Geophyte
HYACINTHACEAE	Ledebouria revoluta (L.f.) Jessop	LC	Perennial	Geophyte
HYACINTHACEAE	Merwilla plumbea (Lindl.) Speta	NT; NEMBA (Protected)	Perennial	Geophyte
				Geophyte,
HYACINTHACEAE	Ornithogalum juncifolium Jacq. var. juncifolium	LC	Perennial	succulent
HYACINTHACEAE	Ornithogalum paludosum Baker	LC	Perennial	Geophyte
HYACINTHACEAE	Ornithogalum tenuifolium F.Delaroche subsp. tenuifolium	Not Evaluated	Perennial	Geophyte
HYACINTHACEAE	Schizocarphus nervosus (Burch.) Van der Merwe	LC	Perennial	Geophyte
HYPERICACEAE	Hypericum lalandii Choisy	LC	Perennial	Herb

EOH Coastal & Environmental Services

Family	Species	Threat status	Lifecycle	Growth forms
				Bryophyte,
HYPOPTERYGIACEAE	Lopidium struthiopteris (Brid.) M.Fleisch.		Perennial	epiphyte
HYPOXIDACEAE	Hypoxis acuminata Baker	LC	Perennial	Geophyte
HYPOXIDACEAE	Hypoxis angustifolia Lam. var. angustifolia	LC	Perennial	Geophyte
HYPOXIDACEAE	Hypoxis angustifolia Lam. var. buchananii Baker x H. membranacea Baker	Not Evaluated	Perennial	Geophyte
HYPOXIDACEAE	Hypoxis filiformis Baker	LC	Perennial	Geophyte
HYPOXIDACEAE	Hypoxis interjecta Nel	LC	Perennial	Geophyte
HYPOXIDACEAE	Hypoxis longifolia Baker	LC	Perennial	Geophyte
HYPOXIDACEAE	Hypoxis ludwigii Baker	LC	Perennial	Geophyte
HYPOXIDACEAE	Hypoxis sobolifera Jacq. var. sobolifera (Jacq.) Nel	LC	Perennial	Geophyte
ICACINACEAE	Apodytes abbottii Potgieter & A.E.van Wyk	NT	Perennial	Shrub, tree
ICACINACEAE	Apodytes dimidiata E.Mey. ex Arn. subsp. dimidiata	LC	Perennial	Shrub, tree
ICACINACEAE	Cassinopsis tinifolia Harv.	LC	Perennial	Shrub, tree
IRIDACEAE	Aristea abyssinica Pax	LC; PNCO (Protected)	Perennial	Herb
IRIDACEAE	Aristea angolensis Baker subsp. angolensis	LC; PNCO (Protected)	Perennial	Herb
IRIDACEAE	Aristea ecklonii Baker	LC; PNCO (Protected)	Perennial	Herb
IRIDACEAE	Aristea gerrardii Weim.	LC; PNCO (Protected)	Perennial	Herb
IRIDACEAE	Aristea platycaulis Baker	VU; PNCO (Protected)	Perennial	Herb
IRIDACEAE	Aristea torulosa Klatt	LC; PNCO (Protected)	Perennial	Herb
IRIDACEAE	Dierama atrum N.E.Br.	LC; PNCO (Protected)	Perennial	Geophyte, herb
IRIDACEAE	Dierama igneum Klatt	LC; PNCO (Protected)	Perennial	Geophyte, herb
IRIDACEAE	Freesia laxa (Thunb.) Goldblatt & J.C.Manning subsp. laxa	LC; PNCO (Protected)	Perennial	Geophyte, herb
IRIDACEAE	Gladiolus dalenii Van Geel subsp. dalenii	LC; PNCO (Protected)	Perennial	Geophyte, herb
IRIDACEAE	Gladiolus longicollis Baker subsp. longicollis	LC; PNCO (Protected)	Perennial	Geophyte, herb
IRIDACEAE	Gladiolus longicollis Baker subsp. platypetalus (Baker) Goldblatt & J.C.Manning	LC; PNCO (Protected)	Perennial	Geophyte, herb
IRIDACEAE	Gladiolus oppositiflorus Herb.	Declining; PNCO (Protected)	Perennial	Geophyte, herb
IRIDACEAE	Gladiolus wilsonii (Baker) Goldblatt & J.C.Manning	LC; PNCO (Protected)	Perennial	Geophyte, herb

Family	Species	Threat status	Lifecycle	Growth forms
IRIDACEAE	Hesperantha baurii Baker subsp. baurii	LC; PNCO (Protected)	Perennial	Geophyte, herb
IRIDACEAE	Hesperantha modesta Baker	LC; PNCO (Protected)	Perennial	Geophyte, herb
IRIDACEAE	Moraea elliotii Baker	LC; PNCO (Protected)	Perennial	Geophyte, herb
IRIDACEAE	Moraea graminicola Oberm. subsp. notata Goldblatt	LC; PNCO (Protected)	Perennial	Geophyte, herb
IRIDACEAE	Moraea stricta Baker	LC; PNCO (Protected)	Perennial	Geophyte, herb
IRIDACEAE	Tritonia disticha (Klatt) Baker subsp. disticha	LC; PNCO (Protected)	Perennial	Geophyte, herb
IRIDACEAE	Tritonia disticha (Klatt) Baker subsp. rubrolucens (R.C.Foster) M.P.de Vos	LC; PNCO (Protected)	Perennial	Geophyte, herb
IRIDACEAE	Tritonia gladiolaris (Lam.) Goldblatt & J.C.Manning	LC; PNCO (Protected)	[No lifecycle defined]	[No lifeform defined]
IRIDACEAE	Watsonia angusta Ker Gawl.	LC; PNCO (Protected)	Perennial	Geophyte, herb
IRIDACEAE	Watsonia bachmannii L.Bolus	VU; PNCO (Protected)	Perennial	Geophyte, herb
IRIDACEAE	Watsonia confusa Goldblatt	LC; PNCO (Protected)	Perennial	Geophyte, herb
IRIDACEAE	Watsonia densiflora Baker	LC; PNCO (Protected)	Perennial	Geophyte, herb
IRIDACEAE	Watsonia pillansii L.Bolus	LC; PNCO (Protected)	Perennial	Geophyte, herb
IRIDACEAE	Watsonia pondoensis Goldblatt	EN; PNCO (Protected)	Perennial	Geophyte, herb
JUNCACEAE	Juncus kraussii Hochst. subsp. kraussii	LC	Perennial	Helophyte, herb
JUNCACEAE	Juncus Iomatophyllus Spreng.	LC	Perennial	Herb, hydrophyte, hyperhydate
JUNCACEAE	Juncus oxycarpus E.Mey. ex Kunth	LC	Perennial	Helophyte, herb
JUNCAGINACEAE	Triglochin bulbosa L.	LC	Perennial	Helophyte, herb
LAMIACEAE	Aeollanthus parvifolius Benth.	LC	Perennial	Herb, succulent
LAMIACEAE	Ajuga ophrydis Burch. ex Benth.	LC	Perennial	Herb
LAMIACEAE	Endostemon obtusifolius (E.Mey. ex Benth.) N.E.Br.	LC	Perennial	Herb, shrub
LAMIACEAE	Leonotis leonurus (L.) R.Br.	LC	Perennial	Shrub
LAMIACEAE	Plectranthus ambiguus (Bolus) Codd	LC	Perennial	Dwarf shrub, herb
LAMIACEAE	Plectranthus ciliatus E.Mey. ex Benth.	LC	Perennial	Herb
LAMIACEAE	Plectranthus ernstii Codd	NT	Perennial	Herb, succulent
LAMIACEAE	Plectranthus hilliardiae Codd subsp. hilliardiae	LC	Perennial	Herb, succulent
LAMIACEAE	Plectranthus saccatus Benth. var. saccatus	LC	Perennial	Herb, succulent

Family	Species	Threat status	Lifecycle	Growth forms
LAMIACEAE	Plectranthus strigosus Benth.	LC	Perennial	Herb, succulent
LAMIACEAE	Pycnostachys reticulata (E.Mey.) Benth.	LC	Perennial	Herb
LAMIACEAE	Rabdosiella calycina (Benth.) Codd	LC	Perennial	Herb
LAMIACEAE	Stachys natalensis Hochst. var. natalensis	LC	Perennial	Herb
LAMIACEAE	Stachys nigricans Benth.	LC	Perennial	Herb
LAMIACEAE	Syncolostemon densiflorus Benth.	LC	Perennial	Shrub
LAMIACEAE	Syncolostemon parviflorus E.Mey. ex Benth. var. parviflorus	LC	Perennial	Dwarf shrub, herb
LAMIACEAE	Syncolostemon rotundifolius E.Mey. ex Benth.	LC	Perennial	Shrub
LAURACEAE	Cassytha filiformis L.	Not Evaluated	Perennial	Herb, parasite
LAURACEAE	Cryptocarya woodii Engl.	LC	Perennial	Tree
LAURACEAE	Cryptocarya wyliei Stapf	NT	Perennial	Shrub, tree
			Annual (occ.	Carnivore, herb,
LENTIBULARIACEAE	Genlisea hispidula Stapf	LC	perennial)	pleustophyte
			Annual (occ.	
LENTIBULARIACEAE	Utricularia livida E.Mey.	LC	perennial)	Carnivore, herb
LENTIBULARIACEAE	Utricularia prehensilis E.Mey.	LC	Perennial	Carnivore, herb
LENTIBULARIACEAE	Utricularia sandersonii Oliv.	LC	Perennial	Carnivore, herb, lithophyte
LOBELIACEAE	Cyphia elata Harv. var. elata	LC	Perennial	Herb
LOBELIACEAE	Grammatotheca bergiana (Cham.) C.Presl var. bergiana	LC	Perennial	Herb
LOBELIACEAE	Lobelia anceps L.f.	LC	Perennial	Herb
LOBELIACEAE	Lobelia chamaedryfolia (C.Presl) A.DC.	LC	Perennial	Herb
LOBELIACEAE	Lobelia coronopifolia L.	LC	Perennial	Dwarf shrub, herb
			Annual (occ.	,
LOBELIACEAE	Lobelia erinus L.	LC	perennial)	Herb
LOBELIACEAE	Lobelia malowensis E.Wimm.	LC	Perennial	Herb
LOBELIACEAE	Lobelia pteropoda (C.Presl) A.DC.	LC	Perennial	Herb
LOBELIACEAE	Lobelia tomentosa L.f.	LC	Perennial	Dwarf shrub, herb
LOBELIACEAE	Monopsis scabra (Thunb.) Urb.	LC	Perennial	Herb
LORANTHACEAE	Erianthemum dregei (Eckl. & Zeyh.) Tiegh.	LC	Perennial	Parasite, shrub, succulent

EOH Coastal & Environmental Services

R63 Fort Beat fort to Alice

Family	Species	Threat status	Lifecycle	Growth forms
				Epiphyte, herb,
LYCOPODIACEAE	Huperzia gnidioides (L.f.) Trevis.	LC	Perennial	lithophyte
LYCOPODIACEAE	Lycopodiella caroliniana (L.) Pic.Serm.	LC	Perennial	Geophyte, herb
LYCOPODIACEAE	Lycopodiella cernua (L.) Pic.Serm.	LC	Perennial	Geophyte, herb
MALVACEAE	Anisodontea scabrosa (L.) Bates	LC	Perennial	Dwarf shrub, shrub
MALVACEAE	Grewia lasiocarpa E.Mey. ex Harv.	LC	Perennial	Climber, shrub
MALVACEAE	Grewia occidentalis L. var. occidentalis	LC	Perennial	Shrub, tree
				Climber, shrub,
MALVACEAE	Grewia pondoensis Burret	NT	Perennial	tree
MALVACEAE	Hibiscus aethiopicus L. var. ovatus Harv.	LC	Perennial	Herb
MALVACEAE	Hibiscus calyphyllus Cav.	LC	Perennial	Dwarf shrub, herb
MALVACEAE	Hibiscus diversifolius Jacq. subsp. diversifolius	LC	Perennial	Shrub, tree
MALVACEAE	Hibiscus pedunculatus L.f.	LC	Perennial	Herb
MALVACEAE	Hibiscus tiliaceus L. subsp. tiliaceus	LC	Perennial	Shrub, tree
MALVACEAE	Hibiscus trionum L.		Annual	Herb
			[No lifecycle	[No lifeform
MARATTIACEAE	Ptisana fraxinea (Sm.) Murdock var. salicifolia (Schrad.) Murdock	Not Evaluated	defined]	defined]
MELASTOMATACEAE	Dissotis canescens (E.Mey. ex R.A.Graham) Hook.f.	LC	Perennial	Herb, shrub
MELASTOMATACEAE	Memecylon bachmannii Engl.	LC	Perennial	Tree
MELIACEAE	Ekebergia capensis Sparrm.	LC	Perennial	Tree
MELIACEAE	Turraea floribunda Hochst.	LC	Perennial	Shrub, tree
				Climber, shrub,
MELIACEAE	Turraea obtusifolia Hochst.	LC	Perennial	tree
MELIANTHACEAE	Bersama swinnyi E.Phillips	LC	Perennial	Tree
MENYANTHACEAE	Nymphoides thunbergiana (Griseb.) Kuntze	LC	Perennial	Hydrophyte
MESEMBRYANTHEMACE				
AE	Carpobrotus dimidiatus (Haw.) L.Bolus	LC; PNCO (Protected)	Perennial	Succulent
MESEMBRYANTHEMACE				
AE	Lampranthus fugitans L.Bolus	VU; PNCO (Protected)	Perennial	Succulent
MOLLUGINACEAE	Pharnaceum thunbergii Adamson	LC	Perennial	Herb
MOLLUGINACEAE	Psammotropha mucronata (Thunb.) Fenzl var. foliosa Adamson	LC	Perennial	Herb

EOH Coastal & Environmental Services

Family	Species	Threat status	Lifecycle	Growth forms
MORACEAE	Ficus bizanae Hutch. & Burtt Davy	LC	Perennial	Tree
MORACEAE	Ficus burtt-davyi Hutch.	LC	Perennial	Climber, shrub
MORACEAE	Ficus craterostoma Warb. ex Mildbr. & Burret	LC	Perennial	Shrub, tree
MORACEAE	Ficus ingens (Miq.) Miq.	LC	Perennial	Tree
MYRICACEAE	Morella serrata (Lam.) Killick	LC	Perennial	Shrub, tree
MYRSINACEAE	Rapanea melanophloeos (L.) Mez	Declining	Perennial	Tree
MYRTACEAE	Eucalyptus grandis W.Hill ex Maiden	Not Evaluated	Perennial	Tree
MYRTACEAE	Eugenia albanensis Sond.	LC	Perennial	Dwarf shrub
MYRTACEAE	Eugenia capensis (Eckl. & Zeyh.) Sond. subsp. capensis	LC	Perennial	Shrub, tree
MYRTACEAE	Eugenia erythrophylla Strey	NT	Perennial	Shrub, tree
MYRTACEAE	Eugenia verdoorniae A.E.van Wyk	NT	Perennial	Shrub, tree
MYRTACEAE	Eugenia zeyheri (Harv.) Harv.	LC	Perennial	Shrub, tree
MYRTACEAE	Psidium guajava L.	Not Evaluated	Perennial	Shrub, tree
MYRTACEAE	Syzygium cordatum Hochst. ex C.Krauss subsp. cordatum	LC	Perennial	Shrub, tree
MYRTACEAE	Syzygium pondoense Engl.	Rare	Perennial	Shrub, tree
NECKERACEAE	Porothamnium stipitatum (Mitt.) Touw ex De Sloover		Perennial	Bryophyte, epiphyte
NECKERACEAE	Porotrichum madagassum Kiaer ex Besch.		Perennial	Bryophyte, epiphyte
NYMPHAEACEAE	Nymphaea nouchali Burm.f. var. caerulea (Savigny) Verdc.	LC	Perennial (occ. annual)	Epihydate, herb, hydrophyte
NYMPHAEACEAE	Nymphaea nouchali Burm.f. var. ovalifolia (Conard) Verdc.		Perennial (occ. annual)	Epihydate, herb, hydrophyte
OCHNACEAE	Ochna arborea Burch. ex DC. var. arborea	LC	Perennial	Shrub, tree
OCHNACEAE	Ochna natalitia (Meisn.) Walp.	LC	Perennial	Shrub, tree
OCHNACEAE	Ochna serrulata (Hochst.) Walp.	LC	Perennial	Shrub, tree
OLEACEAE	Olea capensis L. subsp. capensis	LC	Perennial	Shrub, tree
ORCHIDACEAE	Acrolophia cochlearis (Lindl.) Schltr. & Bolus	LC	Perennial	Herb
ORCHIDACEAE	Angraecum pusillum Lindl.	LC	Perennial	Epiphyte, herb
ORCHIDACEAE	Bonatea boltonii (Harv.) Bolus	LC	[No lifecycle defined]	[No lifeform defined]

EOH Coastal & Environmental Services

R63 Fort Beaûfort to Alice

Family	Species	Threat status	Lifecycle	Growth forms
			[No lifecycle	[No lifeform
ORCHIDACEAE	Bonatea speciosa (L.f.) Willd.	LC	defined]	defined]
ORCHIDACEAE	Brachycorythis ovata Lindl. subsp. ovata	LC	Perennial	Geophyte, herb
ORCHIDACEAE	Brachycorythis pubescens Harv.	LC	Perennial	Geophyte, herb
ORCHIDACEAE	Bulbophyllum scaberulum (Rolfe) Bolus var. scaberulum	LC	Perennial	Epiphyte, herb, lithophyte, succulent
				Epiphyte, herb,
ORCHIDACEAE	Cyrtorchis arcuata (Lindl.) Schltr. subsp. arcuata	LC	Perennial	lithophyte
ORCHIDACEAE	Disa baurii Bolus	LC	Perennial	Geophyte, herb
ORCHIDACEAE	Disa brevicornis (Lindl.) Bolus	LC	Perennial	Geophyte, herb
ORCHIDACEAE	Disa caffra Bolus	LC	Perennial	Geophyte, herb
ORCHIDACEAE	Disa polygonoides Lindl.	LC	Perennial	Geophyte, herb
ORCHIDACEAE	Disa tripetaloides (L.f.) N.E.Br.	LC	Perennial	Geophyte, herb
ORCHIDACEAE	Disa versicolor Rchb.f.	LC	Perennial	Geophyte, herb
ORCHIDACEAE	Disa woodii Schltr.	LC	Perennial	Geophyte, herb
ORCHIDACEAE	Eulophia angolensis (Rchb.f.) Summerh.	LC	Perennial	Geophyte, herb
ORCHIDACEAE	Eulophia hians Spreng. var. hians	LC	Perennial	Geophyte, herb
ORCHIDACEAE	Eulophia hians Spreng. var. nutans (Sond.) S.Thomas	LC	Perennial	Geophyte, herb
ORCHIDACEAE	Eulophia parviflora (Lindl.) A.V.Hall	LC	Perennial	Geophyte, herb
ORCHIDACEAE	Eulophia tenella Rchb.f.	LC	Perennial	Geophyte, herb
ORCHIDACEAE	Habenaria dives Rchb.f.	LC	Perennial	Geophyte, herb
ORCHIDACEAE	Liparis bowkeri Harv.	LC	Perennial	Epiphyte, geophyte, herb, succulent
ORCHIDACEAE	Polystachya pubescens (Lindl.) Rchb.f.	LC	Perennial	Epiphyte, herb, succulent
ORCHIDACEAE	Rangaeris muscicola (Rchb.f.) Summerh.	LC	Perennial	Epiphyte, herb
ORCHIDACEAE	Satyrium longicauda Lindl. var. longicauda	LC	Perennial	Geophyte, herb
ORCHIDACEAE	Satyrium sphaerocarpum Lindl.	LC	Perennial	Geophyte, herb
ORCHIDACEAE	Satyrium trinerve Lindl.	LC	Perennial	Geophyte, herb

EOH Coastal & Environmental Services

Family	Species	Threat status	Lifecycle	Growth forms
ORCHIDACEAE	Schizochilus zeyheri Sond.	LC	Perennial	Geophyte, herb
			[No lifecycle	
ORCHIDACEAE	Stenoglottis macloughlinii (L.Bolus) G.J.McDonald ex J.M.H.Shaw	Not Evaluated	defined]	Geophyte, herb
				Epiphyte, herb,
				lithophyte,
ORCHIDACEAE	Tridactyle tridentata (Harv.) Schltr.	LC	Perennial	succulent
			Annual (occ.	Llaub nanaita
OROBANCHACEAE	Alectra sessiliflora (Vahl) Kuntze var. sessiliflora	LC	perennial)	Herb, parasite
OROBANCHACEAE	Buchnera dura Benth.	LC	Annual (occ. perennial)	Herb, parasite
OROBANCHACEAE	Buchnera longespicata Schinz	LC	Annual	Herb, parasite
OROBANCHACEAE	Cycnium adonense E.Mey. ex Benth.	LC	Perennial	Herb, parasite
OROBANCHACEAE	Cycnium racemosum Benth.	LC	Perennial	Herb, parasite
OROBANCHACEAE	Graderia scabra (L.f.) Benth.	LC	Perennial	Herb, parasite, suffrutex
OROBANCHACEAE	Harveya speciosa Bernh.		Perennial Annual (occ.	Herb, parasite
OROBANCHACEAE	Striga bilabiata (Thunb.) Kuntze subsp. bilabiata	LC	perennial)	Herb, parasite
ONOBANCHACLAL			perennial	Bryophyte,
ORTHOTRICHACEAE	Cardotiella secunda (Müll.Hal.) Vitt		Perennial	epiphyte
				Bryophyte,
ORTHOTRICHACEAE	Macromitrium lebomboense Van Rooy		Perennial	epiphyte
				Geophyte, herb,
OSMUNDACEAE	Osmunda regalis L.	LC	Perennial	lithophyte
OXALIDACEAE	Oxalis bifurca Lodd. var. bifurca	LC	Perennial	Geophyte
				Climber, dwarf
PASSIFLORACEAE	Basananthe sandersonii (Harv.) W.J.de Wilde	LC	Perennial	shrub
PHYLLANTHACEAE	Antidesma venosum E.Mey. ex Tul.	LC	Perennial	Shrub, tree
PHYLLANTHACEAE	Bridelia micrantha (Hochst.) Baill.	LC	Perennial	Shrub, tree
PHYLLANTHACEAE	Phyllanthus glaucophyllus Sond.	LC	Perennial	Dwarf shrub, herb
PHYLLANTHACEAE	Phyllanthus myrtaceus Sond.	LC	Perennial	Shrub
PILOTRICHACEAE	Callicostella tristis (Müll.Hal.) Broth.		Perennial	Bryophyte,

EOH Coastal & Environmental Services

Family	Species	Threat status	Lifecycle	Growth forms
				epiphyte
PILOTRICHACEAE	Hookeriopsis utacamundiana (Mont.) Broth.		Perennial	Bryophyte, epiphyte
PIPERACEAE	Peperomia blanda (Jacq.) Kunth	LC	Perennial	Herb, succulent
PITTOSPORACEAE	Pittosporum viridiflorum Sims	LC	Perennial	Shrub, tree
PLANTAGINACEAE	Plantago longissima Decne.	LC	Perennial	Herb
POACEAE	Acroceras macrum Stapf	LC	Perennial	Graminoid
FUACLAL	Alloteropsis semialata (R.Br.) Hitchc. subsp. eckloniana (Nees) Gibbs		Ferennia	
POACEAE	Russ.	LC	Perennial	Graminoid
POACEAE	Andropogon eucomus Nees	LC	Perennial	Graminoid
POACEAE	Aristida junciformis Trin. & Rupr. subsp. junciformis	LC	Perennial	Graminoid
POACEAE	Arundinella nepalensis Trin.	LC	Perennial	Graminoid
POACEAE	Axonopus affinis Chase	Not Evaluated	Perennial	Graminoid
POACEAE	Brachiaria chusqueoides (Hack.) Clayton	LC	Annual	Graminoid
ΡΟΑϹΕΑΕ	Chloris pycnothrix Trin.	LC	Annual (occ. perennial)	Graminoid
POACEAE	Coelorachis capensis Stapf	LC	Perennial	Graminoid
POACEAE	Cymbopogon nardus (L.) Rendle	LC	Perennial	Graminoid
POACEAE	Cynodon dactylon (L.) Pers.	LC	Perennial	Graminoid
POACEAE	Dactylis glomerata L.	Not Evaluated	Perennial	Graminoid
POACEAE	Dactyloctenium australe Steud.	LC	Perennial	Graminoid
POACEAE	Digitaria diagonalis (Nees) Stapf var. diagonalis	LC	Perennial	Graminoid
POACEAE	Digitaria eriantha Steud.	LC	Perennial	Graminoid
POACEAE	Digitaria natalensis Stent	LC	Perennial	Graminoid
POACEAE	Digitaria setifolia Stapf	LC	Perennial	Graminoid
POACEAE	Diheteropogon amplectens (Nees) Clayton var. amplectens	LC	Perennial	Graminoid
POACEAE	Diheteropogon filifolius (Nees) Clayton	LC	Perennial	Graminoid
POACEAE	Ehrharta erecta Lam. var. natalensis Stapf	LC	Perennial	Graminoid
POACEAE	Ehrharta rehmannii Stapf subsp. rehmannii	LC	Perennial	Graminoid
POACEAE	Eleusine coracana (L.) Gaertn. subsp. africana (KennO'Byrne) Hilu &	LC	Annual	Graminoid

Family	Species	Threat status	Lifecycle	Growth forms
	de Wet			
POACEAE	Elionurus muticus (Spreng.) Kunth	LC	Perennial	Graminoid
POACEAE	Eragrostis acraea De Winter	LC	Perennial	Graminoid
POACEAE	Eragrostis capensis (Thunb.) Trin.	LC	Perennial	Graminoid
POACEAE	Eragrostis curvula (Schrad.) Nees	LC	Perennial	Graminoid
POACEAE	Eragrostis inamoena K.Schum.	LC	Perennial	Graminoid
POACEAE	Eragrostis racemosa (Thunb.) Steud.	LC	Perennial	Graminoid
POACEAE	Eriochrysis pallida Munro	LC	Perennial	Graminoid
POACEAE	Eulalia villosa (Thunb.) Nees	LC	Perennial	Graminoid
POACEAE	Harpochloa falx (L.f.) Kuntze	LC	Perennial	Graminoid
POACEAE	Helictotrichon hirtulum (Steud.) Schweick.	LC	Perennial	Graminoid
POACEAE	Hyparrhenia anamesa Clayton	LC	Perennial	Graminoid
POACEAE	Hyparrhenia filipendula (Hochst.) Stapf var. pilosa (Hochst.) Stapf	LC	Perennial	Graminoid
POACEAE	Imperata cylindrica (L.) Raeusch.	LC	Perennial	Graminoid
POACEAE	Ischaemum fasciculatum Brongn.	LC	Perennial	Graminoid
POACEAE	Koeleria capensis (Steud.) Nees	LC	Perennial	Graminoid
POACEAE	Loudetia simplex (Nees) C.E.Hubb.	LC	Perennial	Graminoid
POACEAE	Melinis nerviglumis (Franch.) Zizka	LC	Perennial	Graminoid
POACEAE	Microchloa caffra Nees	LC	Perennial	Graminoid
POACEAE	Miscanthus junceus (Stapf) Pilg.	LC	Perennial	Graminoid
POACEAE	Monocymbium ceresiiforme (Nees) Stapf	LC	Perennial	Graminoid
	Ohme letifelie I	Net Freihreted	Dananaial	Graminoid,
POACEAE	Olyra latifolia L.	Not Evaluated	Perennial	scrambler Graminoid,
POACEAE	Oplismenus hirtellus (L.) P.Beauv.	LC	Perennial	scrambler
POACEAE	Oplismenus undulatifolius (Ard.) Roem. & Schult.	LC	Perennial	Graminoid
POACEAE	Oxyrhachis gracillima (Baker) C.E.Hubb.	NT*	Perennial	Graminoid
-			Annual (occ.	Graminoid,
POACEAE	Panicum aequinerve Nees	LC	perennial)	scrambler
POACEAE	Panicum deustum Thunb.	LC	Perennial	Graminoid

Family	Species	Threat status	Lifecycle	Growth forms
POACEAE	Panicum dregeanum Nees	LC	Perennial	Graminoid
POACEAE	Panicum ecklonii Nees	LC	Perennial	Graminoid
POACEAE	Panicum maximum Jacq.	LC	Perennial	Graminoid
POACEAE	Panicum natalense Hochst.	LC	Perennial	Graminoid
POACEAE	Panicum parvifolium Lam.	LC	Perennial	Graminoid
POACEAE	Panicum repens L.	LC	Perennial	Graminoid
ΡΟΑϹΕΑΕ	Panicum subalbidum Kunth	LC	Annual (occ. perennial)	Graminoid
POACEAE	Paspalum dilatatum Poir.	Not Evaluated	Perennial	Graminoid
POACEAE	Paspalum scrobiculatum L.	LC	Perennial	Graminoid
POACEAE	Phragmites australis (Cav.) Steud.	LC	Perennial	Graminoid
			Annual (occ.	
POACEAE	Pseudechinolaena polystachya (Kunth) Stapf	LC	perennial)	Graminoid
POACEAE	Rendlia altera (Rendle) Chiov.	LC	Perennial	Graminoid
POACEAE	Rhytachne rottboellioides Desv.	LC	Perennial	Graminoid
POACEAE	Sacciolepis indica (L.) Chase	LC	Annual	Graminoid
POACEAE	Schizachyrium sanguineum (Retz.) Alston	LC	Perennial	Graminoid
POACEAE	Setaria megaphylla (Steud.) T.Durand & Schinz	LC	Perennial	Graminoid
POACEAE	Setaria sphacelata (Schumach.) Stapf & C.E.Hubb. ex M.B.Moss var. sericea (Stapf) Clayton	LC	Perennial	Graminoid
POACEAE	Setaria sphacelata (Schumach.) Stapf & C.E.Hubb. ex M.B.Moss var. sphacelata	LC	Perennial	Graminoid
POACEAE	Sporobolus centrifugus (Trin.) Nees	LC	Perennial	Graminoid
POACEAE	Sporobolus subtilis Kunth	LC	Perennial	Graminoid
POACEAE	Sporobolus subulatus Hack.	LC	Perennial	Graminoid
POACEAE	Sporobolus virginicus (L.) Kunth	LC	Perennial	Graminoid
POACEAE	Stenotaphrum secundatum (Walter) Kuntze	LC	Perennial	Graminoid
POACEAE	Themeda triandra Forssk.	LC	Perennial	Graminoid
POACEAE	Trachypogon spicatus (L.f.) Kuntze	LC	Perennial	Graminoid
POACEAE	Trichopteryx dregeana Nees	LC	Perennial	Graminoid

Family	Species	Threat status	Lifecycle	Growth forms
POACEAE	Tristachya leucothrix Trin. ex Nees	LC	Perennial	Graminoid
POACEAE	Urelytrum agropyroides (Hack.) Hack.	LC	Perennial	Graminoid
PODOCARPACEAE	Podocarpus henkelii Stapf ex Dallim. & A.B.Jacks.	LC	Perennial	Tree
PODOCARPACEAE	Podocarpus latifolius (Thunb.) R.Br. ex Mirb.	LC	Perennial	Tree
POLYGALACEAE	Muraltia lancifolia Harv.	LC	Perennial	Dwarf shrub
POLYGALACEAE	Polygala capillaris E.Mey. ex Harv. subsp. capillaris	LC	Annual	Herb
POLYGALACEAE	Polygala fruticosa P.J.Bergius	LC	Perennial	Dwarf shrub, shrub
POLYGALACEAE	Polygala gazensis Baker f.	LC	Perennial	Shrub, tree
POLYGALACEAE	Polygala gracilenta Burtt Davy	LC	Perennial	Herb
POLYGALACEAE	Polygala hispida Burch. ex DC.	LC	Perennial	Dwarf shrub, herb
POLYGALACEAE	Polygala hottentotta C.Presl	LC	Perennial	Dwarf shrub, herb
POLYGALACEAE	Polygala houtboshiana Chodat	LC	Perennial	Herb
POLYGALACEAE	Polygala myrtifolia L. var. myrtifolia	LC	Perennial	Shrub
POLYGALACEAE	Polygala producta N.E.Br.	LC	Perennial	Dwarf shrub, herb
POLYGALACEAE	Polygala refracta DC.	LC	Annual	Herb
POLYGALACEAE	Polygala serpentaria Eckl. & Zeyh.	LC	Perennial	Herb
POLYGALACEAE	Polygala transvaalensis Chodat subsp. transvaalensis	LC	Perennial	Herb
POLYGONACEAE	Oxygonum dregeanum Meisn. subsp. dregeanum	LC	Perennial	Herb
POLYPODIACEAE	Microgramma mauritiana (Willd.) Tardieu	LC	Perennial	Epiphyte, herb, lithophyte
POLYPODIACEAE	Microsorum punctatum (L.) Copel.	LC	Perennial	Epiphyte, herb, lithophyte
POLYPODIACEAE	Microsorum scolopendria (Burm.f.) Copel.	LC	Perennial	Geophyte, herb, lithophyte
POLYPODIACEAE	Pyrrosia africana (Kunze) F.Ballard	LC	Perennial	Epiphyte, herb, lithophyte
POTTIACEAE	Barbula bolleana (Müll.Hal.) Broth.		Perennial	Bryophyte
POTTIACEAE	Hypodontium dregei (Hornsch.) Müll.Hal.		Perennial	Bryophyte, epiphyte
POTTIACEAE	Hypodontium pomiforme (Hook.) Müll.Hal.		Perennial	Bryophyte, epiphyte

EOH Coastal & Environmental Services

Family	Species	Threat status	Lifecycle	Growth forms
POTTIACEAE	Trichostomum brachydontium Bruch		Perennial	Bryophyte
				Herb, hydrophyte,
PRIONIACEAE	Prionium serratum (L.f.) Drège ex E.Mey.	Declining	Perennial	hyperhydate
		Not Evaluated; PNCO		
PROTEACEAE	Hakea sericea Schrad. & J.C.Wendl.	(Protected)	Perennial	Shrub
PROTEACEAE	Leucadendron pondoense A.E.van Wyk	VU; PNCO (Protected)	Perennial	Shrub, tree
	Leucadendron spissifolium (Salisb. ex Knight) I.Williams subsp.			
PROTEACEAE	natalense (Thode & Gilg) I.Williams	NT; PNCO (Protected)	Perennial	Dwarf shrub
	Leucadendron spissifolium (Salisb. ex Knight) I.Williams subsp.		Denemial	Duranfahmuh
PROTEACEAE	oribinum I.Williams	VU; PNCO (Protected)	Perennial	Dwarf shrub
PROTEACEAE	Leucospermum innovans Rourke	EN; PNCO (Protected)	Perennial	Shrub
PROTEACEAE	Protea caffra Meisn. subsp. caffra	LC; PNCO (Protected)	Perennial	Shrub, tree
PROTEACEAE	Protea simplex E.Phillips	LC; PNCO (Protected)	Perennial	Dwarf shrub, shrub
			D	Epiphyte, herb,
PSILOTACEAE	Psilotum nudum (L.) P.Beauv.	LC	Perennial	lithophyte
PTYCHOMITRIACEAE	Ptychomitrium crispatum (Hedw.) A.Jaeger		Perennial	Bryophyte
PUTRANJIVACEAE	Drypetes arguta (Müll.Arg.) Hutch.	LC	Perennial	Tree
PUTRANJIVACEAE	Drypetes gerrardii Hutch. var. gerrardii	LC	Perennial	Tree
RACOPILACEAE	Racopilum capense Müll.Hal. ex Broth.		Perennial	Bryophyte, epiphyte
RANUNCULACEAE	Ranunculus multifidus Forssk.		Perennial	Herb
			[No lifecycle	[No lifeform
RESTIONACEAE	Restio paniculatus Rottb.	LC	defined]	defined]
RHAMNACEAE	Colubrina nicholsonii A.E.van Wyk & Schrire	VU	Perennial	Shrub, tree
RHAMNACEAE	Phylica paniculata Willd.	LC	Perennial	Shrub, tree
RHAMNACEAE	Scutia myrtina (Burm.f.) Kurz	LC	Perennial	Shrub, tree
RHIZOPHORACEAE	Cassipourea gummiflua Tul. var. verticillata (N.E.Br.) J.Lewis	VU*	Perennial	Tree
RHYNCHOCALYCACEAE	Rhynchocalyx lawsonioides Oliv.	NT	Perennial	Tree
ROSACEAE	Cliffortia odorata L.f.	LC	Perennial	Shrub
ROSACEAE	Cliffortia serpyllifolia Cham. & Schltdl.	LC	Perennial	Shrub
RUBIACEAE	Alberta magna E.Mey.	NT	Perennial	Tree

Family	Species	Threat status	Lifecycle	Growth forms
RUBIACEAE	Anthospermum galpinii Schltr.	LC	Perennial	Shrub
RUBIACEAE	Anthospermum herbaceum L.f.	LC	Perennial	Herb
RUBIACEAE	Anthospermum hispidulum E.Mey. ex Sond.	LC	Perennial	Dwarf shrub
RUBIACEAE	Burchellia bubalina (L.f.) Sims	LC	Perennial	Shrub, tree
RUBIACEAE	Canthium inerme (L.f.) Kuntze	LC	Perennial	Shrub, tree
RUBIACEAE	Canthium vanwykii Tilney & Kok	NT	Perennial	Shrub
RUBIACEAE	Conostomium natalense (Hochst.) Bremek. var. glabrum Bremek.	LC	Perennial	Herb
RUBIACEAE	Gardenia thunbergia L.f.	LC	Perennial	Shrub, tree
RUBIACEAE	Hyperacanthus amoenus (Sims) Bridson	LC	Perennial	Shrub
RUBIACEAE	Keetia gueinzii (Sond.) Bridson	LC	Perennial	Climber, shrub, tree
RUBIACEAE	Mitriostigma axillare Hochst.	LC	Perennial	Shrub, tree
RUBIACEAE	Oldenlandia affinis (Roem. & Schult.) DC. subsp. fugax (Vatke) Verdc.	LC	Perennial	Herb
RUBIACEAE	Oldenlandia cephalotes (Hochst.) Kuntze	LC	Perennial	Herb
RUBIACEAE	Oldenlandia herbacea (L.) Roxb. var. herbacea	LC	Annual (occ. perennial)	Herb
RUBIACEAE	Oldenlandia rosulata K.Schum. var. rosulata	LC	Annual	Herb
RUBIACEAE	Oldenlandia rupicola (Sond.) Kuntze var. rupicola	LC	Perennial	Herb
RUBIACEAE	Oldenlandia tenella (Hochst.) Kuntze	LC	Perennial	Herb
RUBIACEAE	Pavetta bowkeri Harv.	LC	Perennial	Shrub
RUBIACEAE	Pavetta gracilifolia Bremek.	LC	Perennial	Shrub
RUBIACEAE	Pavetta inandensis Bremek.	LC	Perennial	Shrub, tree
RUBIACEAE	Pavetta revoluta Hochst.	LC	Perennial	Shrub, tree
RUBIACEAE	Pentanisia angustifolia (Hochst.) Hochst.	LC	Perennial	Herb
	Pentanisia prunelloides (Klotzsch ex Eckl. & Zeyh.) Walp. subsp.			
RUBIACEAE	latifolia (Hochst.) Verdc.	LC	Perennial	Herb
RUBIACEAE	Psychotria capensis (Eckl.) Vatke subsp. capensis var. capensis	LC	Perennial	Shrub, tree
RUBIACEAE	Psydrax obovata (Eckl. & Zeyh.) Bridson subsp. obovata	LC	Perennial	Tree
RUBIACEAE	Rothmannia globosa (Hochst.) Keay	LC	Perennial	Tree
RUBIACEAE	Spermacoce natalensis Hochst.	LC	Perennial	Herb

Family	Species	Threat status	Lifecycle	Growth forms
RUBIACEAE	Tarenna pavettoides (Harv.) Sim subsp. pavettoides	LC	Perennial	Shrub, tree
RUBIACEAE	Tricalysia africana (Sim) Robbr.	EN	Perennial	Shrub, tree
RUBIACEAE	Tricalysia capensis (Meisn. ex Hochst.) Sim var. capensis	LC	Perennial	Shrub, tree
RUBIACEAE	Tricalysia lanceolata (Sond.) Burtt Davy	LC	Perennial	Shrub, tree
RUTACEAE	Agathosma ovata (Thunb.) Pillans	LC	Perennial	Dwarf shrub, shrub
RUTACEAE	Clausena anisata (Willd.) Hook.f. ex Benth. var. anisata	LC	Perennial	Shrub, tree
SALICACEAE	Pseudoscolopia polyantha Gilg	NT	Perennial	Shrub, tree
SALICACEAE	Trimeria grandifolia (Hochst.) Warb. subsp. grandifolia	LC	Perennial	Shrub, tree
SANTALACEAE	Osyridicarpos schimperianus (Hochst. ex A.Rich.) A.DC.	LC	Perennial	Shrub
SANTALACEAE	Osyris compressa (P.J.Bergius) A.DC.	LC	Perennial	Shrub
SANTALACEAE	Thesium acutissimum A.DC.	LC	Perennial	Herb, parasite, shrub
SANTALACEAE	Thesium asterias A.W.Hill	LC	Perennial	Dwarf shrub
SANTALACEAE	Thesium natalense Sond.	LC	Perennial	Herb, parasite
SANTALACEAE	Thesium pallidum A.DC.	LC	Perennial	Herb, parasite, shrub
SAPINDACEAE	Allophylus natalensis (Sond.) De Winter	LC	Perennial	Shrub, tree
SAPOTACEAE	Mimusops caffra E.Mey. ex A.DC.	LC	Perennial	Shrub, tree
SAPOTACEAE	Mimusops obovata Nees ex Sond.	LC	Perennial	Shrub, tree
SAPOTACEAE	Sideroxylon inerme L. subsp. inerme	LC	Perennial	Shrub, tree
SCHIZAEACEAE	Schizaea pectinata (L.) Sw.	LC	Perennial	Geophyte, herb, lithophyte
SCROPHULARIACEAE	Anastrabe integerrima E.Mey. ex Benth.	LC	Perennial	Scrambler, shrub, tree
SCROPHULARIACEAE	Dermatobotrys saundersii Bolus ex Oliv.	LC	Perennial	Dwarf shrub, epiphyte, shrub
SCROPHULARIACEAE	Diascia racemulosa Benth.	LC; PNCO (Protected)	Annual	Herb
SCROPHULARIACEAE	Hebenstretia dura Choisy	LC	Perennial	Dwarf shrub, shrub
SCROPHULARIACEAE	Nemesia denticulata (Benth.) Grant ex Fourc.	LC	Perennial	Herb
SCROPHULARIACEAE	Selago peduncularis E.Mey.	LC	Perennial	Herb
SCROPHULARIACEAE	Teedia lucida (Sol.) Rudolphi	LC	Perennial	Dwarf shrub, herb,

EOH Coastal & Environmental Services

R63 Fort Beaefort to Alice

Family	Species	Threat status	Lifecycle	Growth forms
			(occ. annual)	shrub
SCROPHULARIACEAE	Zaluzianskya angustifolia Hilliard & B.L.Burtt	LC	Perennial	Herb
SCROPHULARIACEAE	Zaluzianskya elongata Hilliard & B.L.Burtt	LC	Perennial	Herb
SELAGINELLACEAE	Selaginella dregei (C.Presl) Hieron.	LC	Perennial	Geophyte, herb, lithophyte
SINOPTERIDACEAE	Cheilanthes viridis (Forssk.) Sw. var. glauca (Sim) Schelpe & N.C.Anthony	LC	Perennial	Geophyte, herb, lithophyte
SINOPTERIDACEAE	Cheilanthes viridis (Forssk.) Sw. var. macrophylla (Kunze) Schelpe & N.C.Anthony	LC	Perennial	Geophyte, herb
SINOPTERIDACEAE	Cheilanthes viridis (Forssk.) Sw. var. viridis	LC	Perennial	Geophyte, herb, lithophyte
SINOPTERIDACEAE	Pellaea calomelanos (Sw.) Link var. calomelanos	LC	Perennial	Geophyte, herb, lithophyte
SMILACACEAE	Smilax anceps Willd.	LC	Perennial	Climber, shrub
SPHAGNACEAE	Sphagnum truncatum Hornsch.		Perennial	Bryophyte, hydrophyte
STANGERIACEAE	Stangeria eriopus (Kunze) Baill.	VU; NEMBA (Vulnerable)	Perennial	Geophyte, herb
STEREOPHYLLACEAE	Stereophyllum radiculosum (Hook.) Mitt.		Perennial	Bryophyte, epiphyte
THELYPTERIDACEAE	Amauropelta bergiana (Schltdl.) Holttum var. bergiana	LC	Perennial	Geophyte, herb, lithophyte
THELYPTERIDACEAE	Cyclosorus interruptus (Willd.) H.Itô	LC	Perennial	Herb, hydrophyte
THEOPHRASTACEAE	Samolus porosus (L.f.) Thunb.	LC	Perennial	Herb, hydrophyte
THYMELAEACEAE	Englerodaphne ovalifolia (Meisn.) E.Phillips	LC	Perennial	Shrub
THYMELAEACEAE	Gnidia anthylloides (L.f.) Gilg	LC	Perennial	Dwarf shrub, shrub
THYMELAEACEAE	Gnidia kraussiana Meisn. var. kraussiana	LC	Perennial	Dwarf shrub, shrub
THYMELAEACEAE	Gnidia myrtifolia C.H.Wright	LC	Perennial	Dwarf shrub, herb
THYMELAEACEAE	Gnidia nodiflora Meisn.	LC	Perennial	Dwarf shrub, shrub
THYMELAEACEAE	Gnidia styphelioides Meisn.	LC	Perennial	Dwarf shrub, shrub
THYMELAEACEAE	Gnidia wilmsii (C.H.Wright) Engl.	LC	Perennial	Shrub
THYMELAEACEAE	Gnidia woodii C.H.Wright	LC	Perennial	Dwarf shrub

Family	Species	Threat status	Lifecycle	Growth forms
			[No lifecycle	[No lifeform
THYMELAEACEAE	Passerina montivaga C.L.Bredenkamp & A.E.van Wyk	LC	defined]	defined]
THYMELAEACEAE	Passerina rigida Wikstr.	LC	Perennial	Dwarf shrub, shrub
THYMELAEACEAE	Peddiea africana Harv.	LC	Perennial	Shrub, tree
THYMELAEACEAE	Struthiola pondoensis Gilg ex C.H.Wright	LC	Perennial	Shrub
VERBENACEAE	Phyla nodiflora (L.) Greene var. nodiflora	Not Evaluated	Perennial	Herb
VIOLACEAE	Hybanthus enneaspermus (L.) F.Muell. var. enneaspermus	Not Evaluated	Perennial	Herb
	Rinorea angustifolia (Thouars) Baill. subsp. natalensis (Engl.) Grey-			
VIOLACEAE	Wilson	LC	Perennial	Shrub, tree
VITACEAE	Cissus fragilis E.Mey. ex Kunth	LC	Perennial	Climber
VITACEAE	Cyphostemma hypoleucum (Harv.) Desc. ex Wild & R.B.Drumm.	LC	Perennial	Climber, succulent
VITACEAE	Rhoicissus digitata (L.f.) Gilg & M.Brandt	LC	Perennial	Climber
	Rhoicissus tridentata (L.f.) Wild & R.B.Drumm. subsp. cuneifolia			
VITACEAE	(Eckl. & Zeyh.) Urton	Not Evaluated	Perennial	Climber
VITACEAE	Rhoicissus tridentata (L.f.) Wild & R.B.Drumm. subsp. tridentata	Not Evaluated	Perennial	Shrub
VITTARIACEAE	Vittaria isoetifolia Bory	LC	Perennial	Epiphyte, herb
				Helophyte, herb,
XYRIDACEAE	Xyris natalensis L.A.Nilsson	LC	Perennial	hydrophyte
ZAMIACEAE	Encephalartos altensteinii Lehm.	VU; NEMBA (Vulnerable)	Perennial	Tree
				Dwarf shrub,
ZAMIACEAE	Encephalartos villosus Lem.	LC; NEMBA (Protected)	Perennial	geophyte, shrub