Eskom Holdings Limited Eskom Transmission Division

PROPOSED ESTABLISHMENT OF THE ANDERSON-DINALEDI 400 kV TRANSMISSION LINE BETWEEN THE PROPOSED NEW ANDERSON SUBSTATION (BROEDERSTROOM) AND THE DINALEDI SUBSTATION (BRITS)







FLORA AND FAUNA ASSESSMENT







September 2012



ENVIRONMENTAL AND SOCIAL CONSULTANTS

P.O. BOX 1673 SUNNINGHILL

2157

147 Bram Fischer Drive

Phone: (011) 781 1730 Fax: (011) 781 1731

FERNDALE Randburg

Email: info@nemai.co.za

Copyright Nemai Consulting 2012

EXECUTIVE SUMMARY

Flora and Fauna surveys were carried out in October 2010, February 2011 and August 2012 to determine the impacts of the proposed construction of a new 400kV Transmission Line as part of Eskom Holdings Limited Tshwane Strengthening Scheme Project. The proposed transmission line will be constructed in Madibeng Local Municipality (North West) and the City of Tshwane Local Municipality (Gauteng). During the field surveys, it was observed that the majority of the survey area (with the exception of Magaliesberg Protected Natural Environment (MPNE)) had been transformed through agriculture, formal settlements and other forms of infrastructure development, such as powerlines, roads and Telkom lines. The three alternative routes incorporate habitat units that would support a variety of both floral and faunal biodiversity, particularly along the MPNE and riparian habitats.

According to North West State of Environment Report, the North West Province encloses. the Grassland Biome and the Savanna Biome. The study area falls within the following vegetation types: Andesite Mountain Bushveld; Gauteng Shale Mountain Bushveld; Gold Reef Mountain Bushveld; Marikana Thornveld; Moot Plains Bushveld and Norite Koppies Bushveld. Magaliesberg Pretoria Mountain Bushveld, Marikana Bushveld and Witwatersberg Pretoria Mountain Bushveld are listed as threatened terrestrial ecosystems occurring on site.

The proposed transmission lines will traverse the Magaliesberg mountain range, which is a unique mountain range of great ecological, geological and cultural importance and value. In order to preserve this unique area, a section of the Magaliesberg was proclaimed a Protected Natural Environment (PNE) in Administrator's Notice 126 of 4 May 1994 in accordance with section 16 of the Environment Conservation Act, 1989 (Act 73 of 1989). The two provincial departments responsible for controlling and managing the MPNE are the North West Department of Agriculture, Conservation and Environment (NW-DACE) and Gauteng Department of Agriculture, and Rural development (GDARD).

Two Red Data plant species, *Hypoxis hemerocallidea* (Star-flower or African potato) and *Boophane disticha* (Sore-eye flower) were observed in abundance on the study site. These species are listed as Declining and will have to be relocated to another area of the same habitat during construction. GDARD has developed a Plant and Rescue Policy which deals specifically with the management of Orange listed species and medicinal plants and this policy should be adopted during the construction of the transmission line. Exotic plant



species *Melia azedarach* (Syringa trees), *Lantana camara* (Common lantana) and *Solanum mauritianum* (Bugweed) were common at the site. Invader and weed species must be controlled to prevent further infestation and it is recommended that all individuals of the invader species be eradicated.

According to National Forests Act 1998 (Act No 84 of 1998), the protected trees that have a geographical distribution that includes the study site are Acacia erioloba, Boscia albitrunca, Combretum imberbe, Pittosporum viridiflorum, Prunus africana and Sclerocarya birrea subsp caffra. Only one protected tree was recorded (Sclerocarya birrea subsp caffra). Under the Act, "No person may (a) cut, disturb, damage, destroy or remove any protected tree; or (b) collect, remove, transport, export, purchase, sell, donate or in any other manner acquire or dispose of any protected tree, except under a license granted by the Minister." The Act does not distinguish between dead and live trees, and so removal of dead wood is also against the law.

Mammals are sensitive to disturbances and habitat destruction and degradation. As such more mammal species would occur on or near the MPNE than near the residential areas. Thirteen mammals were recorded in the study area and records of certain species including Black-backed Jackal and Honey Badger were based on anecdotal information provided by the land owners of affected properties. No sensitive or endangered mammals were visually recorded during the site visits.

In terms of avifauna, the study area falls within the Magaliesberg and Witwatersberg (ZA018) Important Bird Area (IBA). IBAs form a network of sites, at a biogeographic scale, which are critical for the long-term viability of naturally occurring bird populations. The MPNE provides a suitable habitat for Red data bird species that are known to occur in the area. Cape Vultures and eagles are known to occur in the MPNE.

Of the three proposed routes, the Eastern route is regarded as the route alternative that would pose the greatest threat to the overall biodiversity of the area during construction of the proposed transmission line. This route as it traverses sensitive areas such as MPNE, and the number of Orange Listed plant species recorded on this route were higher than the other route alternatives. The preferred route, in terms of fauna and flora sensitivity, is the Western Route-Western deviation, as most parts of the route are along a main road near an existing powerline. These sections are considered less sensitive in terms of biodiversity compared to the other alternative routes.



TABLE OF CONTENTS

EXECU	ITIVE SUMMARY	İİ
TABLE	OF CONTENTS	ii
LIST O	F FIGURES	iii
LIST O	F TABLES	iv
APPEN	DICES	iv
QUALIT	TY VERIFICATION	V
1. IN7	FRODUCTION	
1.1.	. ,	
	LEVANT LEGISLATION AND GUIDELINES	
	UDY AREA	
	SCRIPTIONS OF ROUTE ALTERNATIVES	
Eas	stern Route Alternative	12
	stern Route Alternative Deviation	
Ce	ntral Route Alternative	14
We	estern Route Alternative	14
We	estern Route Alternative – Deviation 1 (Western Deviation)	16
We	estern Route Alternative – Deviation 2 (Eastern Deviation)	16
We	estern Route Alternative – Deviation 3 (Southern Deviation)	17
5. LIN	/IITATIONS	17
6. VE	LD TYPE DESCRIPTION	18
6.1	Andesite Mountain Bushveld	20
6.2	Gauteng Shale Mountain Bushveld	20
6.3	Gold Reef Mountain Bushveld	21
6.4	Marikana Thornveld	21
6.5	Moot Plains Bushveld	22
6.6	Norite Koppies Bushveld	22
7. DE	SCRIPTION OF CBA'S FOR THE NORTH WEST PROVINCE	23
8. DE	SCRIPTION OF CBA'S FOR THE GAUTENG PROVINCE	25
9. PR	OTECTED AREA	25
10. 7	THREATENED TERRESTRIAL ECOSYSTEMS	26
10.1	Witwatersberg Pretoria Mountain Bushveld (GP10)	28
10.2	Marikana Thornveld (SVcb6)	28
10.3	Magaliesberg Pretoria Mountain Bushveld (GP6)	28



11. METHODOLOGY	29
11.1 Flora	
11.2 Mammals	
11.3 Avifauna	
12. RESULTS AND DISCUSSIONS	
12.1 Flora	
12.1.1 Protected trees	
12.1.2 Desktop study results	34
12.1.3 Plant communities recorded in the study area	35
12.1.4 Medicinal plants and Red Data Listed plant species	44
12.1.5 Habitat available for species of conservation importance	45
12.2 Fauna	47
12.2.1 Mammals	47
12.2.2 Avifauna	50
13. ECOLOGICAL SENSITIVITY ANALYSIS OF THE STUDY AREA	60
14. ENVIRONMENTAL IMPACT ASSESSMENT	64
14.1 Methodology	64
15. CONCLUSION	82
16. REFERENCES	84

LIST OF FIGURES

Figure 1. Locality Map	9
Figure 2. Gauteng Ridges in relation to the proposed transmission line	. 11
Figure 3. North West hills and ridges (in blue) in relation to the proposed transmission line	
Figure 4. Biome in the study area	. 18
Figure 5. Vegetation units found in the study area	. 19
Figure 6. North West Critical Biodiversity Area (CBA 1 in blue and CBA 2 in red) in relation	n to
he study areahe study area	. 25
Figure 7. Gauteng Critical Biodiversity Area in relation to the study area	. 25
Figure 8. Protected Areas in the study area	. 26
Figure 9. Threatened Terrestrial Ecosystems in the proposed transmission line	. 27
Figure 10. Sherman traps used for small mammals such as rats and mice	. 32
Figure 11. Marula tree recorded along the proposed routes	. 34
Figure 12. Alien invasive plant species recorded along the proposed routes	. 41
Figure 13. Hypoxis hemerocallidea recorded along the proposed routes	. 45
Figure 14. Blesbok observed in Western route-West Alternative	. 50
Figure 15. Magaliesberg and Witwatersberg (ZA018) Important Bird Area (IBA)	. 51
Figure 16. Ostrich recorded on eastern route alternative	. 55
Figure 17. Patches of remaining natural grasslands	. 58
Figure 18. Acacia trees provide habitats for bird species	. 59



Figure 19. Black-shouldered kite was observed in the eastern alternative route	59
Figure 20. Moganwe River provides habitats for water-dependent bird species	60
Figure 21. Proposed transmission line routes in relation to Protected Areas and IBA	61
Figure 22. Proposed transmission line routes in relation to threatened terrestrial ecosyst	tems
	62
Figure 23. Proposed transmission line routes in relation to ridges in Gauteng province	62
Figure 24. Proposed transmission line routes in relation to ridges in Gauteng province	63
Figure 25. Proposed transmission line routes in relation to rivers and wetlands	63
Figure 26. Proposed transmission line routes in relation to species of conserva-	ation
importance	64

LIST OF TABLES

Table 1. Four classes of ridges in Gauteng Province and the percentage of trans	sformation 10
Table 2. Vegetation types found in the study area with associated lan	idscape and
conservation status	
Table 3: A framework for linking spatial planning categories (CBAs) to land-use	planning and
decision-making guidelines based on a set of high-level land biodiversity	management
objectives. Adapted from the guideline for bioregional plans (Anon, 2008)	23
Table 4. Classification of grasses (van Oudtshoorn, 1999).	
Table 5. Red data plant species recorded in grid cells 2527DB and 2527DD	
Table 6. Definitions of Red Data status (Raimondo et al. 1999)	35
Table 7. Plant species recorded in Eastern Route Alternative and Eastern Route	te Alternative
Deviation	
Table 8. Plant species recorded in Central Route Alternative	
Table 9. Plant species recorded in Western Route Alternative, Deviations Wes	tern, Eastern
and Southern	41
Table 10. Red and Orange Listed plant species (amended January 2009) and	their targets
used in C-Plan 3 (Pfab & Victor, 2002)	
Table 11. Red Data Mammal Species recorded in the MPNE (Hokka, 2006)	
Table 12. Large mammals which could be found on the study area, recorded f	
and 2527DD (Virtual Museum of African Mammals)	
Table 13. Mammals recorded on the proposed transmission lines.	
Table 14. Red Data species list recorded in grid cells 2527DB and 2527DD	
Table 15. Bird species recorded in the study area	
Table 16. Recommended mitigation measures with significance rating befo	
mitigation for the transmission lines.	66

APPENDICES



Proposed establishment of the Anderson-Dinaledi 400 kV transmission line between the proposed new anderson substation (Broederstroom) and the Dinaledi substation (Brits)

QUALITY VERIFICATION

Verification	Name	Qualification	Professional registration
Author	Mr. Ronald Phamphe	M.Sc. (Botany)	Professional Member of South African Institute of Ecologists and Environmental Scientists Candidate Natural Scientist: South African Council for Natural Scientific Professions Professional Member: South African Association of Botanists.
Reviewed By:	Ms. Helen Place	PhD (Ecology)	



1. INTRODUCTION

Eskom Holdings Limited is proposing the construction of a new 400kV Transmission Line, and a proposed new 400kV Substation as part of their Tshwane Strengthening Scheme Project. The proposed transmission line will be approximately 40km in length and will run between the proposed new Anderson Substation to the existing Dinaledi Substation which is located approximately 8km North East of Brits. The proposed transmission line will be constructed in two Municipal Areas: Madibeng Local Municipality (North West) and the City of Tshwane Local Municipality (Gauteng).

Nemai Consulting was appointed by Eskom as the independent Environmental Assessment Practitioner (EAP) to undertake Environmental Impact Assessment for the proposed transmission lines. Flora and Fauna surveys were carried out to determine the impacts of the proposed transmission line on the receiving environment. The objective of the Flora and Fauna assessment was to identify sensitive species and their habitats in three proposed alternative routes. The current ecological status and conservation priority of vegetation on the sites were assessed. Potential faunal habitats were assessed in the study area and all mammals and birds found occurring on sites were recorded. Red Data species that are known to occur on sites were also investigated.

The North West Province covers approximately 11,632,000 ha (North West Province State of the Environment Report, 2003). Land use in the North West Province mainly comprises of agriculture, mining, conservation, industrial, commercial, recreational and residential uses. The study area for the proposed transmission line route alternatives is mainly used for agriculture, conservation and tourism, commercial, recreational and residential purposes as well as some vacant land that is not being used at present.

The proposed transmission lines will traverse through the Magaliesberg mountain range, which is a unique mountain range of great ecological, geological and cultural importance and value. In order to preserve this uniqueness of the mountain, a section of the Magaliesberg was proclaimed a Protected Natural Environment (PNE) in Administrator's Notice 126 of 4 May 1994 in accordance with section 16 of the Environment Conservation Act, 1989 (Act 73 of 1989). The two provincial departments responsible for controlling and managing the Magaliesberg Protected Natural Environment (MPNE) are the North West Department of Agriculture, Conservation and Environment (NW-DACE) and Gauteng Department of Agriculture, and Rural development (GDARD).



The study area falls within the Magaliesberg & Witwatersberg Important Bird Area (ZA018) (Barnes, 1998). Important Bird Areas (IBAs) are considered key areas of bird conservation and require protection against unlawful developments and unsustainable development.

This document reports on the findings of field surveys that were undertaken in October 2010, February 2011 and August 2012.

1.1. Objectives of the survey

- To apply relevant literature to determine the diversity and eco-status of the plants, mammals, and birds at the three proposed alternative sites;
- To carry out field surveys to gain an indication of the diversity and eco-status of the above-mentioned taxa which inhabit the proposed study area, as well as the presence of unique habitats that might need further investigation or protection;
- To assess the current habitat and conservation status of plant and animal species in the study sites;
- To comment on ecological sensitive species/areas;
- To assess the possible impacts of the proposed project on these taxa and/or habitats:
- To list the species on site and to recommend necessary mitigation measures in case of occurrence of endangered, vulnerable or rare species or any species of conservation importance;
- To recommend any suitable buffer zones; and
- To provide management recommendations to mitigate negative and enhance positive impacts of the proposed Anderson-Dinaledi transmission lines.

2. RELEVANT LEGISLATION AND GUIDELINES

The following pieces of legislation are relevant to this project.

- Nature Conservation Ordinance, Ordinance 19 of 1974;
- National Parks Act, 1976 (Act 57 of 1976);
- Conservation of Agricultural Resources Act (Act 43 of 1983);
- Environment and Conservation Act (Act 73 of 1989);
- The Constitution, 1996 (Act 108 of 1996) Section 24;
- The white paper on the Conservation and Sustainable Use of South Africa's Biological Diversity (1997);

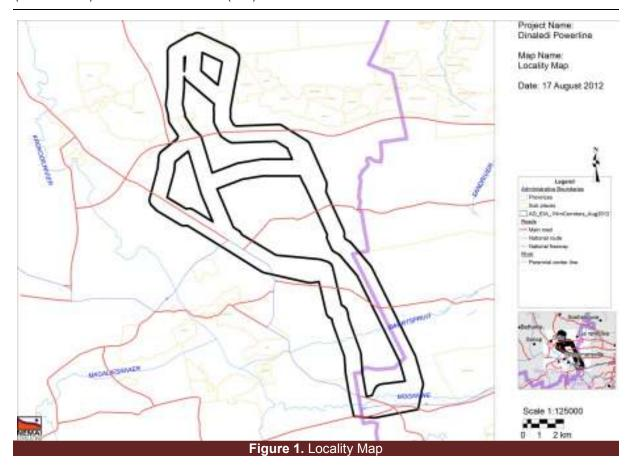


- National Environmental Management Act (Act 107 of 1998);
- National Forests Act (Act No 84 of 1998);
- National Veld and Forest Fire Act (Act 101 of 1998);
- National Environmental Management: Protected Areas Act (Act No 57 of 2003);
- GDARD Plant Rescue Scheme 2006, (amended 2008);
- GDARD Ridge Guidelines September 2001 (as reviewed and updated in January 2004 and April 2006);
- North West Province Biodiversity Conservation Assessment Technical Report Version 1.2 (2009);
- GDARD Minimum Requirements for Biodiversity Assessments (2009);
- Gauteng Conservation Plan version 3.3; and
- National Environmental Management Biodiversity Act (Act 10 of 2004).

3. STUDY AREA

The proposed transmission line will be approximately 40km in length. It will run between the proposed new Anderson Substation to the existing Dinaledi Substation. The Dinaledi Substation is located on Portion 843 of the Farm Roodekopjes of Zwartkopjes 427 JQ, which is located approximately 8km North East of Brits. Three alternative powerline routes have been identified (refer to the locality map, **Figure 1**). A 1km area has been placed around each alternative route, to form the study area/corridor. The proposed transmission lines are situated within the 2527DB and 2527DD quarter degree grid cells (q.d.g.c) within the Gauteng and North West Provinces.





The majority of the proposed transmission alternative routes incorporate an area that forms part of the Magaliesberg rocky ridge system that runs roughly in an east-west direction. The quartzite ridges of Gauteng are one of the most important natural assets in the northern provinces of South Africa. These ridges support a wide diversity of fauna and flora species, some of which are on the Red Data List, rare or endemic. Various other important ecological functions are fulfilled by ridges, particularly important is the recharging of groundwater. Wetlands and rivers along the ridges act as migratory corridors for mobile faunal species and provide essential habitat for pollinators. The ridges also provide a socio-cultural function in that they provide aesthetically pleasing environments that are valued by residents, tourists and recreational users (Pfab, 2001).

Ridges are specialized by high spatial heterogeneity due to the range of differing aspects (north, south, east, west and variations thereof), slopes and altitudes resulting in differing soil characteristics (e.g. depth, moisture, temperature, drainage, nutrient content), light and hydrological conditions (Samways & Hatton, 2000). Moist cool aspects are more conducive to leaching of nutrients than warmer drier slopes (Lowrey & Wright, 1987). Variations in aspect, soil drainage (Burnett *et al.*, 1998) and elevation/altitude (Primack, 1995) have been



found to be especially important predictors of biodiversity. All ridges in Gauteng have been classified into four classes (**Table 1**) based on the percentage of the ridge that has been transformed (mainly through urbanization) using the 1994 CSIR/ARC Landcover data. The study area falls within Class 2 of the Gauteng ridges (Gauteng C-Plan 3.3), as indicated in **Figure 2**.

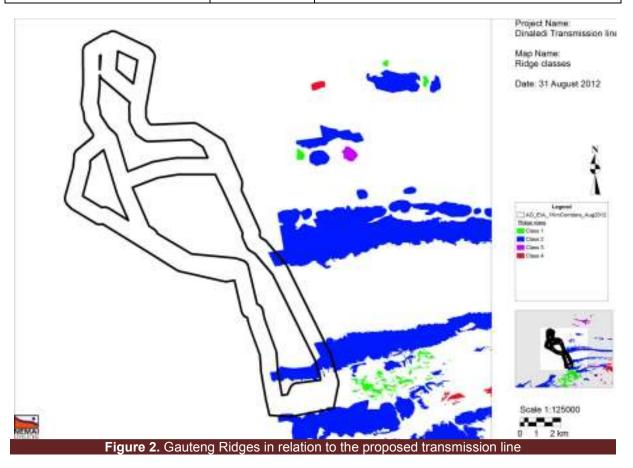
Table 1. Four classes of ridges in Gauteng Province and the percentage of transformation

Ridge type	% of Gauteng ridges	Policy
Class 1 (0-5% transformed) includes Suikerbosrand & parts of Magaliesberg	51%	 (a) The consolidation of properties on Class 1 ridges is supported. (b) Further development activities and subdivisions will not be permitted on Class 1 ridges. Only low impact activities with an ecological footprint of 5% or less will be permitted in the 200 metre buffer zone of the ridge.
Class 2 (5-35% transformed) includes parts of Magaliesberg, World Heritage site, Klipriviersberg, Bronberg, Skurweberg	28%	 (a) The consolidation of properties on Class 2 ridges is supported. (b) The subdivision of property on Class 2 ridges will not be permitted. Development activities and uses that have a high environmental impact on a Class 2 ridge will not be permitted. (d) Low impact development activities, such as tourism facilities, which comprise of an ecological footprint of 5% or less of the property, may be permitted. (The ecological footprint includes all areas directly impacted on by a development activity, including all paved surfaces, landscaping, and property access and service provision). (e) Low impact development activities on a ridge will not be supported where it is feasible to undertake the development on a portion of the property abutting the ridge.
Class 3 (35-65% transformed) Includes Northcliff/ Roodepoort/ Krugersdorp ridge	9%	 (a) The consolidation of properties on Class 3 ridges is supported. (b) The guidelines for Class 2 ridges will be applied to areas of the ridge that have not been significantly impacted on by human activity. The guidelines for Class 4 ridges will be applied to areas of the ridge that have been significantly impacted on by human activity.
Class 4 (65-100% transformed) includes Melville Koppies & Linksfield ridge	11%	The consolidation of properties on Class 4 ridges is supported. 4 (b) The subdivision of property on Class 4 ridges will not be permitted in areas of the ridge where the remaining contiguous extent of natural habitat is 4ha or more. Further development activities will not be permitted in areas of the ridge where the remaining contiguous extent of natural habitat is



Proposed establishment of the Anderson-Dinaledi 400 kV transmission line between the proposed new anderson substation (Broederstroom) and the Dinaledi substation (Brits)

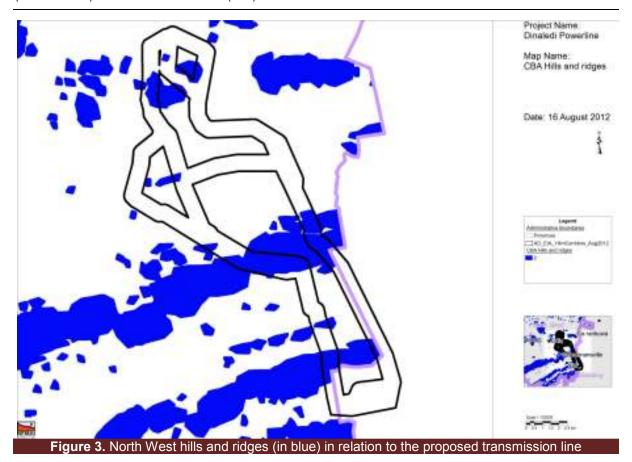
Ridge type	% of Gauteng ridges	Policy
		4ha or more.



According to the North West Department of Agriculture, Conservation, Environment and Rural Development (2009), hills and ridges are identified as sensitive habitats in the existing provincial Spatial Development Framework dataset. Type 2 ridges fall within the Dinaledi transmission line route alternatives as indicated in **Figure 3**.



Proposed establishment of the Anderson-Dinaledi 400 kV transmission line between the proposed new anderson substation (Broederstroom) and the Dinaledi substation (Brits)



4. DESCRIPTIONS OF ROUTE ALTERNATIVES

Three alternative routes have been selected for this transmission line:

Eastern Route Alternative

The Eastern route alternative runs between the existing Dinaledi Substation and the proposed new Anderson Substation. The eastern route alternative originates on Portion 17 of the Schurveberg 488 JQ which is located north-east of Pelindaba. On Portion 17 the route turns in a north eastern direction and traverse Portions 81 and 112 of the Farm Schurveberg 488 JQ. From here the route runs in an eastern direction and traverse Portions 113, 114, 108, 115 and 116 of the Farm Schurveberg 488 JQ.

On Portion 116 of the Farm Schurveberg the route turns in a north eastern direction, and runs in close proximity to the boundaries of Portions 75 and 76 of the Farm Elandsfontein 352 JR for approximately 60m before turning in a northern direction on Portion 76. From here the route traverses Portions 77, 145, and 146 of the Farm Elandsfontein 352 JR. On Portion 146 the route turns slightly in a north western direction and traverse Portions 142, 141, 143, 144, 145, and 78 of the Farm Uitzicht Alias Rietvalei 314 JR. From here the route



continues in a slight north western direction and traverse Portions 65, 62, 270, and 268 of the Farm Kameeldrift 313 JR. From here the route turns further in a north western direction and traverses Portions 324 and 50 of the Farm Rietfontein 485 JQThe route continues in a north western direction and traverses Portion 44 of the Farm Schietfontein 437 JQ and turns further in a north western direction where it traverses Portions 49 and 23 of the Farm Zilkaatsnek 439 JQ. On Portion 23 the route turns in a north eastern direction and runs back to Portion 44 of the Farm Schietfontein 437 JQ. From here the route runs in a slight north western direction in close proximity to the boundary of Portion 44 and traverses Portions 71, 73, 74, 91, 16, and 13 of the Farm Schietfontein 437 JQ. From here the route turns further in a north eastern direction and traverse Portion 15 of the Farm Elandsfontein 440 JQ.

On Portion 15 the route turns in a western direction and traverse Portions 58, 63, 59 and 61 of the Farm Elandsfontein 440 JQ. On Portion 61 the route turns in a north western direction and traverses Portions 18, and 19 of the Farm Elandsfontein 440 JQ. The route turns in a northern direction and traverses Portions 44, 47, and 55 of the Farm Elandsfontein 440 JQ. On Portion 55 of the Farm Elandsfontein 440 JQ (Portion 55 of the Farm Boekenhoutfontein 44-JQ) the route turns slight north east and runs in close proximity to the boundary of Portion 55. On the northern boundary of the Portion 55, the route turns in a north western direction and traverse Portions 855, 854, 853, 852, 851, 850, 849, 848, 847, 846, 845, 844 and 843 of the Farm Roodekopjes of Zwartkopjes 427 JQ. The route terminates on Portion 843 of the Farm Roodekopjes of Zwartkopjes 427 JQ where the Dinaledi Substation is located.

This route alternative traverses the North West Province, and Madibeng Local Municipal area and the Gauteng Province and the City of Tshwane Local Municipal area.

Eastern Route Alternative Deviation

The property of the Xsrata Eland Platinum Mine is located between the Eastern and Western route alternatives. During the Eskom route selection process, one deviation was made to the Eastern Route to accommodate the Eland Platinum Mine. Various deviations were made to the Western Route Alternative which is discussed in detail in Section below. These deviations were created in order to avoid mining areas and to provide the mine with various options on how the route could traverse their property should the routes not interfere with already approved future mine expansions and to avoid traversing surfaces earmarked for future open cast mining.



The deviation to the eastern route originates on Portion 16 of the Farm Schietfontein 437 JQ where it turns from the original eastern route alternative in a north eastern direction, and then in a northern direction from where it traverses Portion 13 of the Farm Schietfontein 437 JQ. The route runs along the eastern boundary of Portion 13 for approximately 1.4km before it turns in a north western direction where it joins the original eastern route alternative on Portion 13.

The Eastern Route Alternative Deviation is located within the North West Province and the Madibeng Local Municipal area. Two properties are directly affected by this proposed route alternative.

Central Route Alternative

The Central Route Alternative originates on Portion 843 of the Farm Roodekopjes of Zwartkopjes 427 JQ where the Dinaledi Substation is located. From here it turns in a south western direction and traverses Portions 843, 844, 845, 846, 847, 848, 849, 850, 851, 853, 853, 854 and 855 of the Farm Roodekopjes of Zwartkopjes 427 JQ and Portion 17 of the Farm Elandsfontein 440 JQ. On Portion 17 the route turns in a south eastern direction and traverses Portions 18, 43, 46, 47 and 55 of the Farm Elandsfontein 440 JQ. On Portion 55 of the Farm Elandsfontein 440 JQ (Portion 55 of the Farm Boekenhoutfontein 44-JQ) the route joins the eastern route alternative.

The Central Route Alternative is located within the North West Province and the Madibeng Local Municipal area. A total of 19 properties will be directly affected by this proposed route alternative.

Western Route Alternative

The Western Route Alternative is approximately 31km in length and begins at the same position as the eastern route alternative, on Portion 25 of the Farm Welgedund 491 JQ which one of the alternative properties earmarked for substation construction. The Western Route Alternative runs between the proposed new Anderson Substation which is earmarked for development north of Pelindaba and the existing Dinaledi Substation which is located approximately 8km north east of Brits.

The Western Route Alternative follows the Eastern Route Alternative for approximately 2.8km before it turns in a north eastern direction on Portion 82 of the Farm Weldaba 567 JQ,



and traverses Portion 2 of the Farm Welgedund 491 JQ. On Portion 2, the route turns in a northern direction and runs in close proximity to the boundaries of Portions 2 and 88 of the Farm Welgedund 491 JQ.

From here the route turns in a north easterly direction and traverses Portion 59 of the Farm Rietfontein 485 JQ. On Portion 59 the route turns in a northern direction and traverses Portions 236, 237 and 67 of the Farm Rietfontein 485 JQ. On the northern boundary of Portion 67, the route turns in a north western direction and traverses Portions 218 and 108 of the Farm Rietfontein 485 JQ. On Portion 108 the route turns in a northern direction and traverses Portions 111 and 70 of the Farm Rietfontein 485 JQ. On Portion 70 the route turns in a western direction and traverses Portions 71, 57, 28, 47, and 27 of the Farm Rietfontein 485 JQ, Portions 3 and the Remaining Extent of the Farm Uitval 484 JQ, and Portions 38, 37, 35, 34, 51 and 30 of the Farm Zilkaatsnek 439 JQ. On Portion 30 the route turns in a north western direction and traverses Portions 127, 29, 52, 53, 159, 160, 134 and 108 of the Farm Zilkaatsnek 439 JQ. On Portion 108 the route turns on a northern direction and runs in close proximity to the western boundary of Portion 108 from where it traverses Portion 14 of the Farm Zilkaatsnek 439 JQ.

From here the route traverses Portion 0 (or the Remaining Extent) of the Farm Elandsfontein 440 JQ. The route turns in a north eastern direction and traverses Portion 52 of the Farm Elandsfontein 440 JQ. From here the route continues in a north eastern direction and traverses Portions 707, 0, 626, 163, 164, 165, 166, 167, 168, 169, 568, 860, and 814 of the Farm Roodekopjes of Zwartkopjes 427 JQ. On Portion 814 the route turns into an eastern direction where it traverses Portion 843 of the Farm Roodekopjes of Zwartkopjes 427 JQ. The route terminates on Portion 843 of the Farm Roodekopjes of Zwartkopjes 427 JQ where the Dinaledi Substation is located.

The Western Route Alternative is located within the North West Province and the Madibeng Local Municipal area. A total of 49 properties will be directly affected by this proposed route alternative.

Western Route Alternative deviations

As mentioned previously, the property of the Xstrata Eland Platinum Mine is located between the Eastern and Western route alternatives. During the Eskom route selection process, one deviation was made to the Eastern Route to accommodate the Eland Platinum Mine, and two of the three deviations to the Western Route alternative were made to accommodate the



Eland Platinum Mine. These deviations were created in order to avoid mining areas and to provide the mine with various options on how the route could traverse their property to avoid already approved future mine expansions and surfaces earmarked for future open cast mining. The third deviation made to the Western Alternative was created as this deviation follows existing roads and powerline infrastructure.

Western Route Alternative – Deviation 1 (Western Deviation)

This deviation originates on Portion 104 of the Farm Zilkaatsnek 439 JQ from where it links from the Western Route Alternative Deviation 3 (Southern Deviation). From the point of origin, the route runs in a north western direction and traverses Portions 93, 92, 91, 90, 105, 106, 107 and 85 of the Farm Hartebeesfontein 445 JQ.

From here the route traverses the suburb of Madibeng where it traverses Erf 2. From here the route traverses Portions 207, 60, 97, and 96 of the Farm Hartebeesfontein 445 JQ. On Portion 96 the route turns in an eastern direction and traverses Portion 137 of the Farm Hartebeesfontein 445 JQ. On Portion 137 the route turns in a north easterly direction and traverses Portions 101, 184, 176, 175, 174, 191, 100, and 46 of the Farm De Kroon 444 JQ. On Portion 46 the route turns in a north westerly direction and traverses Portions 231, 173, 52, 51, 122, and 121 of the Farm De Kroon 444 JQ and Portion 81 of the Farm Elandsfontein 440 JQ. On the northern boundary of Portion 81 the route turns further in a north easterly direction and traverses Portions 2, 24, 10, 64 and 0 of the Farm Elandsfontein 440 JQ. This deviation terminates on Portion 0 of the Farm Elandsfontein 440 JQ where it joins the original Western Route Alternative.

The Western Route Alternative – Deviation 1 (Western Deviation) is located within the North West Province and the Madibeng Local Municipal area. A total of 35 properties will be directly affected by this proposed route alternative.

Western Route Alternative – Deviation 2 (Eastern Deviation)

This deviation originates on Portion 14 of the Farm Zilkaatsnek 439 JQ where it links to the original Western Route Alternative. From here the route runs in an eastern direction and traverses a very small section of Portion 0 (or Remaining Extent) of the Farm Elandsfontein 440 JQ. On Portion 0 the route turns back to traverse Portion 14 of the Farm Zilkaatsnek 439 JQ and continues in an eastern direction to traverse Portions 113, 86, 88, 89, 87, 80 and 98 of the Farm Zilkaatsnek 439 JQ. On Portion 98 the route turns in a north eastern direction where it intersects with the original Eastern Route alignment on Portion 13 of the Farm



Schietfontein 437 JQ and joins the Eastern Route Deviation on Portion 13 of the Farm Schietfontein 347 JQ.

The Western Route Alternative – Deviation 2 (Eastern Deviation) is located within the North West Province and the Madibeng Local Municipal area. A total of 11 properties will be directly affected by this proposed route alternative.

Western Route Alternative – Deviation 3 (Southern Deviation)

This deviation originates on Portion 70 of the Farm Rietfontein 485 JQ where it links from the original Western Route Alternative. From here the route turns in a western direction and traverses Portions 71, 186, 185, 28, 47, and 27 of the Farm Rietfontein 485 JQ and Portions 3 and Portion 0 (Remaining Extent) of the Farm Uitval 484 JQ. From here the route traverses Portions 2, 127 and 105 of the Farm Zilkaatsnek 439 JQ. On Portion 105 the route turns in a north western direction and runs in close proximity to the boundary of Portion 104 of the Farm Zilkaatsnek 439 JQ.

On Portion 104 the route turns in a northern direction where it intersects with the original Western Route Alternative on Portion 108 of the Farm Zilkaatsnek 439 JQ. The route then turns in a north eastern direction where it joins the original Western Route Alternative on Portion 108 of the Farm Zilkaatsnekl 439 JQ.

The Western Route Alternative – Deviation 3 (Southern Deviation) is located within the North West Province and the Madibeng Local Municipal area. A total of 14 properties will be directly affected by this proposed route alternative.

5. LIMITATIONS

The constraints or limitations to the survey included:

- GDARD Conservation Plan (C-Plan) version 3.3 was used with caution as it is only covers the Gauteng province;
- The majority of threatened plant species are extremely seasonal and only flower during specific periods of the year,
- The majority of threatened faunal species are extremely secretive and difficult to survey even during thorough field surveys conducted over several seasons;
- The Magaliesberg EMF was used with caution as the ground-truthing surveys do not cover the proposed study area.



 Since environmental impact studies deal with dynamic natural systems additional information may come to light at a later stage and Nemai Consulting can thus not accept responsibility for conclusions and mitigation measures made in good faith based information gathered or databases consulted at the time of the investigation.

6. VELD TYPE DESCRIPTION

The study area falls within the savanna biome (Rutherford & Westfall, 1994) and indicated in **Figure 4** below. Mucina & Rutherford (2006) classified the study area as comprised of the following vegetation type units: Andesite Mountain Bushveld, Gauteng Shale Mountain Bushveld, Gold Reef Mountain Bushveld, Marikana Thornveld, Moot Plains Bushveld, and Norite Koppies Bushveld, as indicated in **Figure 5**.



Figure 4. Biome in the study area



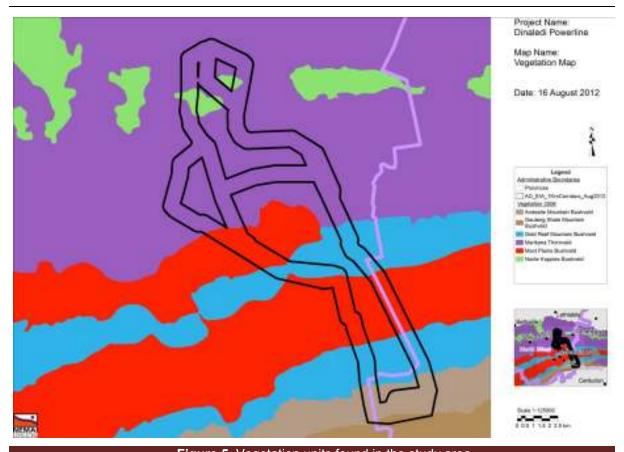


Figure 5. Vegetation units found in the study area

Landscape character and conservation status associated with each of the vegetation types are tabled below (**Table 2**):

Table 2. Vegetation types found in the study area with associated landscape and conservation status

Vegetation Type	Associated Landscape Character	Conservation Status
	Character	
Andesite Mountain Bushveld	Undulating landscape with hills	Least Threatened
Andesite Wednitain Bushveid	and valleys.	
Gauteng Shale Mountain	Low broken ridges varying in	Vulnerable
	steepness with high surface rock	
Bushveld	cover.	
Gold Reef Mountain Bushveld	Rocky hills and ridges often west-	Least Threatened
Gold Reel Wouldain Bushveid	east trending.	
Marikana Thornveld	Valleys and slightly undulating	Endangered
Wankana Momveiu	plains with some low hills.	
Moot Plains Bushveld	Plains and some low hills.	Vulnerable
Norita Kanniaa Duahyald	Plains, koppies and noritic	Least Threatened
Norite Koppies Bushveld	outcrops.	



6.1 Andesite Mountain Bushveld

The Andesite Mountain Bushveld occurs in four provinces: Gauteng, North-West, Mpumalanga and Free State. Its altitude varies between 1 350 – 1 800 metres. It is a dense, medium-tall thorny bushveld with a well developed grass layer on slopes and some valleys in an undulating landscape. Mean Annual Precipitation ranges between 550 mm in the southwest to about 750 mm in the northeast. Frost is frequent in winter but less on the ridges and hills than in flat areas (Mucina & Rutherford 2006).

Conservation status

Currently this vegetation unit is considered to be **Least threatened** with a conservation target of 24%. About 7% is statutorily conserved mainly in the Suikerbosrand Nature Reserve and the MPNA. An additional 1–2% is conserved in other reserves mainly in the Hartbeesthoek Radio Astronomy Observatory. Some 15% is already transformed, mainly due to cultivation and some urban development (Mucina & Rutherford 2006).

6.2 Gauteng Shale Mountain Bushveld

This vegetation unit occurs in Gauteng and North-West provinces. It is distributed mainly on the ridge of the Gatsrand south of Carletonville, Westonaria and Lenasia. It also occurs as a narrow band along the ridge that runs from a point between Tarlton and Magaliesberg in the west, through Sterkfontein, Pelindaba, Atteridgeville to Klapperkop and south-eastern Pretoria in the east. The altitude varies from 1 300–1 750 m (Mucina & Rutherford 2006).

Gauteng Shale Mountain Bushveld occurs on low broken ridges varying in steepness and generally with a high surface rock cover. The vegetation is a short (3 - 6 m), semi-open thicket, dominated by a variety of woody species such as *Acacia caffra*, *Rhus leptodictya*, *Cussonia spicata* and *Englerophytum magalismontanum*. The understory is dominated by a variety of grasses such as *Cymbopogon pospischilii*) and *Digitaria eriantha*. (Some of the ridges form plateaus that carry scrubby grassland. The geology consists of shale and andesite from the Pretoria group (Transvaal supergroup) (Mucina & Rutherford 2006).

Conservation status

Currently this vegetation unit is considered to be **vulnerable**. Less than 1% is statutorily conserved in nature reserves, including, the Skanskop and Hartbeesthoek Nature Reserves, Magaliesberg Nature Area and Groenkloof National Park. Additionally, over 1% is conserved in other reserves including the John Nash Nature Reserve, Cheetah Park and



Hartbeesthoek Radio Astronomy Observatory. About 21% is transformed mainly by urban development, mines and quarries, agriculture and plantations. Wattles are a common invasive plant in places (Mucina & Rutherford 2006).

6.3 Gold Reef Mountain Bushveld

The Gold Reef Mountain Bushveld occurs mostly on rocky hills and ridges that are often west-east facing slopes. It occurs along a thin band of east-west running quartzite ridges located south of the Pilanesberg National Park. The tree and shrub layers are typically continuous with a herbaceous layer dominated by grasses. The endemic succulent shrub Aloe peglera and the succulent herb Frithia pulchra are represented in this vegetation type. Some of the representative tree species include: Cathium gilfilanii, Mystroxylon aethiopicum, Acacia caffra, Protea caffra. The herbs include the Helichrysum nudifolium, Pellaea calomelanos and Senecio venosus (Mucina & Rutherford 2006).

Conservation status

The vegetation type is listed as **least threatened** with approximately 22% of the 24% conservation target conserved in the Rustenburg, Wonderboom and Suikerbosrand Nature Reserves.

6.4 Marikana Thornveld

Marikana thornveld occurs at an altitude between 1050 m and 1450 m. It is described as open *Acacia karroo* woodland, occurring in valleys and slightly undulating plains with some lowland hills. Shrubs are denser along drainage lines, on termitaria and rocky outcrops or in other habitats protected from fire. The climate is moderate and this is a strongly seasonal summer-rainfall region with very dry winters. The mean annual precipitation is 600 – 700 mm with incidence of frost frequent in winter (Mucina & Rutherford, 2006).

Conservation status

The conservation status of this vegetation type is **endangered**, with 48% transformed and industrial development is a major threat to the remainder. Its conservation target is 19%, with less than 1% of it statutorily conserved in the Magaliesberg Nature Area and Onderstepoort Nature Reserve. More than 48% has already undergone transformation due to cultivation, mines, and building of roads. Agricultural and industrial developments are a threat of land transformation. Alien invasive plants occur in high densities particularly along drainage lines (Mucina & Rutherford, 2006).



6.5 Moot Plains Bushveld

Moot Plains Bushveld occurs in North-West and Gauteng Provinces and the main belt occurs immediately south of the Magaliesberg from the Selons River Valley in the west through Maanhaarrand, filling the valley bottom of the Magalies River, proceeding east of the Hartebeestpoort Dam between the Magaliesberg and Daspoort mountain ranges to Pretoria. It also occurs as a narrow belt immediately north of the Magaliesberg from Rustenburg in the west to just east of the Crocodile River in the east: also south of the Swartruggens–Zeerust line (Mucina & Rutherford 2006).

Conservation status

Currently this vegetation type is considered **Vulnerable** with a conservation target of 19%. Some 13% is currently statutorily conserved mainly in the Magaliesberg Nature Area. About 28% is transformed mainly by cultivation, and development of urban and built-up areas. There are scattered occurrences of sometimes dense patches of various alien plants such as *Cereus jamacaru*, *Eucalyptus* species, *Jacaranda mimosifolia*, *Lantana camara*, *Melia azedarach* and *Schinus* species. Erosion is mainly very low to low or moderate in some areas (Mucina & Rutherford 2006).

6.6 Norite Koppies Bushveld

The Norite Koppies Bushveld occurs in North-West and Gauteng Provinces and is embedded in Marikana Thornveld, north of the Magaliesberg, on rocky hills between Rustenburg and Pretoria with the highest hills (e.g. Kareepoortberg) near Brits. The altitude is about 1 100–1 350 m (Mucina & Rutherford 2006).

Conservation status

Norite Koppies Bushveld is listed as **Least threatened** with a conservation target of 24%. None is conserved in statutory reserves but 4% is conserved in De Onderstepoort Nature Reserve. About 10% is transformed especially at the unit fringes, mainly by mining as well as urban and built-up developments and cultivated areas. Mining is primarily through granite quarries on koppies, but also affects surrounding lower-lying areas. Areas close to human settlements are often severely disturbed and many woody species may have been harvested from these areas for fuel or building materials. Weeds, including a number of declared aliens, are common in these disturbed sites (Mucina & Rutherford 2006).



7. DESCRIPTION OF CBA'S FOR THE NORTH WEST PROVINCE

Critical Biodiversity Areas (CBA's) are terrestrial and aquatic features in the landscape that are critical for retaining biodiversity and supporting continued ecosystem functioning and services (SANBI, 2007). These form the key output of a systematic conservation assessment and are the biodiversity sectors inputs into multi-sectoral planning and decision making tools. The primary purpose of CBA's is to inform land-use planning and the land-use guidelines attached to CBA's aim to promote sustainable development by avoiding loss or degradation of important natural habitat and landscapes in these areas and the landscape as a whole. CBA's can also be used to inform protected area expansion and development plans. The use of CBA's here follows the definition laid out in the guideline for publishing bioregional plans (Anon, 2008):

"Critical biodiversity areas (CBAs) are areas of the landscape that need to be maintained in a natural or near-natural state in order to ensure the continued existence and functioning of species and ecosystems and the delivery of ecosystem services. In other words, if these areas are not maintained in a natural or near-natural state then biodiversity conservation targets cannot be met. Maintaining an area in a natural state can include a variety of biodiversity-compatible land uses and resource uses".

"Ecological support areas (ESA's) are areas that are not essential for meeting biodiversity representation targets/thresholds but which nevertheless play an important role in supporting the ecological functioning of critical biodiversity areas and/or in delivering ecosystem services that support socio-economic development, such as water provision, flood mitigation or carbon sequestration. The degree of restriction on land use and resource use in these areas may be lower than that recommended for critical biodiversity areas."

The guideline for bioregional plans defines three basic CBA categories based on three high-level land management objectives which were adapted for the North West Province (**Table 3**).

Table 3: A framework for linking spatial planning categories (CBAs) to land-use planning and decision-making guidelines based on a set of high-level land biodiversity management objectives. Adapted from the guideline for bioregional plans (Anon, 2008).

CBA category	Land Management Objective	
PA & CBA 1	Natural landscapes:	
	Ecosystems and species fully intact and undisturbed	



CBA category	Land Management Objective	
	 These are areas with high irreplaceability or low flexibility in terms of meeting biodiversity pattern targets. If the biodiversity features targeted in these areas are lost then targets will not be met. These are landscapes that are at or past their limits of acceptable change 	
CBA 2	Near-natural landscapes:	
	 Ecosystems and species largely intact and undisturbed. Areas with intermediate irreplaceability or some flexibility in terms of area required to meet biodiversity targets. There are options for loss of some components of biodiversity in these landscapes without compromising our ability to achieve targets. These are landscapes that are approaching but have not passed their limits of acceptable change. 	
Ecological Support Areas (ESA)	Functional landscapes:	
	 Ecosystems moderately to significantly disturbed but still able to maintain basic functionality. Individual species or other biodiversity indicators may be severely disturbed or reduced. These are areas with low irreplaceability with respect to biodiversity pattern targets only. 	
Other Natural Areas (ONA) and Production landscapes: manage land to optimize si		
Transformed	utilization of natural resources.	

The study area has been given a CBA 1 and CBA 2 status as indicated in Figure 6 below.





Figure 6. North West Critical Biodiversity Area (CBA 1 in blue and CBA 2 in red) in relation to the study area

8. DESCRIPTION OF CBA'S FOR THE GAUTENG PROVINCE

Gauteng Conservation Plan 3.3 described the study area as falling within a Critical Biodiversity Area (CBA) and Ecological Sensitive Area (ESA). The CBAs in the study area are Irreplaceable Areas and Important Area (**Figure 7**).

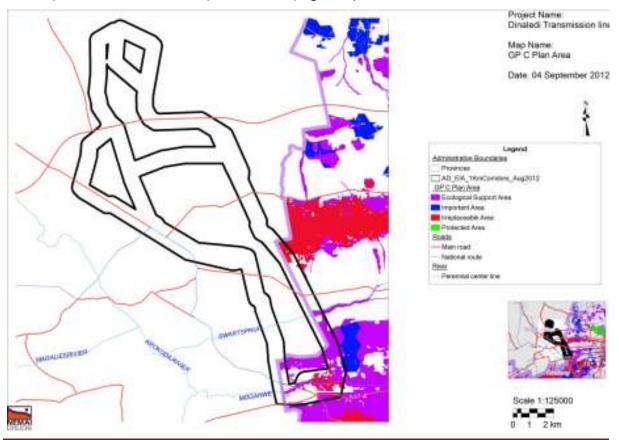


Figure 7. Gauteng Critical Biodiversity Area in relation to the study area

9. PROTECTED AREA

The proposed transmission alternative lines will traverse through the Magaliesberg Protected Natural Environment (MPNE), Magaliesberg Natural Area and Wonderboom Municipal Nature Reserve as indicated in **Figure 8**. According to Greater Pretoria Metropolitan Council (2001), the MPNE is considered to be almost 100 times older than Mount Everest and has unique geology, topography and bio diverse habitats as well as heritage features. The areas proclaimed as PNE are mostly privately owned and no formal fence clearly demarcates the MPNE boundary. This adds to the ad hoc nature of management and activities especially on



the edges of the MPNE. The different ecological systems that occur in the study area include mountainous areas, streams, rivers, indigenous woodland and grassland floral communities and these ecological systems are observed in the MPNE.



Figure 8. Protected Areas in the study area

10. THREATENED TERRESTRIAL ECOSYSTEMS

The first national list of threatened terrestrial ecosystems for South Africa was gazetted on 9 December 2011 (National Environmental Management: Biodiversity Act: National list of ecosystems that are threatened and in need of protection, (G 34809, GN 1002), 9 December 2011). It listed all the threatened or protected ecosystems in South Africa in terms of four categories; critically endangered (CR), endangered (EN), vulnerable (VU), or protected. The purpose of listing these ecosystems is primarily to reduce the rate of ecosystem and species extinction, as well as preventing further degradation and loss of structure, function, and composition of these ecosystems. It is estimated that threatened ecosystems make up 9.5% of the ecosystems in the country, with critically endangered and endangered ecosystems accounting for 2.7%, and vulnerable ecosystems 6.8% (SANBI, 2011).

The South African National Biodiversity Institute (SANBI) in conjunction with the Department of Environmental Affairs and Tourism (DEAT) released a draft report in 2009 entitled



"Threatened Ecosystems in South Africa: Descriptions and Maps", to provide background information on the above List of Threatened Ecosystems. The purpose of this report was to present a detailed description of each of South Africa's ecosystems and to determine their status using a credible and practical set of criteria. The following criteria were used in determining the status of threatened ecosystems:

- Irreversible loss of natural habitat.
- Ecosystem degradation and loss of integrity.
- Limited extent and imminent threat.
- Threatened plant species associations.
- Threatened animal species associations.
- Priority areas for meeting explicit biodiversity targets as defined in a systematic biodiversity plan.

Marikana Bushveld and Witwatersberg Pretoria Mountain Bushveld are listed as the terrestrial threatened ecosystems occurring on site (**Figure 9**).

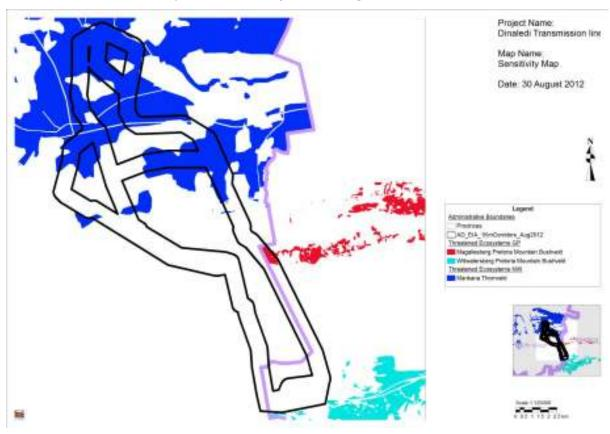


Figure 9. Threatened Terrestrial Ecosystems in the proposed transmission line

The description of the three Threatened Terrestrial Ecosystems follows below:



10.1 Witwatersberg Pretoria Mountain Bushveld (GP10)

The key biodiversity features include Red or Orange Listed plants, for example, *Melolobium subspicatum, Delosperma gautengense, Holothrix randii*; Red or Orange Listed mammals, such as Schreiber's Long-fingered Bat; Red or Orange Listed birds such as White-backed Night-Heron and African Finfoot; Red or Orange Listed reptiles for example the Striped Harlequin Snake; and five vegetation types including the Andesite Mountain Bushveld, Carletonville Dolomite Grassland, Gauteng Shale Mountain Bushveld, Marikana Thornveld and Rand Highveld Grassland. The Apies River, Hennops River, Moganwe, Swartbooispruit, Walkerspruit, Waterkloofspruit, and unnamed wetlands are also key features of the ecosystem (Gauteng C-Plan Version 2 (2006)).

Conservation status

Witwatersberg Pretoria Mountain Bushveld has an ecosystem threat status of Critically Endangered (CR). The remaining natural area of the 19 000 ha ecosystem area(%) is 74%. Only 2% of the original area is protected. There are 22 threatened or endemic plant and animal species in the area (Gauteng C-Plan Version 2 (2006)).

10.2 Marikana Thornveld (SVcb6)

Marikana Thornveld occurs on plains from the Rustenburg area in the west, through Marikana and Brits to the Pretoria area in the east. It is open *Acacia karroo* woodland, occurring in valleys and slightly undulating plains, and some lowland hills. Shrubs are denser along drainage lines, on termitaria and rocky outcrops or in other habitat protected from fire. The ecosystem is found in Magaliesberg Nature Area and in other reserves, mainly in De Onderstepoort Nature Reserve (Gauteng C-Plan Version 2 (2006)).

Conservation Status

The ecosystem threat status is Vulnerable (VU). The remaining natural area of the ecosystem is 55% of 253 000 ha. There are no known species of special concern, and no part of the ecosystem is conserved at present (Gauteng C-Plan Version 2 (2006)).

10.3 Magaliesberg Pretoria Mountain Bushveld (GP6)

The Magaliesberg Pretoria Mountain Bushveld occurs in Pretoria north including Pretoria and Silverton (2528CA and 2528CB respectively). The ecosystem is delineated by the Magaliesberg ridge system and associated koppies. It houses 18 threatened or endemic



plant and animal species. The key biodiversity features include Red or Orange Listed plants such as *Aloe peglerae* and *Delosperma leendertziae*. The Red or Orange Listed mammals include species such as the Short-eared Trident Bat. The Southern African Python is a Red Listed reptile that occurs on this ecosystem. Rivers in the ecosystem include the Apies River, Hartbeesspruit, Moretele River, Pienaars River, and Sand River Gauteng C-Plan Version 2 (2006)).

Conservation Status

The Ecosystem threat status of Magaliesberg Pretoria Mountain Bushveld is **Critically Endangered (CR)** and 84 % of the original area of the ecosystem (10 000 ha) remains. Approximately 1% of the ecosystem is protected in the Wonderboom Nature Reserve Gauteng C-Plan Version 2 (2006)).

11. METHODOLOGY

The White Paper on the Conservation and Sustainable Use of South Africa's Biological Diversity (1997) and the National Environmental Management Act 1998 (Act No 107 of 1998) specify that due care must be taken to conserve and avoid negative impacts on biodiversity, as well as the sustainable, equitable and efficient use of biological resources.

11.1 Flora

Flora assessment consisted of two complementary approaches:

- A desktop analysis of literature review, photographs, topographical maps, and Google Earth imagery; and
- Site visits were conducted in October 2010, February 2011 and August 2012.

Satellite imagery of the area was obtained from Google Earth and was studied in order to get a three dimensional impression of the topography and land use and also to identify potential "hot-spots" or specialized habitats e.g. patches of undisturbed vegetation, river crossings and rocky ridges.

The Pretoria Computerised Information System (PRECIS) lists of Red Data plants recorded in the 2527DB and 2527DD quarter degree grid squares were obtained from South African National Biodiversity Institute (SANBI) (http://posa.sanbi.org/searchspp.php accessed on 03 September 2012). The lists were consulted to verify the record of occurrence of the plant species seen in the vicinity of the proposed study area. The sites sampled are also only a very small portion of the whole grid and so habitats suitable for certain species in the PRECIS lists may not be present at the areas sampled. The vegetation map published in



Mucina & Rutherford (2006) was consulted to identify vegetation units that are found in the study area. The desktop component of the study of the habitats of the red-data-listed and other species of conservation importance known to occur in the area was conducted before the site visits.

The habitats of the study areas were inspected in a random zigzag fashion, paying particular attention to areas that at first sight appeared to be sensitive. All general observations were noted such as trees, shrubs, grasses and herbs (forbs). The habitats suitable for Red Data listed species known to occur in the quarter degree grid squares were examined intensively for the presence of such species. Attention was also paid to the occurrence of alien species and declared weeds. Field guides such as Pooley (1998), Pooley (2005), van Wyk *et al.*, (1997) and van Oudshoorn (1999) were utilised during the field work.

According to van Oudtshoorn, (1999), a grass species reacts to grazing in one of two ways: it can either become more or less abundant. **Table 4** describes the classification of grasses.

Table 4. Classification of grasses (van Oudtshoorn, 1999).

Class	Description	Examples	
Decreasers	Grasses that are abundant in good veld, but that decrease	Themeda trianda,	
	in number when the veld is overgrazed or undergrazed.	Digitaria eriantha	
Increaser 1	Grasses that are abundant in underutilised veld. These	Hyperthelia dissoluta,	
	grasses are usually unpalatable, robust climax species	Trachypogon spicatus	
	that grow without any defoliation		
Increaser 2	Grasses that are abundant in overgrazed veld. These	Aristida adscensionis,	
	grasses increase due to the disturbing effect of Eragrostis rigidor		
	overgrazing and include mostly pioneer and subclimax		
	species		
Increaser 3	Grasses that are commonly found in overgrazed veld.	Sporobolus africanus,	
	These are usually unpalatable, dense climax grasses Elionurus muticus		
Invaders	All plants that are not indigenous to an area. These plants Arundo donax		
	are mostly pioneer plants and are difficult to eradicate		

Exotic and invasive plant species were categorised according to the framework laid out by The Conservation of Agricultural Resources Act (CARA) (Act 43 of 1983). CARA defines weeds as alien plants, with no known useful economic purpose that should be eradicated. Invader plants, also considered by the Act, can also be of alien origin but may serve useful purposes as ornamentals, as sources of timber, or may have other benefits such as medicinal uses (Henderson, 2001). These plants need to be managed and prevented from spreading.

Alien and invasive plant species can be grouped three categories:



- Category 1 plants are weeds that serve no useful economic purpose and possess characteristics that are harmful to humans, animals or the environment. These plants need to be eradicated using the control methods stipulated in Regulation 15.D of the CARA.
- Category 2 plants are plants that are useful for commercial plant production purposes but are proven plant invaders under uncontrolled conditions outside demarcated areas.
- Category 3 plants are mainly used for ornamental purposes in demarcated areas but are proven plant invaders under uncontrolled conditions outside demarcated areas.

The planting of Category 2 and 3 plants should be confined to demarcated areas under controlled conditions of cultivation (Bromilow, 1995 & 2010).

11.2 Mammals

As the majority of mammals are secretive, nocturnal, hibernators, the distributional ranges and the presence of suitable habitats were used to deduce the presence or absence of these species based on field guides, scientific literature, and databases. This can be done irrespective of season. Magaliesberg Protected Environment: Environmental Management Framework and Plan – Status Quo Report (2007) and Hokka (2006), were used to ascertain the Red Data mammals that are expected to occur in 2527DB and 2527DD grids.

Site visits were conducted during the months of February, August, and October and during these visits the observed and derived presence of mammals associated with the recognized habitat types of the study site were recorded. This was done with due regard to the well recorded global distributions of Southern African mammals, coupled with the qualitative and quantitative nature of recognized habitats. The adjoining properties were also scanned for important fauna habitats.

During the site visits mammals were identified by visual sightings through random transect walks. Terrestrial and arboreal rats, mice, squirrels, and opossums (non-volant small mammals) were sampled using LFAHD-P Sherman large folding aluminium heavy duty perforated traps (23x7.5x9cm/250grams) (**Figure 10**) that were set approximately 20 m apart and baited with oats and butter and were left overnight. Placement of traps were either on the ground near areas of potential foraging activity such as logs and base of trees, or on vines and low branches situated above the ground. In addition, mammals were also



identified by means of spoor, droppings, burrows or roosting sites. Locals were interviewed to confirm occurrences or absences of species.



Figure 10. Sherman traps used for small mammals such as rats and mice

The few patches of grasslands on site offer suitable foraging habitat for numerous small mammals such as *Lepus saxatalis* (Scrub Hare), *Rhabdomys pumilio* (Four-striped Mouse) and *Mastomys coucha* (Southern Multimammate Mouse). During the field visits, the study area was surveyed and assessed for the potential occurrence of Red Data species associated with the study area such as Southern African hedgehog (*Atelerix frontalis*).

11.3 Avifauna

The presence of suitable habitat was used to deduce the likelihood of presence or absence of species, based on scientific literature, field guides and databases. The likely occurrence of key bird species was verified according to Southern African Bird Atlas Project 2 from the University of Cape Town's Animal Demographic Unit for the grid cells 2527DB and 2527DD. It must be emphasized that the specific habitat(s) found on site may not suit the particular Red Data species, even though it has been recorded for the quarter degree grid cells.

Site visits were conducted to record the presence of bird species associated with the habitat systems on the study site and to identify possible sensitive areas. Birds were identified in several ways: visually, by call, roosting sites and feathers and by also using 10X42 Bushnell



Waterproof binoculars and where necessary verified from *Sasol Birds of Southern Africa* (Sinclair *et al.*, 2005) and *The Chamberlain guide to birding Gauteng* (Marais & Peacock, 2008). The study sites were surveyed on foot and in the process sightings were recorded through random transect walks. The adjoining properties were also scanned for important bird habitats and species.

12. RESULTS AND DISCUSSIONS

12.1 Flora

12.1.1 Protected trees

In terms of the National Forests Act 1998 (Act No 84 of 1998) certain tree species can be identified and declared as protected. The Department of Water Affairs and Forestry (now Department of Agriculture, Forestry and Fisheries) developed a list of protected tree species. In terms of Section 15(1) of the National Forests Act, 1998, no person may cut, disturb, damage or destroy any protected tree or possess, collect, remove, transport, export, purchase, sell, donate or in any other manner acquire or dispose of any protected tree or any forest product derived from a protected tree, except under a license or exemption granted by the Minister to an applicant and subject to such period and conditions as may be stipulated. Trees are protected for a variety of reasons, and some species require strict protection while others require control over harvesting and utilization. The protected trees that have a geographical distribution that includes the two sites are *Acacia erioloba, Boscia albitrunca, Combretum imberbe, Pittosporum viridiflorum, Prunus africana,* and *Sclerocarya birrea* subsp *caffra*. Only one protected tree was recorded, *i.e. Sclerocarya birrea* subsp *caffra* (Figure 11).





Figure 11. Marula tree recorded along the proposed routes

12.1.2 Desktop study results

The proposed transmission line is located within the 2527DB and 2527DD quarter degree squares in terms of the 1:50 000 grid of South Africa. SANBI used this grid system as a point of reference to determine any Red Data plant species or any species of conservation importance occurring in South Africa. This can be used to determine lists of species which could potentially occur within an area. **Table 5** provides details on the Red Data plant species which have been recorded in 2527DB and 2527DD grid cells. The statuses allocated to the species are defined in **Table 6** below. It is, therefore, imperative, during the construction phase, that detailed searches for these rare/threatened and protected species are made during the appropriate time of year when plants are likely to be visible.

Table 5. Red data plant species recorded in grid cells 2527DB and 2527DD.

Family	Species	Conservation Status	Form
Amaryllidaceae	Boophone disticha	Declining	Geophyte
Aquifoliaceae	Ilex mitis var. mitis	Declining	Shrub
Asteraceae	Callilepis leptophylla	Declining	Herb
Capparaceae	Cleome conrathii	Near Threatened	Herb
Fabaceae	Melolobium subspicatum	Vulnerable	Dwarf shrub
Gunneraceae	Gunnera perpensa.	Declining	Herb
Hyacinthaceae	Bowiea volubilis. Subsp. Volubilis	Vulnerable	Climber
Hyacinthaceae	Drimia sanguinea (Schinz) Jessop	Near Threatened	Geophyte
Hypoxidaceae	Hypoxis hemerocallidea	Declining	Geophyte
Orchidaceae	Habenaria mossii	Endangered	Geophyte
Amaryllidaceae	Crinum macowanii Baker	Declining	Geophyte



Family	Species	Conservation Status	Form
Apocynaceae	Stenostelma umbelluliferum	NT	Herb
	Adromischus umbraticola subsp.		
Crassulaceae	Umbraticola	NT	Dwarf shrub

Table 6. Definitions of Red Data status (Raimondo *et al.* 1999)

Endangered	A taxon is Endangered when the best available evidence indicates that			
	it meets any of the five IUCN criteria for Endangered, and is therefore			
	facing a very high risk of extinction in the wild.			
Vulnerable	A taxon is Vulnerable when the best available evidence indicates that it			
	meets any of the criteria any if the five IUCN criteria for Vulnerable and			
	it is therefore considered to be facing a high risk of extinction in the wild.			
Near Threatened	A taxon is Near Threatened when available evidence indicates that it			
	nearly meets any of the five IUCN criteria for Vulnerable, and is			
	therefore likely to qualify for a threatened category in the near future.			
Rare	A taxon is Rare when it meets any of the four South African criteria for			
	rarity, but is not exposed to any direct or plausible potential threat and			
	doesn't not qualify for a category of threat according to five criteria.			
Declining	A taxon is Declining when it does not meet any of the five IUCN criteria			
	and does not qualify for the categories Critically Endangered,			
	Endangered, Vulnerable or Near Threatened, but there are threatening			
	processes causing a continuing decline in the population.			

12.1.3 Plant communities recorded in the study area

The following plant communities were identified during the field visit and are described below.

Eastern Route Alternative and Eastern Route Alternative Deviation

Powerlines are linear in nature and that means that they pass through a variety of habitat types, topographies and climatic zones. This means that a variety of vegetation types, and therefore habitat integrity, will be affected by the proposed development. These route alternatives will traverse through sensitive areas such as the MPNE, Wonderboom Municipal Nature Reserve, and Magaliesberg & Witwatersberg IBA. The following plant species (**Table 7**) were recorded in these route alternatives.

 Table 7. Plant species recorded in Eastern Route Alternative and Eastern Route Alternative Deviation

Scientific name	Common name	Ecological status	Form
Acacia karoo	Sweet thorn		Tree
Acacia xanthophloea	Fever tree	Medicinal	Tree
Aloe greatheadii var greatheadii		Medicinal	Succulent
Aloe zebrina		Medicinal	Succulent
Alternanthera pungens	khakiweed	exotic	Herb
Amaranthus hybridus	Pigweed	Weed	Herb



Scientific name	Common name	Ecological status	Form
Andropogon eucomus	Snowflake grass	Increaser 2	Grass
Andropogon huillensis	Large Silver Andropogon	Increaser 1	Grass
Agave sisalana	sisal	Declared Invader (Category 2)	Shrub
Argemone ochroleuca	White-flowered poppy	Declared Weed Category 1)	Herb
Arundo donax	Spanish reed	Declared Weed Category 1)	
Argyrolobium stipulaceum			Herb
Aristida junciformis	Ngongoni Three-awn	Exotic	Grass
Asparagus aethiopicus			Shrub
Asparagus Iaricinus	Cluster-leaved Asparagus		Tree
Bauhinia variegata	Orchid Tree		Tree
Berkheya setifera	Buffalo-tongue Berkheya	Medicinal	Herb
Bidens formosa	Cosmos	Weed	Herb
Buddleja saligna	False olive		Tree
Boophane disticha	Fan-leaved Boophane	Medicinal	Herb
Campuloclinium macrocephalum	Pom pom weed	Declared Weed (Category 1)	Herb
Celtis africana	White Stinkwood		Tree
Cereus jamacara	Queen of the night	Declared Weed (Category 1)	Herb
Chorisia speciosa			Tree
Combretum molle	Velvet bushwillow		Tree
Conyza bonariensis		Weed	Herb
Crassula dependens			Herb
Crinum graminicola	Grass Crinum		Herb
Ctenium concinnum	Sickle grass	Increaser 1	Grass
Cymbopogon excavatus	Broad-leaved Turpentine Grass	Increaser 1	Grass
Cynodon dactylon	Couch Grass	Increaser 2	Grass
Cussonia spicata	Common cabbage tree		Tree
Cyperus longus		Medicinal	Sedge
Datura stramonium	Common thorn apple	Declared Weed (Category 1	shrub
Dichrostachys cinerea	Sickle bush		Shrub
Diospyros lycioides	Bluebush		Tree
Dombeya rotundifolia	Common wild pear		Tree
Digitaria eriantha	Common Finger Grass	Decreaser	Grass
Elephantorrhiza elephantina	Elephant's root	Medicinal	Shrublet
Englerophytum magalismontanum	Transvaal milkplum	Medicinal	Shrub
Elionurus muticus	Wire Grass	Increaser 3	Grass
Eragrostis curvula	Weepong Love Grass	Increaser 2	Grass



Scientific name	Common name	Ecological status	Form
Erythria lysistemon	Aloe coral tree		Tree
Erythria zeyheri	Ploughbreaker	Medicinal	Shrub
Eucalyptus camaldulensis	Red River Gum	Declared Invader (Category 2)	Tree
Ficus ingens	Red-leaved ficus		Tree
Gerbera piloselloides.	Small yellow gerbera	Medicinal	Herb
Gomphrena celosioides	Batchelor's Button	Weed	Herb
Gomphocarpus fruticosus			Herb
Grewia flavescens	Sandpaper raisin		Shrub
Haplocarpha scaposa	False gerbera	Medicinal	Herb
Harpochloa falx	Caterpillar Grass	Increaser 1	Grass
Helichrysum aureonitens	Golden everlasting	Medicinal	Herb
Hibiscus trionum	Bladder Hibiscus	Medicinal	Herb
Hyparrhenia hirta	Common Thatching Grass	Increaser 1	Grass
Hypochaeris radicata	Hairy wild lettuce	Weed	Herb
Hypoxis rigidula	Silver-leaved star- flower		Herb
Hypoxis hemerocallidea	Star-flower	Declining/Medicinal	Herb
Imperata clyndrica	Cotton Wool Grass	Increaser 1	Grass
Indigofera hilaris	Red indigo bush		Herb
Jacaranda mimosifolia	Jacaranda	Declared Invader (Category 3)	Tree
Kirkia acuminata	White seringa		Tree
Lantana camara	Lantana	Declared Weed (Category 1)	Shrub
Ledebouria ovatifolia		Medicinal	Herb
Ledebouria cooperi	Copper's squil		Herb
Leonotis leonurus	Wild dagga	Medicinal	Herb
Mangifera indica	Mango		Tree
Mariscus congestus		Cultural	Herb
Melia azedarach	Persian Lilac/Syringa	Declared Invader (Category 3)	Tree
Melinis repens	Natal Red Top	Increaser 2	Grass
Morus alba	White mulberry	Declared Invader (Category 3)	Tree
Mundulea sericea	Cork bush		Tree
Olea europaea subsp. africana	Wild olive		Tree
Opuntia ficus-indica	Prickly pear	Declared Weed (Category 1)	Shrub
Oxalis obliquifolia	Oblique-leaved Sorrel		Herb
Paspalum dilatum	Dallis grass	Exotic	Grass
Persicaria lapathifolia	Spotted Knotweed	Weed	Herb
Pinus patula	Patula pine	Declared Invader (Category 2)	Tree
Plantago longissima	Donalla avest elleres (\\\\ \ \ \ \ \ \ \ \ \ \ \ \ \ \ \ \ \	Herb
Plantago major	Broadleaved ribwort	Weed/Medicinal	Herb



Scientific name	Common name	Ecological status	Form
Pennisetum setaceum	Fountain grass	Declared Weed (Category 1)	Grass
Peltophorum africanum	Weeping wattle		Tree
Populus x canescens	Grey poplar	Declared Invader (Category 2)	Tree
Pogonarthria squarrosa	Herringbone Grass	Increaser 2	Grass
Phoenix reclinata	Wild date palm		Tree
Phragmites australis	Common reed		Reed
Protea caffra	Common sugarbush	Medicinal	Tree
Pseudognaphalium luteo-album	Jersey Cudweed	Medicinal	Herb
Pyracantha coccinea	Red firethorn	Invader	Tree
Ricinus communis	Caster-oil plant	Declared Invader (Category 2)	Shrub
Rhynchosia totta	Yellow carpet bean		Herb
Richardia brasiliensis	Tropical Richardia	Weed	Herb
Salix babylonica	Weeping willow	Declared Invader (Category 2)	Tree
Scadoxus puniceus	Blood Lily	Medicinal	Herb
Schoenoplectus corymbosus			Sedge
Sclerocarya birrea subsp caffra	Marula	Protected Tree	Tree
Searsia pyroides	Common wild currant		Tree
Searsia lancea	Karee		Tree
Senecio venosus			Herb
Sesbania punicea	Red sesbania	Declared Weed (Category 1)	Shrub
Stoebe vulgaris	Bankrupt bush		Shrub
Setaria sphacelata var. sphacelata	Common Bristle Grass	Decreaser	Grass
Solanum mauritianum	Bugweed	Declared Weed (Category 1)	Shrub
Solanum panduriforme	Bitter Apple	Medicinal	Shrub
Sporobolus africanus	Ratstail Dropseed	Increaser 3	Grass
Stoebe vulgaris	Bankrupt bush		Shrub
Strychnos spinosa	Spiny Monkey Orange	Medicinal	Tree
Tagetes minuta	Tall Khaki Weed	Weed	Herb
Themeda triandra	Red Grass	Decreaser	Grass
Typha capensis	Bulrush		Aquatic herb
Tristachya leucothrix	Hairy Trident Grass	Increaser 1	Grass
Trema orientalis	Pigeonwood		Tree
Urochloa mossambicensis	Bushveld signal grass	Increaser 2	Grass
Ulmas parviflora	Chinese ela	Declared Invader (Category 3)	Tree
Vangueria infausta	Wild medlar		Shrub
Verbena bonariensis	Tall Verbena	Weed	Herb
Veronica anagallis-aquatica		Weed	Herb
Xysmalobium undulatum	Milkwort	Medicinal	Herb



Scientific name	Common name	Ecological status	Form
Ximenia americana	Blue sourplum	Medicinal	Shrub
Zinnia peruviana	Redstar Zinnia	Weed	Herb
Ziziphus mucronata	Buffalo-thorn		Tree

Two species, *Hypoxis hemerocallidea* and *Boophane distacha*, declared as "Protected" by the Nature Conservation Ordinance 1974 (No. 19 of 1974) were recorded along this route during the surveys. These two plant species are listed in Raimondo *et. al.* (2009) as Declining. A species is regarded as Declining when it does not qualify for categories Critically Endangered, Endangered, Vulnerable or Near Threatened, but there are threatening processes causing a continuing decline in the population (Raimondo *et.al.* 2009). The 'threatening' process associated with African potato is the illegal harvesting. The two species mentioned are used for medicinal purposes. According to Pooley (1998), *Boophane disticha* is used by traditional healers to treat pain and wounds. According to Pooley (1998), the traditional healers use African potato (*Hypoxis hemerocallidea*) in traditional medicine to treat dizziness, headaches, and mental disorders and in western medicine, this species is used to treat cancers, inflammation and HIV. There is concern that this species is being collected illegally and unsustainably, causing a decline in populations.

Species of *Sclerocarya birrea* subsp. *caffra* (Marula) were recorded along the proposed route. This species is protected according to National Forests Act 1998 (Act No 84 of 1998). A permit is required from the Department of Agriculture, Forestry and Fisheries (DAFF) to uproot or relocate these plants.

Central Route Alternative

The koppie/ridge, through which the proposed transmission will traverse, provides a suitable habitats for Red Data listed species. The following plant species (**Table 8**) were recorded in this route alternative.

Table 8. Plant species recorded in Central Route Alternative

Scientific name	Common name	Ecological status	Form
Acacia karoo	Sweet thorn		Tree
Aloe greatheadii var greatheadii		Medicinal	Succulent
Alternanthera pungens	khakiweed	exotic	Herb
Andropogon eucomus	Snowflake grass	Increaser 2	Grass
Asparagus aethiopicus			Shrub
Asparagus Iaricinus	Cluster-leaved Asparagus		Tree
Berkheya setifera	Buffalo-tongue	Medicinal	Herb



		Ecological	
Scientific name	Common name	status	Form
	Berkheya		
Ctenium concinnum	Sickle grass	Increaser 1	Grass
Cynodon dactylon	Couch Grass	Increaser 2	Grass
Dichrostachys cinerea	Sickle bush		Shrub
Dombeya rotundifolia	Coomon wild pear		Tree
Gomphocarpus fruticosus			Herb
Grewia flavescens	Sandpaper raisin		Shrub
Haplocarpha scaposa	False gerbera	Medicinal	Herb
Harpochloa falx	Caterpillar Grass	Increaser 1	Grass
Hyparrhenia hirta	Common Thatching Grass	Increaser 1	Grass
Hypoxis rigidula	Silver-leaved star- flower		Herb
Ledebouria ovatifolia		Medicinal	Herb
Melia azedarach	Persian Lilac/Syringa	Declared Invader (Category 3)	Tree
Peltophorum africanum	Weeping wattle		Tree
Pseudognaphalium luteo-album	Jersey Cudweed	Medicinal	Herb
Richardia brasiliensis	Tropical Richardia	Weed	Herb
Sclerocarya birrea subsp caffra	Marula	Protected Tree	Tree
Searsia lancea	Karee		Tree
Setaria sphacelata var. Sphacelata	Common Bristle Grass	Decreaser	Grass
Sporobolus africanus	Ratstail Dropseed	Increaser 3	Grass
Themeda triandra	Red Grass	Decreaser	Grass
Vangueria infausta	Wild medlar		Shrub
Ziziphus mucronata	Buffalo-thorn		Tree

Species of *Sclerocarya birrea* subsp. *caffra* (Marula) were recorded along the proposed route and this species, as previously mentioned, is protected according to National Forests Act 1998 (Act No 84 of 1998). No Red Data or Orange-Listed plant species were recorded on this route.

Western Route Alternative, Deviations Western, Eastern and Southern

The western route alternative incorporates the existing powerlines, mostly along the R511 to Brits and passes through the Xstrata Eland Platinum Mine. The vegetation on this route is highly disturbed due to previous construction of the transmission lines and is dominated by weeds and alien invasive species such as *Melia azedarach*, *Opuntia ficus-indica*, *Campuloclinium macrocephalum*, and *Solanum mauritianum* (**Figure 12**). Invader and weed species must be controlled to prevent further infestation and it is recommended that all



individuals of the invader species be removed and eradicated (Henderson, 2001). There are methods to eradicate alien invasive species, such as

- Mechanical methods felling, removing or burning invading alien plants;
- Chemical methods using environmentally safe herbicides;
- Biological control using species-specific insects and diseases from the alien plant's country of origin and
- Integrated control combinations of the above three approaches. Often an integrated approach is required in order to prevent enormous impacts
 (http://www.dwaf.gov.za/wfw/default.aspx).



Figure 12. Alien invasive plant species recorded along the proposed routes

The sensitive areas that the proposed route will traverse are the Magaliesberg Natural Area, MPNE, and Magaliesberg & Witwatersberg IBA. The following plant species (**Table 9**) were recorded on this route.

Table 9. Plant species recorded in Western Route Alternative, Deviations Western, Eastern and Southern

Scientific name	Common name	Ecological status	Form
Acacia karoo	Sweet thorn		Tree



Scientific name	Common name	Ecological status	Form
Acacia xanthophloea	Fever tree	Medicinal	Tree
Aloe greatheadii var greatheadii	revertiee	Medicinal	Succulent
Aloe zebrina		Medicinal	Succulent
	khakiweed		Herb
Alternanthera pungens		exotic	
Andropogon eucomus	Snowflake grass	Increaser 2 Declared	Grass
		Invader	
Agave sisalana	sisal	(Category 2)	Shrub
Argemone ochroleuca	White-flowered poppy	Declared Weed (Category 1)	Herb
Asparagus aethiopicus	Trinto nonciou poppy	(category)	Shrub
, toparague astriopisae	Cluster-leaved		000
Asparagus laricinus	Asparagus		Tree
Bauhinia variegata	Orchid Tree		Tree
Berkheya setifera	Buffalo-tongue Berkheya	Medicinal	Herb
Bidens formosa	Cosmos	Weed	Herb
Bidens formosa	Cosinos	Declared Weed	TICID
Campuloclinium macrocephalum	Pom pom weed	(Category 1)	Herb
Celtis africana	White Stinkwood		Tree
Corous ismasses	Ourse of the night	Declared Weed	l lawb
Charicia anaciana	Queen of the night	(Category 1)	Herb
Chorisia speciosa		Mand	Tree
Conyza bonariensis	Cialda arrasa	Weed	Herb
Ctenium concinnum	Sickle grass	Increaser 1	Grass
Cymbopogon excavatus	Broad-leaved Turpentine Grass	Increaser 1	Grass
Cynodon dactylon	Couch Grass	Increaser 2	Grass
Cyperus longus		Medicinal	Sedge
- Syperial rengale		Declared Weed	Joago
Datura stramonium	Common thorn apple	(Category 1	shrub
Dichrostachys cinerea	Sickle bush		Shrub
Dombeya rotundifolia	Common wild pear		Tree
Digitaria eriantha	Common Finger Grass	Decreaser	Grass
Englerophytum magalismontanum	Transvaal milkplum	Medicinal	Shrub
Erythria lysistemon	Aloe coral tree		Tree
		Declared Invader	
Eucalyptus camaldulensis	Red River Gum	(Category 2)	Tree
Ficus ingens	Red-leaved ficus		Tree
Gerbera piloselloides.	Small yellow gerbera	Medicinal	Herb
Gomphrena celosioides	Batchelor's Button	Weed	Herb
Gomphocarpus fruticosus			Herb
Gladiolus ellioti			Herb
Grewia flavescens	Sandpaper raisin		Shrub
Haplocarpha scaposa	False gerbera	Medicinal	Herb
Harpochloa falx	Caterpillar Grass	Increaser 1	Grass
·		•	•



		Ecological	_
Scientific name	Common name	status	Form
Helichrysum aureonitens	Golden everlasting	Medicinal	Herb
Hibiscus trionum	Bladder Hibiscus	Medicinal	Herb
Hyparrhenia hirta	Common Thatching Grass	Increaser 1	Grass
Hypochaeris radicata	Hairy wild lettuce	Weed	Herb
Hypoxis rigidula	Silver-leaved star- flower		Herb
Imperata cylindrica	Cotton Wool Grass	Increaser 1	Grass
Indigofera hilaris	Red indigo bush		Herb
Jacaranda mimosifolia	Jacaranda	Declared Invader (Category 3) Declared Weed	Tree
Lantana camara	Lantana	(Category 1)	Shrub
Lippia javanica			Herb
Leonotis leonurus	Wild dagga	Medicinal	Herb
Mangifera indica	Mango		Tree
		Declared Invader	_
Melia azedarach	Persian Lilac/Syringa	(Category 3)	Tree
Melinis repens	Natal Red Top	Increaser 2 Declared	Grass
Morus alba	White mulberry	Invader (Category 3)	Tree
Mundulea sericea	Cork bush		Tree
Opuntia ficus-indica	Prickly pear	Declared Weed (Category 1)	Shrub
Paspalum dilatum	Dallis grass	Exotic	Grass
Pinus patula	Patula pine	Declared Invader (Category 2)	Tree
Plantago major	Broadleaved ribwort	Weed/Medicinal	Herb
Pennisetum setaceum	Fountain grass	Declared Weed (Category 1)	Grass
Peltophorum africanum	Weeping wattle		Tree
Phragmites australis	Common reed		Reed
Protea caffra	Common sugarbush	Medicinal	Tree
Pseudognaphalium luteo-album	Jersey Cudweed	Medicinal	Herb
Quercus palustris		Declared Invader (Category 3)	Tree
quoi ouo paiuonio		Declared	1100
Ricinus communis	Caster-oil plant	Invader (Category 2)	Shrub
Rhynchosia totta	Yellow carpet bean		Herb
Richardia brasiliensis	Tropical Richardia	Weed	Herb
Scadoxus puniceus	Blood Lily	Medicinal	Herb



Colombidia nama	Common nome	Ecological	Farms
Scientific name	Common name	status	Form
Schoenoplectus corymbosus			Sedge
Sclerocarya birrea subsp caffra	Marula	Protected Tree	Tree
Searsia pyroides	Common wild currant		Tree
Searsia lancea	Karee		Tree
Senecio venosus			Herb
Sesbania punicea	Red sesbania	Declared Weed (Category 1)	Shrub
Stoebe vulgaris	Bankrupt bush		Shrub
Setaria sphacelata var. Sphacelata	Common Bristle Grass	Decreaser	Grass
Solanum mauritianum	Bugweed	Declared Weed (Category 1)	Shrub
Solanum panduriforme	Bitter Apple	Medicinal	Shrub
Sporobolus africanus	Ratstail Dropseed	Increaser 3	Grass
Stoebe vulgaris	Bankrupt bush		Shrub
Strychnos spinosa	Spiny Monkey Orange	Medicinal	Tree
Tagetes minuta	Tall Khaki Weed	Weed	Herb
Themeda triandra	Red Grass	Decreaser	Grass
Typha capensis	Bulrush		Aquatic herb
Tristachya leucothrix	Hairy Trident Grass	Increaser 1	Grass
Urochloa mossambicensis	Bushveld signal grass	Increaser 2	Grass
Vangueria infausta	Wild medlar		Shrub
Verbena bonariensis	Tall Verbena	Weed	Herb
Zinnia peruviana	Redstar Zinnia	Weed	Herb
Ziziphus mucronata	Buffalo-thorn		Tree

Only one protected plant species was recorded on this proposed route, *Sclerocarya birrea* subsp. *Caffra* (Marula). A permit from DAFF will be required during construction, should this route be considered as the preferred option.

12.1.4 Medicinal plants and Red Data Listed plant species

According to National Environmental Management Biodiversity Act 2004 (Act No 10 of 2004), there is a dire need to conserve biodiversity in each province and as such, natural or indigenous resources must be utilised sustainably. Along the proposed transmission line there are a number of plants that are used to provide medicinal products and for which, in some cases, there is merit in protecting or translocating them before the proposed powerline commences. For example, according to Pooley (1998), traditional healers use African potato in traditional medicine to treat dizziness, headaches, and mental disorders and in western medicine, this species is used to treat cancers, inflammation and HIV. While many of these plants are indigenous or exotic weeds that have medicinal value and for which no action is necessary with respect to conservation purposes, others are considered to have high



economic value and are considered in need of protection. GDARD has a plant and rescue programme, which has been developed for the removal of plants of horticultural and medicinal value from any development site. Recovery plans are designed to reverse the decline of a threatened or endangered species and eventually bring the population to a self-sustaining level.

No Red Data plant species were recorded in this study. This could be attributed to the destruction and fragmenting of natural habitats and in some alternative routes, disturbance from human settlements. Only two species of conservation importance (Orange listed species) was recorded on site, *Hypoxis hemerocallidea* (**Figure 13**) and *Boophane disticha*. These Orange listed plant species recorded should be removed on site and planted in the nursery prior construction and re-introduced after construction.



Figure 13. Hypoxis hemerocallidea recorded along the proposed routes

12.1.5 <u>Habitat available for species of conservation importance</u>

Data sourced from SANBI indicates those plants species on the Red Data List that are known to occur on or surrounding the powerline and their probability of occurrence is indicated in **Table 10**. The probability of occurrence is based on the suitable habit where the



species is likely to occur. The proposed powerline route is largely transformed and degraded and some of the species likely to occur may not be found.

Table 10. Red and Orange Listed plant species (amended January 2009) and their targets used in C-Plan 3 (Pfab & Victor, 2002)

Species	Conservation status	Flowering season	Suitable habitat	Probability of Occurrence
Habenaria mossii (G.Will.) J.C.Manning	Endangered	March-April	Open grassland on dolomite or in black sandy soil.	Unlikely
Stenostelma umbelluliferum (Schltr.) S.P.Bester & Nicholas	Near Threatened	September- March	Deep black turf in open woodland mainly in the vicinity of drainage lines.	Unlikely
Bowiea volubilis Harv. Ex Hook.f. subsp. Volubilis	Vulnerable	Sept – April	Shady places, steep rocky slopes and in open woodland, under large boulders in bush or low forest.	Likely
Adromischus umbraticola C.A.Sm. subsp. Umbraticola	Near Threatened	September- January	Rock crevices on rocky ridges, usually south-facing, or in shallow gravel on top of rocks, but often in shade of other vegetation.	Likely
Boophane disticha (L.f.) Herb.	Declining	October- January	Dry grassland and rocky areas.	Very likely
Drimia sanguinea (Schinz) Jessop	Near Threatened	August- December	Open veld and scrubby woodland in a variety of soil types.	Likely
Callilepis leptophylla Harv.	Declining	August- January & May	Grassland or open woodland, often on rocky outcrops or rocky hillslopes.	Likely
Crinum macowanii Baker	Declining	October- January	Grassland, along rivers, in gravelly soil or on sandy flats.	Likely
Hypoxis hemerocallidea Fisch., C.A.Mey. & Avé-Lall.	Declining	September- March	Occurs in a wide range of habitats, from sandy hills on the margins of dune forests to open rocky grassland;	Very likely
Gunnera perpensa L.	nera perpensa L. Declining October-Marc		In cold or cool, continually moist localities, mainly along upland streambanks.	Likely
Ilex mitis (L.) Radlk. Var. mitis	Declining	October- December	Riverbanks, streambeds, evergreen forests.	Likely
Cleome conrathii Burtt	Near	May	On stony slopes,	Likely



Species	Conservation status	Flowering season	Suitable habitat	Probability of Occurrence
Davy	Threatened		usually on sandy soil, open to closed deciduous woodland, quartzites, red sandy soil, all aspects, 1515m.	
Melolobium subspicatum Conrath	Vulnerable	October-May	Grassland.	Unlikely

12.2 Fauna

This faunal survey focused mainly on mammals, and birds of the study area. The survey focused on the current status of threatened animal species occurring, or likely to occur within the study area, describing the available and sensitive habitats. Faunal data was obtained during field surveys of the proposed transmission lines carried out on foot in accessible areas. The data was supplemented by previous surveys conducted in similar habitats, literature investigations, and historic data. Different habitats were explored to identify any sensitive or endangered species. Mammal names are as used by Stuart & Stuart (1998) & Skinner & Chimimba (2005), and bird names by Hockey *et al.* (2005).

12.2.1 Mammals

According to the Magaliesberg Protected Environment: Environmental Management Framework and Plan – Status Quo Report (2007), 90 indigenous mammal species occur in the Magaliesberg. The Sable Antelope (*Hippotragus niger*) is one of the mammal species, which historically naturally occurred within the area, that was re-introduced into the MPNE. According to Hokka (2006), the following large mammal species have been recorded in the MPNE (**Table 11**). The conservation statuses of these species were based on Friedmann & Daly (2004).

Table 11. Red Data Mammal Species recorded in the MPNE (Hokka, 2006).

Species	Common Names	Red Listed Status
Suncus infinitesimus	Least dwarf shrew	Indeterminate
Atelerix frontalis	South African hedgehog	Rare
Proteles cristatus	Aardwolf	Rare
Hyaena brunnea	Brown hyaena	Rare
Panthera pardus	Leopard	Rare
Mellivora capensis	Honey badger	Vulnerable
Ourebia ourebi	Oribi	Vulnerable



Lists of potential mammal species in the proposed transmission line routes were compiled from a desktop survey from Virtual Museum of African Mammals (**Table 12**) (http://vmus.adu.org.za/vm_view_db.php). This list is therefore based on all historical recordings of mammalian species relevant to the area and recorded in grid cells 2527DB and 2527DD. Due to the fact that the grid cells cover greater area than the proposed alternative routes, the list is likely to overestimate the occurrence of mammal species in the area and thus should be viewed as a guideline for further investigation. The probability of occurrence is based on suitable habitat and the associated threats.

Table 12. Large mammals which could be found on the study area, recorded from 2527DB and 2527DD (Virtual Museum of African Mammals).

Family	Scientific Name	Common name	Probability
			of
			Occurrence
Cercopithecidae	Papio ursinus	Chacma Baboon	Likely
Cercopithecidae	Cercopithecus aethiops	Vervet Monkey	Likely
	pygerythrus		
Giraffidae	Giraffa camelopardalis	Giraffe	Unlikely
	camelopardalis		
Bovidae	Tragelaphus strepsiceros	Kudu	Likely
Canidae	Canis mesomelas	Black-backed Jackal	Likely
Viveridae	Genetta maculata	Common Large-spotted	Likely
		Genet	
Felidae	Caracal caracal	Caracal	Likely
Equidae	Equus burchellii	Plains Zebra	Unlikely
Bovidae	Connochaetes taurinus taurinus	Blue Wildebeest	Unlikely
Suidae	Phacochoerus africanus	Warthog	Likely
Bovidae	Aepyceros melampus	Impala	Likely

Mammals recorded on site

Mammal species diversity was low across the alternative sites. Good habitat cover is present, especially along the rivers and mountains, and therefore a wide diversity of small to medium mammalian species is expected to flourish. Riparian vegetation promotes ecological functionality as the river forms an ecological corridor that highly-mobile species would utilize for migratory purposes. Mammals are sensitive to disturbances and habitat destruction and degradation and as such more species would occur on or near the MPNE than near the residential areas. Settlement areas have negated the possibility of encountering any medium to large mammals. The presence of dogs in the study area, especially on the western route, poses a threat to the presence of mammals on sites. **Table 13** indicates 13 mammals observed in the study area. The species marked with an asterix (*) are records based on anecdotal information provided by the land owners of the affected properties and not




necessarily observed by the project team. No sensitive or endangered mammals were visually recorded during the site visits.

Table 13. Mammals recorded on the proposed transmission lines.

Common name	Species	Route alternative				
Impala	Aepyceros melampus	Eastern Route Alternative				
Kudu	Tragelaphus strepsiceros	Eastern Route Alternative, Western Route Alternative				
Black-backed Jackal*	Canis mesomelas	Eastern Route Alternative				
Scrub Hare	Lepus saxatilis	Eastern Route Alternative, Western Route Alternative				
African Mole-rat	Cryptomys hottentotus	Eastern Route Alternative, Western Route Alternative				
Springhare	Pedetes capensis	Eastern Route Alternative, Western Route Alternative				
Bushveld Gerbil	Tatera leucogaster	Eastern Route Alternative, Western Route Alternative				
Yellow Mongoose	Cynictis penicillata	Eastern Route Alternative, Western Route Alternative				
Common Duiker	Sylvicapra grimmia	Eastern Route Alternative, Western Route Alternative				
Honey Badger*	Mellivora capensis	Eastern Route Alternative, Western Route Alternative				
Chacma Baboon	Papio ursinus	Eastern Route Alternative, Western Route Alternative				
Vervet Monkey	Cercopithecus aethiops pygerythrus	Eastern Route Alternative, Western Route Alternative				
Blesbok (Figure 14)	Damaliscus pygargus phillipsi	Western route-West Alternative				





The construction of new proposed transmission lines will have negative impacts on the habitat of these mammals recorded on sites but mitigation measures should be put in place to restore the loss of vegetation. The species that the proposed transmission lines would potentially impact most are the mobile species that remain within open areas and are free to migrate in or out of the region.

12.2.2 Avifauna

Conservation and planning tools were consulted for relevancy for this project, and found that one Important Bird Area (IBA) occurs in the study area, *i.e.* Magaliesberg & Witwatersberg IBA (ZA018) (**Figure 15**). Important Bird Areas (IBAs) form a network of sites, at a biogeographic scale, which are crucial for the long-term viability of naturally occurring bird populations (Barnes, 2000). This large IBA includes the magisterial districts of the former Bophuthatswana, Brits, Rustenburg, Swartruggens, Ventersdorp, Koster and Oberholzer. The Magaliesberg range extends in an arc from just south of Rustenburg in the west to Hartbeespoort Dam near Pretoria in the east. Most of the area falls within the MPNE. Within the IBA, several publicly owned protected areas occur. Protected areas within the IBA



include the Diepsloot Nature Reserve, controlled by the Johannesburg Municipality, which lies 10 km south of Hartbeespoort Dam; Rustenburg Nature Reserve, which is 2 km southwest of the town; Mountain Sanctuary Park and Hartbeespoort Dam Nature Reserve as well as several private reserves and conservancies. According to Wesson (2006), total 46.6% of the bird species recorded for the southern African sub region (including Botswana, Lesotho, Mozambique south of the Zambesi River, Namibia, South Africa, Swaziland and Zimbabwe) have been recorded from the Magaliesberg.



Figure 15. Magaliesberg and Witwatersberg (ZA018) Important Bird Area (IBA)

Human activities have transformed habitats in South Africa to a point where few pristine examples remain (Low & Rebelo, 1996). Continuing pressure on sensitive ridges is largely responsible for the decline of avifaunal species. Observations regarding the number and diversity of birds will provide valuable input to sound management practices for the fast changing environment.

The proposed transmission lines fall within the savanna biome. The savanna biome is rich in large raptors, such as the white-backed vulture, Cape vulture, Martial eagle, Tawny eagle, Lappet-faced vulture, Brown Snake Eagle, Black-chested Snake Eagle, Steppe Buzzard,



African Harrier Hawk, and African Hawk Eagle. A list of Red Data bird species that could possibly occur within the study area is included in **Table 14**. This list was adopted from the South African Bird Atlas Project (SABAP 2) from the Avian Demographic Unit (ADU), University of Cape Town and includes all the bird species recorded in grid cells 2527DB and 2527DD. However, the specific habitat(s) found on site may not suit the particular Red Data species, even though it has been recorded for the quarter degree. For example, the Cape Vulture occurs along the Magaliesberg but will not favour the habitat found within the Pretoria CBD, both of which are both in the same grid. Red Data bird species were selected and categorised according to Barnes (2000). The probability of occurrence was based on the available suitable habitat of that bird species.

Table 14. Red Data species list recorded in grid cells 2527DB and 2527DD

Species code	Common name	Conservation status	Preferred Micro habitat	Probability of Occurrence
50	Pink-backed Pelican Vulnerable		Favours freshwater and saline lakes and lagoons, open water in marshes, mangrove creeks, sheltered coastal waters	Highly unlikely
84	Black Stork	Near Threatened	Associated with rivers, dams and cliffs.	Likely
90	Yellow-billed Stork	Near Threatened	Associated with water – dams, wetlands, rivers, marshes, even small pools.	Unlikely
96	Greater Flamingo	Near Threatened	Large bodies of shallow water, both inland and coastal; saline and brackish waters preferred	Highly unlikely
97	Lesser Flamingo	Near Threatened	Larger brackish or saline inland and coastal waters	Highly unlikely
118	Secretarybird	Near Threatened	Prefer open grassland, densities low in maize growing areas	Highly unlikely
122	Cape Vulture (Griffon)	Vulnerable	Grassland, Savanna, Hills and Ridges	Highly likely
123	White-backed Vulture	Vulnerable	Savanna and bushveld	Likely
138	Ayres Hawk- Eagle	Near Threatened	Forest and plantations	Unlikely
140	Martial Eagle	Vulnerable	Savanna, woodlands, semiarid shrubland	Likely
172	Lanner Falcon	Near Threatened	Open grassland, woodland	Unlikely
208	Blue Crane	Vulnerable	Present in pockets of remaining grassland and wetlands	Highly unlikely



Species code	Common name	Conservation status	Preferred Micro habitat	Probability of Occurrence
346	Yellow-throated Sandgrouse	Near Threatened	Short-grass plains, usually not far from water; also recently burnt ground, cultivated fields, especially on black clay soils	Likely
393	African Grass- Owl	Vulnerable	Found in rank grass adjacent to wetlands	Highly unlikely
430	Half-collared Kingfisher	Near Threatened	Fast-flowing streams with clear water and well-wooded banks	Likely
772	Red-billed Oxpecker	Near Threatened	Savanna and bushveld	Likely

Birds recorded on site

Loss of habitat remains one of the biggest threats to birds and the environment in South Africa and the rest of the world. A number of distinct ecological systems occur in the study area. These include mountainous areas, streams and river courses, indigenous woodland and grassland floral communities. Sensitive ecological and natural systems also occur along the MPNE. **Table 15** lists bird species recorded in the study area. The species marked with an asterix (*) were based on anecdotal information provided by the land owners of potentially affected properties.

Table 15. Bird species recorded in the study area

Species	Common name	Route alternative
		Eastern Route Alternative,
Apus barbatus	African black swift	Western Route Alternative
		Eastern Route Alternative,
Ardea melanocephala	Black-headed heron	Western Route Alternative
		Eastern Route Alternative,
Bostrychia hagedash	Hadeda ibis	Western Route Alternative
		Eastern Route Alternative,
Bubulcus ibis	Cattle Egret	Western Route Alternative
		Eastern Route Alternative,
Cercomela familiaris	Familiar Chat	Western Route Alternative
		Eastern Route Alternative,
Charadrius pallidus	Three-banded plover	Western Route Alternative
		Eastern Route Alternative,
Cisticola juncidis	Zitting Cisticola	Western Route Alternative
		Eastern Route Alternative,
Columba guinea	(Speckled) Rock pigeon	Western Route Alternative
		Eastern Route Alternative,
Corythaixoides concolor	Grey go-away-Bird (Lourie)	Western Route Alternative
		Eastern Route Alternative,
Corvus albus	Pied Crow	Western Route Alternative
		Eastern Route Alternative,
Elanus caeruleus	Black-shouldered Kite	Western Route Alternative



Species	Common name	Route alternative
		Eastern Route Alternative,
Euplectes orix	Southern Red Bishop	Western Route Alternative
		Eastern Route Alternative,
Gyps africanus*	White-backed vulture	Western Route Alternative
		Eastern Route Alternative,
Gyps coprotheres*	Cape vulture	Western Route Alternative
		Eastern Route Alternative,
Hirundo cucullata	Greater Striped Swallow	Western Route Alternative
		Eastern Route Alternative,
Lanius collaris	Common Fiscal	Western Route Alternative
		Eastern Route Alternative,
Lamprotornis nitens	Cape Glossy Starling	Western Route Alternative
		Eastern Route Alternative,
Numida meleagris	Helmeted guineafowl	Western Route Alternative
		Eastern Route Alternative,
Mirafra africana	Rufous-naped Lark	Western Route Alternative
		Eastern Route Alternative,
Phylloscopus trochilus	Willow Warbler	Western Route Alternative
		Eastern Route Alternative,
Ploceus velatus	Southern masked-Weaver	Western Route Alternative
		Eastern Route Alternative,
Polemaetus bellicosus*	Martial eagle	Western Route Alternative
Diamaiata a accesiona a cit		Eastern Route Alternative,
Pternistes swainsonii	Swainson's spurfowl (francolin)	Western Route Alternative
Burney and the tribates	Davida a successió (Dia alcassa d) Davida de	Eastern Route Alternative,
Pycnonotus tricolor	Dark-capped (Blackeyed) Bulbul	Western Route Alternative
Sigelus silens	Fiscal Flycatcher	Eastern Route Alternative
Struthio camelus	Common Ostrich (Figure 16)	Eastern Route Alternative
		Eastern Route Alternative,
Streptopelia senegalensis	Laughing Dove	Western Route Alternative
		Eastern Route Alternative,
Streptopelia capicola	Cape Turtle-Dove	Western Route Alternative
Otropic and the second transition of	Dad and Dans	Eastern Route Alternative,
Streptopelia semitorquata	Red-eyed Dove	Western Route Alternative





Figure 16. Ostrich recorded on eastern route alternative

Interactions of birds with transmission lines

Electrical infrastructures constitute an important edge between nature and man. Negative interactions between wildlife and electrical infrastructures take many forms, but the two most familiar problems in southern Africa are electrocution of birds and collision of birds with transmission lines (Van Rooyen, 2004). Other problems are electrical faults caused by bird excreta when roosting or breeding on electricity infrastructure and disturbance and habitat destruction during construction and maintenance activities. It is however a common rule that large and heavy-bodied terrestrial bird species are more at risk of being affected in a negative way when interacting with transmission lines (Van Rooyen, 2007). These include the following:

Electrocution

Electrocution happens when a bird is perched or attempts to perch on the electrical structure and causes an electrical short circuit by physically bridging the air gap between live components and/or live and earthed components (van Rooyen, 2007).

According to Van Rooyen (2007), transmission lines are known to act as roosting and breeding sites for species such as Bald Ibis, Martial Eagles, Tawny Eagles, African White-backed Vultures, and even occasionally Verreaux's Eagles. Lappet-faced Vultures are known to using transmission lines as roosts, especially in areas where large trees are scarce



while Cape Vultures have also taken to roosting on transmission lines in certain areas in large numbers. Other types of electrocutions happen by means of so-called "birdstreamers", often referred to as bird pollution. This happens when a bird, especially when taking off, excretes and thereby causing a short-circuit or electrical fault through the fluidity excreta (Van Rooyen, 2007). Other species also likely to be affected include those prone towards roosting on pylons such as the Black Stork (*Ciconia nigra*).

Collision

Collisions with earthed wires have probably accounted for most "bird-transmission line" interactions in South Africa. In general, the earthed wires are much thinner in diameter when compared to the live components, and therefore less visible to approaching birds. Many of the species likely to be affected include heavy, large-bodied terrestrial species such as cranes, storks, flamingos, bustards, korhaans and a variety of water birds that are not very agile or manoeuvrable once airborne. These species, especially those with the habit of flying with outstretched necks (e.g. cranes, most species of storks and flamingos) find it difficult to make a sudden change in direction while flying – resulting in the bird flying into the wires. Areas where bird collisions are likely to be high could be ameliorated by marking the lines with bird devices such as "bird diverters" and "bird flappers" to increase the visibility of the lines (Van Rooyen, 2007).

<u>Site disturbances</u>, habitat destruction and displacement of species.

This is important to all species, but in terms of conservation priorities is most pertinent to RDL species identified within the area. Initial destruction and then the maintenance of vegetation clearing within servitudes have a greater impact within savanna areas than in grassland-dominated areas. Grasslands are allowed to re-establish within the servitudes following completion of the construction phases, whereas savanna areas are not allowed to re-establish.

There are positive interactions between overhead powerlines and avifauna as well (van Rooyen, 2004):

- Pylons can provide a safe nesting and perching sites away from predators. Some Lesser kestrel colonies have been shown to use overhead lines almost exclusively as perching sites;
- 2. Pylons can also provide nesting sites within areas devoid of tall trees. This has enabled certain species to expand their range.

Description of avifaunal habitat units



Many avifaunal species are adaptable as they are habitat generalists and can therefore accommodate a certain degree of habitat degradation and transformation (Harrison *et al.*, 1997). Other species are extremely habitat specific and have to rely on certain habitat units for breeding, hunting or foraging and roosting. Habitat-specific species are sensitive to environmental change, with destruction of habitat being the leading cause of species decline worldwide (Barnes, 2000). Untransformed habitats on site, especially along the eastern route, offer suitable habitat for any larger terrestrial birds as well as certain smaller raptor species. Potential nesting sites for raptors were searched for during fieldwork but none found. Within the vegetation types found in the study area and immediate surrounding areas, three major bird habitat systems were identified.

Patches of remaining grasslands

The majority of the natural grasslands in the area have been transformed into human settlements but patches of natural grasslands do remain on site (Figure 17). The Secretarybird (Sagittarius serpentarius) is amongst the Red Data Listed species recorded from the region that readily utilize the open grasslands and since this habitat has been transformed, there is little possibility that this species still continue living in the study area. Many habitat generalist species utilize this habitat type predominantly for foraging and hunting purposes. The disturbances of the topsoil layers also very often allow for greater foraging for insectivorous species. The farmland habitat type, however, is not a habitat type that is relied upon by any avifaunal species for survival, but opportunistic species that migrate between agricultural fields could be adversely affected by collisions with overhead lines that they intercept (van Rooyen, 2004).





Figure 17. Patches of remaining natural grasslands

Woodland areas

The new proposed transmission lines will traverse through woodland habitat, which varies between broadleaved woodland, *Acacia*-dominated woodland, and open woodland with small scattered *Acacia* trees. The bird species within this habitat generally include a great variety of arboreal passerines, such as drongos, warblers, flycatchers, shrikes, sunbirds, waxbills and weavers, as well as arboreal non-passerines such as doves, cuckoos and woodpeckers. Many of these species make use of the thorny nature of these trees to build their nests (**Figure 18**). Acacia trees typically attract many insects and in turn attract a good diversity of typical bird species found in *Acacia* savanna. The Black-shouldered kite (**Figure 19**), was recorded in the eastern route alternative. Even though bird species such as Owls and Red-listed Cape vultures (*Gyps coprotheres*) (Vulnerable) were not observed during field visits, these species have been previously sighted on Portion 25 of the Farm Welgedund 491 JQ and also on the Farm Rietfontein 485 JQ. The Cape vulture is known to forage over open grassland and woodland and is dependent on tall cliffs for breeding. Suitable habitat is available in the MPNE.





Figure 18. Acacia trees provide habitats for bird species



Figure 19. Black-shouldered kite was observed in the eastern alternative route

Rivers and associated riparian zones



The study area includes one of the significant sensitive faunal habitats – riparian vegetation, which could be suitable habitat for bird species that utilize this habitat type. Riparian habitats (**Figure 20**) are of particular importance for birds in the study area especially where the area is largely transformed. Areas with reeds, sedges or grassy tangles are suitable for Common Waxbills (*Estrilda astrilda*), Bishops and various warblers (Marais & Peacock, 2008). Water bodies also represent sensitive areas because they provide habitat for a wide variety of terrestrial and aquatic species, particularly avifauna. Very little birdlife was observed along the two rivers during the site visit, but species such as kingfishers, cormorants and herons are expected to frequent the river, with Half-collared Kingfishers also likely to be present from time to time. The reed beds will provide important potential breeding sites for many of the bishops and weavers that were observed.



Figure 20. Moganwe River provides habitats for water-dependent bird species

13. ECOLOGICAL SENSITIVITY ANALYSIS OF THE STUDY AREA

The objective of the ecological sensitivity analysis is to specify the location and extent of all sensitive areas on the proposed alternative routes that must be protected from transforming land uses. Magaliesberg Pretoria Mountain Bushveld, Marikana Bushveld and Witwatersberg Pretoria Mountain Bushveld are listed as the terrestrial threatened ecosystems occurring on site.



The following criteria were used to identify sensitive areas within the study area:

- Protected Areas and Important Bird Areas (Figure 21);
- Threatened Terrestrial Ecosystems (Figure 22);
- Any koppies and ridges (Figure 23 and Figure 24);
- Rivers and wetlands (Figure 25) and
- Species of conservation importance (Figure 26).

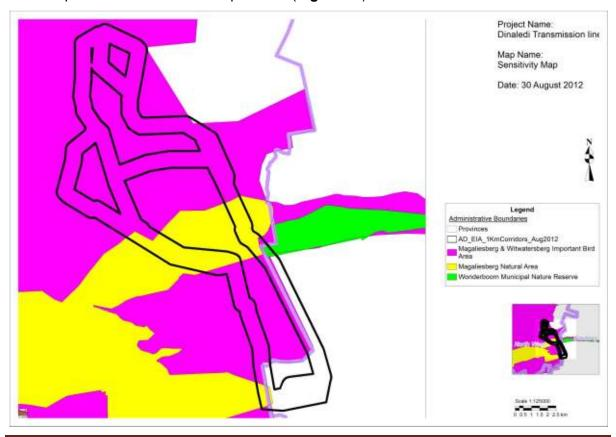


Figure 21. Proposed transmission line routes in relation to Protected Areas and IBA



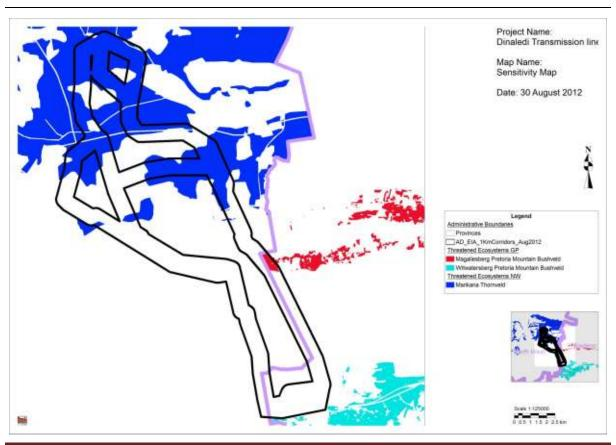


Figure 22. Proposed transmission line routes in relation to threatened terrestrial ecosystems



Figure 23. Proposed transmission line routes in relation to ridges in Gauteng province





Figure 24. Proposed transmission line routes in relation to ridges in Gauteng province

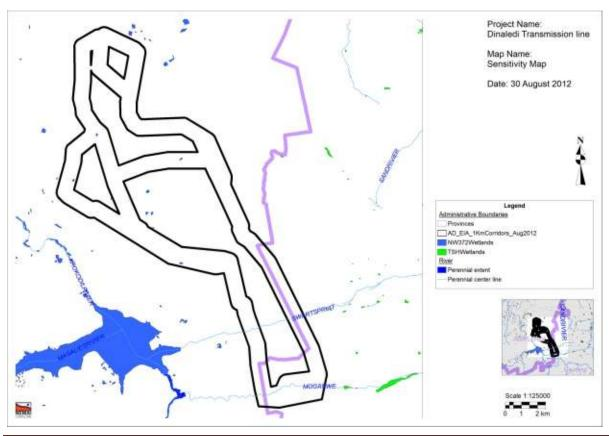


Figure 25. Proposed transmission line routes in relation to rivers and wetlands



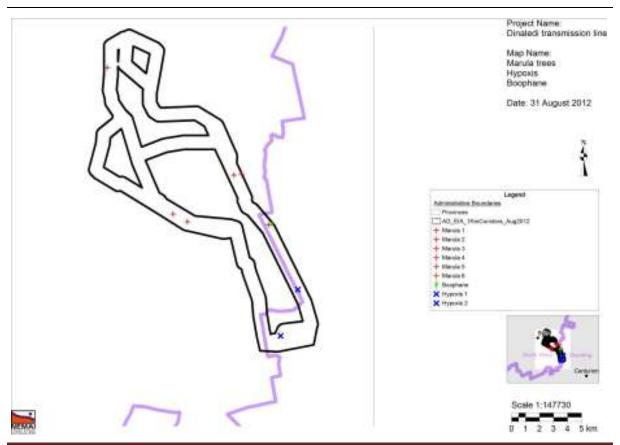


Figure 26. Proposed transmission line routes in relation to species of conservation importance

All three alternatives would traverse through the sensitive areas such as ridges. According to the Gauteng ridge policy, the transmission lines fall within Class 2 and the policy requirements states that Low impact development activities, such as tourism facilities, which comprise of an ecological footprint of 5% or less of the property, may be permitted. (The ecological footprint includes all areas directly impacted on by a development activity, including all paved surfaces, landscaping, and property access and service provision).

14. ENVIRONMENTAL IMPACT ASSESSMENT

14.1 Methodology

Potential environmental impacts are analyzed with regard to their nature, extent, magnitude, duration, probability and significance. The following definitions and scoring system apply:

Nature (/Status)

The project could have a positive, negative or neutral impact on the environment.

Extent

- Local extend to the site and its immediate surroundings.
- Regional impact on the region but within the province.
- National impact on an interprovincial scale.
- International impact outside of South Africa.

<u>Magnitu</u>de

Degree to which impact may cause irreplaceable loss of resources.



- Low natural and social functions and processes are not affected or minimally affected.
- Medium affected environment is notably altered; natural and social functions and processes continue albeit in a modified way.
- High natural or social functions or processes could be substantially affected or altered to the extent that they could temporarily or permanently cease.

Duration

- Short term 0-5 years.
- Medium term 5-11 years.
- Long term impact ceases after the operational life cycle of the activity either because of natural processes or by human intervention.
- Permanent mitigation either by natural process or by human intervention will not occur in such a way or in such a time span that the impact can be considered transient.

Probability

- Almost certain the event is expected to occur in most circumstances.
- Likely the event will probably occur in most circumstances.
- Moderate the event should occur at some time.
- Unlikely the event could occur at some time.
- Rare/Remote the event may occur only in exceptional circumstances.

Significance

Provides an overall impression of an impact's importance, and the degree to which it can be mitigated. The range for significance ratings is as follows-

- 0 Impact will not affect the environment. No mitigation necessary.
- 1 No impact after mitigation.
- 2 Residual impact after mitigation.
- 3 Impact cannot be mitigated.



Table 16. Recommended mitigation measures with significance rating before and after mitigation for the transmission lines.

Table Tell Recomment	FLORA						
			PI	RE - CONS	TRUCTION PH	HASE	
	Eastern Route Alternative and Eastern Route Alternative Deviation						
Impact	Nature		Description		Mitigation		
Direct	Positive		Search and Rescue		A qualified and / or appropriately experienced Botanist or an experienced person who knows specific vegetation types well should mark any species of conservation importance (<i>Hypoxis hemerocallidea, Sclerocarya birrea</i> and <i>Boophane disticha</i>) and other medicinal plants when the route is pegged. Workers must be educated to recognize markers on plants. Sensitive environmental features must be identified, mapped and demarcated as no-go zones, where possible.		
Without Mitigation	Extent	Magr	nitude	Duration		Probability	Significance
	Local	Medi	um	ım Medium-term		Almost certain	1
With Mitigation	Extent	Magr	nitude	Duration		Probability	Significance
	Local	Low	`	Short-terr	m	Likely	1

FLORA PRE – CONSTRUCTION PHASE All Alternatives							
Impact							
Direct	Positive		Site preparation		Mitigation During site preparation topsoil must be removed and stored separately fro organic material and spoil material for use in the rehabilitation phase. It shows be protected from wind and rain, as well as contamination from diesel, concresor wastewater. Records of all environmental incidents must be maintained and a copy of these records must be made available to authorities on request throughout the project execution.		
Without Mitigation	Extent	Magr	nitude	Duration		Probability	Significance
	Local	Medi	um	Medium-term		Almost certain	2
With Mitigation	Extent	Magr	nitude	Duration		Probability	Significance
	Local	Low	_	Short-terr	n	Likely	1



FLORA PRE – CONSTRUCTION PHASE All Alternatives										
Impact	pact Nature Description Mitigation									
Direct	Positive		Establishment Camps	of Site	A suitable position for the construction camp to be selected, in consultation the Environmental Control Officer (ECO). The positioning of the site camps not be near any sensitive areas such as ridges, and rather be positioned in a that are already disturbed, such as near human settlements wherever possib					
Without Mitigation	Extent	Magr	nitude	Duration		Probability	Significance			
	Local	Medi	um	ım Long-term		Almost certain	2			
With Mitigation	Extent	Magr	nitude	Duration		Probability	Significance			
	Local	Low		Short-teri	n	Likely	1			

	FLORA PRE – CONSTRUCTION PHASE										
				All A	Alternatives						
Impact	Nature		Description		Mitigation						
Direct	Positive		Environmental Creation	Awareness							
Without Mitigation	Extent	Magn	itude	Duration		Probability	Significance				
	Local	Medi	um	Long-tern	n	Almost certain	2				
With Mitigation	Extent	Magn	nitude Duration			Probability	Significance				
	Local	Low	<u>-</u>	Short-terr							



FAUNA PRE – CONSTRUCTION PHASE All Alternatives										
Impact	ct Nature Description Mitigation									
Direct	Positive			ue	person who ke Data fauna or avoidance is the Training of co	perienced Zoologist or an experienced egion well will identify any possible Red ermits to relocate fauna will be obtained if cognize threatened animal species will med unnecessarily.				
Without Mitigation	Extent	Magn	itude	Duration		Probability	Significance			
	Local	Mediu	um Medium-t		erm	Almost certain	2			
With Mitigation	Extent	Magn	itude	Duration		Probability	Significance			
	Local	Low		Short-terr	n	Likely	1			

FAUNA PRE – CONSTRUCTION PHASE All Alternatives										
Impact	Nature		Description		Mitigation					
Direct	Positive	Positive Site preparation			During site preparation special care must be taken during the clearing of the works area to minimize damage or disturbance of roosting and nesting sites. Barricading measures to be utilised should not restrict the movement of the fauna in the area.					
Without Mitigation	Extent	Magr	nitude	Duration		Probability	Significance			
	Local	Medi	um Medium-t		erm	Almost certain	2			
With Mitigation	Extent	Magr	nitude Durat			Probability	Significance			
	Local	Low		Short-terr	n	Likely	1			



	FLORA CONSTRUCTION PHASE All Alternatives										
Impact	Nature	Description		Mitigation							
Direct	Positive	Removal and mof topsoil	nanagement	reduce the eninstallation of correctly for Dumping or significant should remain Determine the Remove topsof Prevent mixin Topsoil to be activities and Protect stored Wind and was topsoil.	osion potential. Topsoil will f transmission lines. All s rehabilitation. Minimize to storage of topsoil must not n within the servitude footprie average depth of the topsoil from areas to be affected g of topsoil with subsoil. See adequately protected material. It topsoil from compaction.	oil prior to excavations					
Without Mitigation	Extent	Magnitude	Duration		Probability	Significance					
	Local	Medium	Medium-t	term	Almost certain	2					
With Mitigation	Extent	Magnitude	Duration		Probability	Significance					
	Local	Low	Short-teri	m	Likely	2					



FLORA CONSTRUCTION PHASE All Alternatives										
Impact	Nature		Description		Mitigation					
Direct	Positive		Habitat lost durin for the access roa		Careful planning of access roads in order to prevent excessive removal of trees and prevent soil erosion. No collection of firewood may be allowed. Topsoil will only be removed off areas proposed for access roads. All soils should be stored and managed correctly for rehabilitation. Rehabilitate all temporarily access roads by replacing topsoil and scarring compacted earth to allow seedlings to take root. When possible make use of existing roads rather than creating new access routes.					
Without Mitigation	Extent	Magn	itude	Duration		Probability	Significance			
	Local	Mediu	ım	Medium-t		Almost certain	2			
With Mitigation	Extent	Magn	nitude Duration			Probability	Significance			
	Local	Low		Short-terr	m	Likely 2				

	FLORA											
CONSTRUCTION PHASE												
All Alternatives												
Impact	Nature		Description		Mitigation							
Direct	Positive		Habitat fragmentation		constructi Careful plar trees and p	Remove vegetation only on areas ear-marked for powerlines construction. Careful planning of access roads in order to prevent excessive removal of trees and prevent soil erosion. Rehabilitate all temporary access roads.					powerlines e removal of	
Without Mitigation	Extent	Magr	nitude	Duration		Probabili	ty		Sig	nificance		
	Local	Medi	ım Medium-te		erm	Almost c	Almost certain		2	2		
With Mitigation	Extent	Magr	nitude	Duration		Probabili	ty		Significance			
	Local	Low		Short-terr	n	Likely	, ,					



FLORA CONSTRUCTION PHASE All Alternatives												
Impact	Nature	Description		Mitigation								
Direct	Positive	disturbance	due to the	After construc		monitoring and control of alien weeds slashing (annuals) or chemical control						
Without Mitigation	Extent	Magnitude	Duration		Probability	Significance						
	Local	Medium	Medium-	term	Almost certain	2						
With Mitigation	Extent	Magnitude	Duration		Probability	Significance						
	Local	Low	Short-teri	m	Likely	1						

	FLORA CONSTRUCTION PHASE All Alternatives											
Impact	Nature Description Mitigation											
Direct	Positive		disturbance construction site	nd soil around is due to onstruction	Level and landscape disturbed topsoil areas to facilitate plant succession. Erosion control measures, such as stone packing, brush packing and reseeding,							
Without Mitigation	Extent	Magnit	tude	Duration		Probability	Significance					
	Local	Mediu	m	Medium-t	erm	Almost certain	2					
With Mitigation	Extent	Magnit	tude	Duration		Probability	Significance					
	Local	Low		Short-terr	n	Likely	1					



	FLORA CONSTRUCTION PHASE All Alternatives												
Impact	Nature		Description	Mitigation									
Direct	Positive		Soil cont vegetation los vegetation disturb to fuel and chemic	oance due	Employ on-site personnel responsible for preventing and controlling potential soil pollution through fuel and oil leaks and spills. Make sure construction vehicles are maintained and serviced to prevent oil and fuel leaks. Emergency on-site maintenance should be done over appropriate drip trays and all oil or fuel must be disposed of according to waste regulations. Containers containing potential contaminating substances must be kept on driptrays or tarpaulins in case of spills. Drip-trays must be placed under vehicles and equipment when not in use.								
Without Mitigation	Extent	Magr	nitude	Duration		Probability	Significance						
	Local	Medi	um	Medium-t	erm	Almost certain	2						
With Mitigation	Extent	Magr	nitude	Duration		Probability	Significance						
	Local	Low		Short-tern	n	Likely	1						

	FLORA CONSTRUCTION PHASE											
All Alternatives												
Impact Nature Description Mitigation												
Direct	Positive		sthetic value and	Ensure that development designs compliment the natural surroundings in order								
		sense of pla	ace of ridges	to preserve a sense of place.								
Without Mitigation	Extent	Magnitude	Duration		Probability	Significance						
	Local	Medium	Medium-t	erm	Almost certain	2						
With Mitigation	Extent	Magnitude	Duration		Probability	Significance						
	Local	Low	Short-terr	m	Likely	2						



	FLORA CONSTRUCTION PHASE All Alternatives											
Impact	Nature		Description		Mitigation							
Direct	Positive	Positive Vegetation and habitat disturbance due to pollution and littering during construction phase.				on Promote housekeeping with daily clean-ups on site.						
Without Mitigation	Extent	Magr	nitude	Duration		Probability	Significance					
	Local	Medi	um	Medium-t	erm	Almost certain	2					
With Mitigation	Extent	Magr	nitude	Duration		Probability	Significance					
	Local	Low		Short-terr	n	Likely	1					

	FLORA CONSTRUCTION PHASE All Alternatives											
Impact	Nature		Description		Mitigation							
Direct	Positive		Vegetation distu and around co camps.									
Without Mitigation	Extent	Magr	nitude	Duration		Probability	Significance					
	Local	Medi	um Medium-t		erm	Almost certain	2					
With Mitigation	Extent	Magr	itude Duration			Probability	Significance					
	Local	Low		Short-terr	n	Likely	1					



FLORA CONSTRUCTION PHASE All Alternatives											
Impact	Nature		Description		Mitigation						
Direct	Positive	to increased dust during construction phase.									
Without Mitigation	Extent	Magnitu	ude	Duration		Probability	Significance				
	Local	Mediun	n	Medium-t	erm	Almost certain	2				
With Mitigation	Extent	Magnitu	ude	Duration		Probability	Significance				
	Local	Low		Short-terr	n	Likely	1				

	FLORA CONSTRUCTION PHASE All Alternatives											
Impact Nature Description Mitigation												
Direct	outside of the proposed			proposed	osed or rehabilitated at the expense of the contractor.							
Without Mitigation	Extent	Magr	nitude	Duration		Probability	Significance					
	Local	Medi	um	Medium-t	erm	Almost certain	2					
With Mitigation	Extent	ent Magnitude Duration				Probability	Significance					
	Local	Low	_	Short-terr	n	Likely	1					



	FLORA CONSTRUCTION PHASE												
		Е	astern Route Alter	e Alternative Deviation									
Impact	Nature		Description		Mitigation								
Direct	Positive		Destruction of s conservation in and their natural h	mportance	prohibited unl Relocation of Boophane dis issue of releven The contract knowledge to species corre Leave as mu ecological con the natural ar	ess unavoidable and essen plants of conservation imposticha) should be impleme ant permits. or for vegetation clearing be able to identify differently. ch of the natural vegetation ridors for the movement of	site, including flowers or bulbs is strictly tial for the purposes of construction. Ortance (such as <i>Sclerocarya birrea</i> and inted by a qualified specialist, following in must demonstrate competence and ent species, declared weeds and alien in intact as possible in order to maintain species and make an effort to increase res such as ridges and rivers. Minimise sensitive areas.						
Without Mitigation	Extent	Magr	nitude	Duration		Probability	Significance						
	Local	Medi	um	Medium-t	erm	Almost certain	2						
With Mitigation	Extent	Magr	itude Duratio			Probability	Significance						
	Local	Low		Short-terr	n	Likely	2						

	FLORA CONSTRUCTION PHASE All Alternatives											
Impact Nature Description Mitigation												
Direct	Positive		Excavate foundat	ions	Prevent disturbance to existing structures and services. Where necessary, safely barricade all excavations. Inspect open excavations daily. Divert runoff away from excavations. Restore all disturbed land to original gradient and/or slope.							
Without Mitigation	Extent	Magr	nitude	Duration		Probability	Significance					
	Local	Medi	um	Medium-t	erm	Almost certain	2					
With Mitigation	Extent	Magr	nitude	Duration		Probability	Significance					
	Local	Low		Short-terr	n	Likely	1					



	FLORA CONSTRUCTION PHASE All Alternatives											
Impact	Nature		Description		Mitigation							
Direct	Positive		Management of w	/aste	Clean and tide Maintain reco on a waste re Valid disposa for inspection Provision of a waste. Hazardous wa of safe-disposa	gister. I certificates for all waste d . adequate containers that a						
Without Mitigation	Extent	Magn	itude	Duration		Probability	Significance					
	Local	Mediu	um Medium-1		erm	Almost certain	2					
With Mitigation	Extent	Magn	nitude Duration			Probability	Significance					
	Local	Low	_	Short-terr	n	Likely	1					

	FAUNA CONSTRUCTION PHASE											
All Alternatives												
Impact Nature Description Mitigation												
Direct	Positive	Positive Habitat destruc				Avoid indiscri	Avoid indiscriminate damage of natural habitats. Removal of vegetation					
			fragmentat	tion		be limited to designated areas only						
Without Mitigation	Extent	Magn	itude		Duration		Probability	Significance				
	Local	Medi	ım		Medium-t	erm	Almost certain	2				
With Mitigation	Extent	Magn	itude		Duration		Probability	Significance				
	Local	Low			Short-teri	n	Likely	1				



FAUNA CONSTRUCTION PHASE All Alternatives									
Impact	Nature	Nature Description Mitigation							
Direct	Positive	Disturbance to a	nimals	Animals residing within the designated area shall not be unnecessarily disturbed. Before construction starts, construction workers must be educated with regards to littering and poaching. Species of conservation importance such as Cape vultures (listed as vulnerable) are known to occur on the study area (Farm Welgegund 491 JQ) and extra care should be taken not to disturb the roosting and nesting sites of these bird species this species is known to nest on cliffs and feeds on grasslands. The Contractor and his/her employees shall not bring any domestic animals onto site. Photographs of sensitive animals must be displayed in the construction camp to heighten awareness of the creatures. Toolbox talks should be provided to contractors regarding disturbance to animals. Particular emphasis should be placed on talks regarding snakes.					
Without Mitigation	Extent	Magnitude	Duration		Probability	Significance			
	Local	Medium	Medium-	term	Almost certain	2			
With Mitigation	Extent	Magnitude	Duration		Probability	Significance			
	Local	Low	Short-ter	m	Likely	1			



FAUNA CONSTRUCTION PHASE All Alternatives									
Impact	1 33 1			Mitigation					
Direct	Positive		Removal of veget	ation	Leave as much of the natural vegetation intact as possible in order to maintain ecological corridors for the movement of species. Make an effort to increase the natural areas around sensitive features such as ridges and rivers. In areas where there are nesting sites for birds, vegetation should not be disturbed, particularly near rivers. These areas should be clearly marked as nogo areas. All soils should be stored and managed correctly for rehabilitation to maintain natural habitats for animals. Construction activities should be limited to daylight hours, in order to minimize impacts on nocturnal fauna				
Without Mitigation	Extent	Magr	nitude	Duration		Probability	Significance		
	Local	Medi	um	Long-term		Almost certain	2		
With Mitigation	Extent	Magr	nitude	Duration		Probability	Significance		
	Local	Low		Short-term		Likely	2		
				CONSTR	FAUNA UCTION PHAS Alternatives	SE			
Impact	Nature		Description		Mitigation				
Direct	Positive		Transportation of r		roads and 101 on site and to	Construction trucks should travel at a maximum speed of 40Km/h on acce roads and 10Km/h on site in order to avoid unnecessary killings of animals four on site and to minimise dust generation. Loose material such as sand and gravenust be covered with tarpaulins during transport.			
Without Mitigation	Extent	Magr	nitude	Duration		Probability	Significance		
	Local	Medi	um	Medium-t	erm	Almost certain	2		
With Mitigation	Extent	Magr	nitude	Duration		Probability	Significance		
	Local	Low		Short-terr	n	Likely	1		



FAUNA CONSTRUCTION PHASE All Alternatives									
Impact	Nature		Description		Mitigation				
Direct	Positive		Bird streamers electrical faults.	causing	used and fitt	Perch management through the use of perch deterrents (bird guards) cused and fitted at least 1m directly above and on both sides of the conductor. Open perch areas should be allowed to remain after construction			
Without Mitigation	Extent	Magr	nitude	Duration		Probability	Significance		
	Local	Medi	um	Medium-term		Almost certain	2		
With Mitigation	Extent	Magr	nitude	Duration		Probability	Significance		
	Local	Low		Short-term		Likely	1		

FAUNA CONSTRUCTION PHASE All Alternatives									
Impact	Nature		Description		Mitigation				
Direct	Positive Allow for spassage the specifically of		passage throu		faunal specie activity could should be ap	Construction areas must be fenced using palisades for the migration of small faunal species out of the construction zone. This excludes areas where animal activity could be hazardous, such as around excavations, where such areas should be appropriately blocked off. Site camps should be placed in areas that do not impact on animal movement corridors.			
Without Mitigation	Extent	Magr	nitude	Duration		Probability	Significance		
	Local	Medi	um	Medium-term		Almost certain	2		
With Mitigation	Extent	Magr	nitude	Duration		Probability	Significance		
	Local	Low		Short-term		Likely	1		



FAUNA CONSTRUCTION PHASE All Alternatives										
Impact	Nature		Description		Mitigation					
Direct	Positive	Positive To hal spe		maintain sensitive	order to proto buffer-zone a	Important sensitive habitats such as rivers and ridges need to be preserved in order to protect species that utilize these areas as their preferred habitats. A buffer-zone around sensitive areas must be demarcated with hazard tape or orange mesh netting to prevent accidental disturbance.				
Without Mitigation	Extent	Magr	nitude	Duration		Probability	Significance			
	Local	Medi	um	Medium-t	term	Almost certain	2			
With Mitigation	Extent	Magr	nitude	Duration		Probability	Significance			
	Local	Low		Short-term		Likely	2			

FLORA OPERATIONAL PHASE All Alternatives									
Impact	Nature		Description		Mitigation				
Direct	Positive			ission line biodiversity roachment vegetation sturbance, aintenance uld disturb	Encroachment of alien vegetation should be monitored regularly and controlled; the area must be kept clear of all invader plants as per the Conservation of Agricultural Resources Act, 1983 (Act No 43 of 1983). Rehabilitation measures must be employed until such a time as indigenous species are established. If herbicides are used then correct licenses and permits must be acquired prior to				
Without Mitigation	Extent	Magr	nitude Duration			Probability	Significance		
	Local	Medi	um Medium		erm	Almost certain	2		
With Mitigation	Extent	Magr	nitude	Duration		Probability	Significance		
	Local	Low	·	Short-terr	m	Likely	2		



FAUNA OPERATIONAL PHASE All Alternatives										
Impact	Nature Description Mitigation									
Direct	Positive		Maintenance of p	owerlines	Use the existing road and look out for animals on the road. Speed limits must be					
					maintained with the use of signs and speed bumps.					
Without Mitigation	Extent	Magr	nitude	Duration		Probability	Significance			
	Local	Medi	um	Medium-term		Almost certain	2			
With Mitigation	Extent	Magr	nitude	Duration		Probability	Significance			
	Local	Low	_	Short-term		Likely	1			

FAUNA OPERATIONAL PHASE All Alternatives										
Impact										
Direct	Positive		Collisions of overhead lines	birds with	People responsible for maintaining the area should monitor for collisions and report any incidents. Fitting bird flappers on the lines within migratory pathways and the major migratory routes pertaining to the project area to coincide with sensitive areas such as river valleys and prominent ridge systems. Species such as Cape vultures should be monitored for collinions.					
Without Mitigation	Extent	Magr	nitude	Duration		Probability	Significance			
	Local	Medi	um Medium-to		term	Almost certain	2			
With Mitigation	Extent	Magr	nitude	Duration		Probability	Significance			
	Local	Low		Short-ter	m	Likely	2			



15. CONCLUSION

The proposed transmission line will be approximately 40km in length and will be constructed in the Madibeng Local Municipality (North West) and the City of Tshwane Local Municipality (Gauteng). During field surveys, it was observed that the majority of the survey area (with the exception of Magaliesberg Protected Natural Environment (MPNE)) had been transformed through agriculture, formal settlements and other forms of infrastructure development, such as powerlines, roads and Telkom lines. The three alternative routes incorporate habitat units that would support a variety of both floral and faunal species biodiversity, particularly in the MPNE and riparian habitats.

Powerlines are linear in nature and that means that they pass through a variety of habitat types, topographies and climatic zones. This means that a variety of vegetation types, and therefore habitat integrity, will be affected by the proposed development. Magaliesberg Pretoria Mountain Bushveld, Marikana Bushveld and Witwatersberg Pretoria Mountain Bushveld are listed as terrestrial threatened ecosystems occurring on site. Witwatersberg Pretoria Mountain Bushveld and Magaliesberg Pretoria Mountain Bushveld are listed as Critically Endangered (CR) Threatened Terrestrial Ecosystems and as such any further negative impacts on this ecosystem should be avoided.

The proposed transmission lines will traverse through the Magaliesberg mountain range, which is a very unique mountain range of great ecological, geological and cultural importance and value. In order to preserve this uniqueness of the mountain, there must impacts that could cause the habitat destruction and fragmentation must be minimised and mitigated as much as possible.

Two Red Data plant species, *Hypoxis hemerocallidea* (Star-flower or African potato) and *Boophane disticha* (Sore-eye flower) were observed in abundance on the study site. These species are listed as Declining and will have to be relocated to another area of the same habitat during construction. The exotic plant species *Melia azedarach* (Syringa trees), *Lantana camara* (Common lantana) and *Solanum mauritianum* (Bugweed) were common at the site. Invader and weed species must be controlled to prevent further infestation and it is recommended that all individuals of the invader species be removed and eradicated.



According to National Forests Act 1998 (Act No 84 of 1998), a permit is required from DAFF as No person may (a) cut, disturb, damage, destroy or remove any protected tree; or (b) collect, remove, transport, export, purchase, sell, donate or in any other manner acquire or dispose of any protected tree, except under a license granted by the Minister." Only one protected tree was recorded, i.e. Sclerocarya birrea subsp caffra. This must be incorporated in preconstruction planning to avoid damage to the tree.

Mammals are sensitive to disturbances and habitat destruction and degradation and as such many more species would occur on or near the MPNE than near the residential areas. Thirteen mammals were recorded in the study area from a combination of observations during site-visits and anecdotal evidence provided by local landowners. No sensitive or endangered mammals were visually recorded during the site visits. During the construction of the pipeline it is anticipated that there would be a loss of ecologically sensitive and important habitat units; ecosystem function and faunal habitat. These effects should be temporary as any mammals residing on site would move probably to another area nearby and could move back after the pipeline construction has been completed and rehabilitated.

In terms of avifauna, the study area falls within the Magaliesberg and Witwatersberg Important Bird Area (IBA(ZA018)). IBAs form a network of sites, at a biogeographic scale, which are critical for the long-term viability of naturally occurring bird populations. MPNE provides a suitable habitat for Red data bird species that are known to occur in the area. Cape Vultures and eagles are known to occur on the MPNE. It is however recommended that for areas where the transmission line will run in close proximity to sensitive habitats, the disturbance factors must be limited as much as possible to avoid displacement of sensitive species. Route alternatives would be preferred that are located in close proximity to the existing main transmission system infrastructure as studies have shown that migratory birds become familiar with the powerline patterns within an area and therefore learn to avoid them (van Rooyen, 2009).

The Eastern route is regarded as the route alternative that would pose the greatest threat to the overall biodiversity of the area during construction of the proposed transmission line as it traverses through the sensitive areas such as MPNE, and the number of Orange Listed plant species recorded on this route were higher than the other route alternatives. The preferred route in terms of flora and fauna sensitivity would be the Western Route-Western deviation, as most parts of the route are along the main road and existing powerline and are



considered less sensitive than the alternative routes in terms of biodiversity. The use of existing degraded habitat is preferable and habitat units known to be highly productive in supporting breeding, foraging and roosting sites, such as wetlands and ridges should be avoided.

16. REFERENCES

ACER (2001). The management of wildlife interactions with overhead powerlines. ESKOM African Centre for Energy and Environment. Southern African Power Pool Environmental Sub-Committee Training Manual, 2003. ESKOM Resources & Strategy, Johannesburg.

Anon (2008). Guideline regarding the Determination of Bioregions and the Preparation and Publication of Bioregional Plans. Department of Environmental Affairs and Tourism.

BARNES, K.N. (ED.) (1998). **The Important Bird Areas of southern Africa**. BirdLife South Africa: Johannesburg.

BARNES, K.N. (ed.) (2000). **The Eskom Red Data Book of Birds of South Africa, Lesotho & Swaziland**. Birdlife South Africa, Johannesburg.

BROMILOW, C. (1995). *Problem Plants of South Africa*. Briza Publications, Pretoria.

BROMILOW, C. (2010). **Problem plants of South Africa**. Briza, Pretoria.

BURNETT, M.R., AUGUST, P.V., BROWN, J.H. & KILLINGBECK, K.T. (1998). **The influence of geomorphological heterogeneity on biodiversity**. I. A patch-scale perspective. Conservation Biology, 12, 363-370.

FRIEDMAN, Y. & DALY, B. (eds.). (2004). **Red Data Book of the mammals of South Africa: A conservation assessment**. CBSG Southern Africa, Conservation Breeding Specialist Group (SSC/IUCN), Endangered Wildlife Trust. South Africa.

Gauteng C-Plan Version 2. (2006). Gauteng Department of Agriculture, Conservation and Environment.



Gauteng Conservation Plan Version 3.3 (C-Plan 3.3). **Gauteng Department of Agriculture and Rural Development. Directorate Nature Conservation**. Technological Services.

GREATER PRETORIA METROPOLITAN COUNCIL. (2001). **Pretoria State of the Environment**Report. Available from: http://www.ceroi.net/reports/pretoria/issues/biology/indicat.htm

HARRISON, J.A., ALLAN, D.G., UNDERHILL, L.G., HERREMANS, M., TREE, A.J., PARKER, V. & BROWN, C.J. (EDS). (1997). **The atlas of southern African birds**. Vols 1&2. BirdLife South Africa, Johannesburg.

HENDERSON, L. 2001. Alien weeds and invasive plants. ARC, Pretoria.

HOKKA, V. 2006. (ed). Nature Surveys for Spatial Planning Using Integrated Environment Management (IEM) Guidelines. North West Environmental Management Series 9. Mafikeng, South Africa: North West Provincial Government. 82 p.

HOCKEY, P.A.R., DEAN, W.R.J. & RYAN, P.G. (2006). **Roberts – Birds of Southern Africa**. VIIth ed. John Voelcker Bird Book Fund. Cape Town.

LOWREY, T.K. & WRIGHT, S. (1987). The Flora of the Witwatersrand. Volume I: The Monocotyledonae. Witwatersrand University Press, Johannesburg.

LOW, A.B & REBELO, A.G. (1996). **Vegetation of South Africa, Lesotho and Swaziland**. Department. Of Environmental Affairs and Tourism, Pretoria.

MAGALIESBERG PROTECTED ENVIRONMENT: ENVIRONMENTAL MANAGEMENT FRAMEWORK AND PLAN – Status Quo Report (2007).

MARAIS, E. & PEACOCK, F. (2008). **The chamberlain guide to birding Gauteng**. Miranda Publishing. Cape Town.

MUCINA, L. & RUTHERFORD, M.C. (eds). (2006). **The vegetation of South Africa, Lesotho and Swaziland**. Strelitzia 19. South African Biodiversity Institute, Pretoria.



PFAB, M. (2001). **Draft Development guidelines for ridges**. Gauteng Department of Agriculture and Rural Development., Directorate of Nature Conservation. South Africa.

PFAB, M.F. & VICTOR. J.E. (2002). **Threatened plants of Gauteng, South Africa**. South African Journal of Botany 68: 370-375.

POOLEY, E.S. (1998). A Field Guide to Wildflowers Kwazulu-Natal and the eastern region. Natal Flora Publishers Trust: Durban, South Africa.

POOLEY, E.S. (2005). A Field Guide to Wildflowers Kwazulu-Natal and the eastern region. Natal Flora Publishers Trust: Durban, South Africa.

PRIMACK, R.B. (1995). A Primer of Biology. Sinauer Associates Conservation, U.S.A. 277 pages.

RAIMONDO D., VON STADEN, L. FODEN, W., VICTOR, J.E., HELME, N.A., TURNER, R.C., KAMUNDI, D.A., & MANYAMA, P.A. (eds) 2009. **Red List of South African plants 2009**. *Strelitzia* **25.** South African national Biodiversity Institute, Pretoria.

RUTHERFORD, M.C. & WESTFALL, R.H. (1994). Biomes of southern Africa: an objective characterisation. Mem. Bot. Surv. S. Afr. No. 63.

SAMWAYS, M. & Hatton, M. (2000). Palmnut Post, Vol 3, No 2, 9-11

SINCLAIR, I., HOCKEY, P. & TARBOTON, W. (2005). **Sasol Birds of Southern Africa**. Struik Publishers, Cape Town.

SEF (STRATEGIC ENVIRONMENTAL FOCUS (PTY) LTD.), 2003: **North West Province Biodiversity Site Inventory and Database Development**. SEF, Pretoria.

SKINNER, J.D. & CHIMIMBA, C. T. (2005). **The Mammals of the Southern African Subregion**. Cambridge University Press, Cambridge.

SOUTH AFRICAN NATIONAL BIODIVERSITY INSTITUTE (2011). Threatened Ecosystems. Pretoria.



STUART, C. & STUART, T. (1988). **Field Guide to the Mammals of Southern Africa**. Struik Publishers, Cape Town.

VAN WYK, A. & VAN WYK, P. 1997. Field guide to trees of southern Africa. Struik publishers. Cape Town.

VAN WYK, B., VAN OUDTSHOORN, B. AND GERICKE, N. (1997) **Medicinal plants of South Africa.** Briza Publications, Pretoria.

VAN ROOYEN, C. (2004). Chapter 11: The management of wildlife interactions with overhead lines. *In:* Bittern, A. C., Bisnath, S., Marshall, E., Reynders, J. P., Pillay, T. and Cretchley, D. (Editors) (2004). The fundamental and practice of overhead line maintenance: 132 kV and above. Eskom Power Series, Vol 2, Crown Publications CC, Johannesburg.

VAN ROOYEN, C. (2007). **Bird Impact Assessment Study. Delta 400kV Substation**. Endangered Wildlife Trust. Parkview. South Africa.

VAN ROOYEN. C. (2009). Bird impact assessment study: Single 132kV line from Tarlton Substation to Magalies Substation and a double 132kV line from Magalies Substation to Springfarms Substation. Contract report for Eskom Distribution Division, Central Region. Chris van Rooyen Consulting, Randburg.

VAN OUDSHOORN, F. (1999). **Guide to grasses of southern Africa**. Briza Publications, Pretoria.

WESSON, J. 2006. Birds of the Magaliesberg: a checklist. Brits: Brits Rotary Club.

http://www.dwaf.gov.za/wfw/default.aspx

http://vmus.adu.org.za/vm_view_db.php

http://posa.sanbi.org/searchspp.php

